Babergh District Council Five-Year Housing Land Supply Position Statement 2020

Babergh District Council 5th October, 2020



LICHFIELDS

Lichfields is the pre-eminent planning and development consultancy in the UK

We've been helping create great places for over 50 years.

lichfields.uk

© 2020 Nathaniel Lichfield & Partners Ltd, trading as Lichfields. All Rights Reserved. Registered in England, no. 2778116. 14 Regent's Wharf, All Saints Street, London N1 9RL Formatted for double sided printing.

Plans based upon Ordnance Survey mapping with the permission of Her Majesty's Stationery Office. © Crown Copyright reserved. Licence number AL50684A 62141/01/MS/HBE

18812059v1

Executive Summary

Purpose of this report

This Five-Year Housing Land Supply ('5YHLS') position statement has been prepared by Lichfields on behalf of Babergh District Council ('the Council'). The purpose of this report is to set out the up-to-date 5YHLS position for the Council covering the five-year period from the 1st April 2020 to the 31st March 2025 using the latest available evidence. The report has been prepared in accordance with relevant policy and guidance to demonstrating a 5YHLS.

Consultation on this report

The Council undertook a consultation of this 5YHLS position statement alongside the corresponding report for Mid Suffolk District Council. The consultation started on the 14th August 2020 and lasted until midday on the 14th September 2020. The purpose of this consultation was to gather additional evidence on sites and seek the views of the community, Councillors, and developers in respect of the position. The responses to that consultation have been fully considered and responded to as part of this final report.

The five-year requirement

For Babergh district, the 5YHLS requirement is 2,184 units between the 1st April 2020 to the 31st March 2025. This is based on the districts Local Housing Need figure (as calculated using the Standard Method) plus a buffer of 5% as determined by the Housing Delivery Test (HDT).

The Council's deliverable supply

In light of relevant policy and guidance, the Council has undertaken a thorough deliverability review of its supply. This has included gathering 'clear evidence' to demonstrate the deliverability of its 'Category B' sites. The Council has also undertaken a review of local lead-in times and build rates to inform its trajectory and has taken account of market signals following engagement with developers – particularly in response to the effects of the COVID-19 pandemic on housing delivery.

From this exercise, the Council considers it can demonstrate a 'deliverable' supply of 2,943 units across the five-year period. This includes a windfall allowance of 50 dpa in years four and five

The Council's five-year housing land supply position

The Council therefore considers it can demonstrate a 6.74-year supply.

Babergh District Council's 5YHLS Position between 1st April 2020 to 31st March 2025

Five-Year Requirement	2,184
Total Supply	2,943
Years Supply	6.74 years
Surplus/Deficit	+758

Source: Babergh District Council / Lichfields Analysis

Compliance Sheet

Policy / Guidance	2	Compliance
	g Policy Framework (2019)	
Paragraph 73	Requires LPAs to prepare and update annually a supply of specific deliverable sites sufficient to provide a minimum of five years' worth of housing.	The Council's previous assessment was published in September 2019. This report, its appendices, and supporting material details the Council's annual assessment of its supply of specific deliverable sites.
Paragraph 73 & Footnote 37	The calculation of how much land is required should be either based on the housing requirement set out in adopted strategic policies, or against their Local Housing Need where the strategic policies are more than five years old. In the case of the later, Footnote 37 requires use of Standard Method set out in national guidance to calculate Local Housing Need unless where strategic policies have been reviewed and found not to require updating.	See Paragraphs 2.2 to 2.6. In the case of Babergh District Council, in accordance with Paragraph 73 and Footnote 37 of the NPPF (2019) the Council should use the Standard Method to calculate Local Housing Need.
Paragraph 73 & Footnote 39	Requires that the supply of sites should, in addition, include a buffer or either 5%, 10% or 20%. In accordance with Footnote 39 a 20% buffer is only appropriate where the Housing Delivery Test indicates delivery was below 85% of the housing requirement. A 10% buffer is only applicable where the Council wishes to demonstrate its position in an annual position statement or recently adopted plan.	See Paragraphs 2.9 to 2.12. In the case of Babergh District Council, in accordance with Paragraph 73 and Footnote 39, a 5% buffer is appropriate as determined by the Housing Delivery Test.
Annex 2 – 'Deliverable'	Annex 2 sets out the definition of a 'deliverable' site.	See Section 3.0 of this report. The Council has fully considered the meaning of 'deliverable' taking account of relevant guidance and appeal precedents.
Planning Practice	e Guidance	
ID:2a-004	How is a minimum annual local housing need figure calculated using the standard method?	As explained at Appendix 1 to this document, the Council has calculated its Local Housing Need figure using the Standard Method detailed at 2a-004.
ID: 68-007	What constitutes a 'deliverable' housing site in the context of plan-making and decision-taking?	See Section 3.0 of this report. The Council has fully considered the type of evidence that can form 'clear evidence' detailed in 68-007 in preparing its proforma for 'Category B' sites.

Contents

1.0	Introduction	1
	Purpose	1
	What is a five-year housing land supply and how is it assessed?	1
	Why is the Council's five-year housing land supply position important?	1
	Has the Council been able to demonstrate a 5YHLS previously?	2
	Does COVID-19 have an impact on the Council's 5YHLS?	2
	Consultation of this document	2
	Structure	2
2.0	The Council's Five-Year Housing Requirement	3
	What is the 'basic' five-year requirement?	3
	Is there a backlog of supply?	3
	What is the appropriate buffer?	4
	The Council's five-year housing requirement	4
3.0	Housing Supply: The Council's Approach to Demonstration Deliverability	ng 6
	Policy and guidance	6
	The Council's approach to demonstrating the deliverability of its housing supply	9
	Conclusions	15
4.0	The Council's Five-Year Housing Supply: Specific Sites	16
	Proforma and consultation feedback	16
	Category A Sites	16
	Category B Sites	18
	The Council's supply from specific sites	18
5.0	The Council's Five-Year Housing Supply: Windfall Allowa	nce 19
	Policy and guidance	19
	Assessment of historic rates of windfall development	19
	Windfalls: methodology and calculation	19
	Conclusion	22
6.0	The Council's Five-Year Housing Land Supply Position	23
	Summary	23

The Council's deliverable supply	23
The Council's concluded 5YHLS position	24
Scenario testing	24

Introduction

Purpose

- 1.1 This Five-Year Housing Land Supply ('5YHLS') position statement has been prepared on behalf of Babergh District Council ('the Council').
- 1.2 The purpose of the report is to set out an up-to-date 5YHLS position for the Council covering the five-year period from the 1st April 2020 to the 31st March 2025. The report has been prepared in accordance with relevant policy and guidance on demonstrating a 5YHLS. All data presented is the most up-to-date available at the time of publication. It should be noted that this 5YHLS position statement, while only setting out the supply position for Babergh district, has been prepared jointly with Mid-Suffolk District Council.

What is a five-year housing land supply and how is it assessed?

- 1.3 A 5YHLS is a forward-looking measure of whether a Local Planning Authority ('LPA') has sufficient sites to meet its housing requirement in the next five-years. All LPAs in England are required by the National Planning Policy Framework ('NPPF') (2019) (Paragraph 73) to assess their 5YHLS position on an annual basis taking account of relevant national policy in the NPPF (2019), planning policy guidance ('PPG'), and this can be interpreted in the context of planning precedent (for example planning appeal decisions and legal judgments).
- 1.4 There are two parts to the calculation of a 5YHLS:
 - 1 Housing Need: What is the relevant housing requirement for the five-year period?; and
 - 2 **Housing Supply:** What is the Council's supply of housing from 'deliverable' sites in the five-year period?
- 1.5 The number of homes expected to be delivered (part 2) is then compared against the number of homes required (part 1) to arrive at a land supply figure: expressed in a number of years'-worth of supply.

Why is the Council's five-year housing land supply position important?

Whether or not an LPA can demonstrate a 5YHLS informs how both planning applications and planning appeals for housing are determined. Where a Council is unable to demonstrate a 5YHLS then Paragraph 11(d) of the NPPF (2019) is engaged. This means that local policies most important for determining the application are considered 'out-of-date' and the NPPF (2019) requires that planning decisions for housing should be granted unless:

- The application is in a protected area as defined in the NPPF (2019): for example, land within the Green Belt, in the AONB, or within a National Park; or
- Any adverse impacts would significantly and demonstrably outweigh the benefits of the proposed scheme. Such impacts could include the impact to a protected landscape or ecological feature.
- 1.7 Paragraph 11(d) of the NPPF is often known as the 'tilted balance'. The purpose of this national policy is to bring forward additional land for housing that in normal circumstances (i.e. where policies are considered up-to-date) might otherwise not have been granted.

Has the Council been able to demonstrate a 5YHLS previously?

1.8

Yes. The Council's previous 5YHLS position – published in September 2019 – covered the fiveyear period from the 1st April 2019 to the 31st March 2024. This concluded that the Council could demonstrate a 5.67-year supply. This position was tested at the 'Long Melford' recovered appeal where the Secretary of State agreed with the Council's assessment¹.

Does COVID-19 have an impact on the Council's 5YHLS?

1.9 The COVID-19 global pandemic has inevitably had an impact on developers' ability to build homes. This is as a result of both the immediate lockdown – where many developers stopped building works on site for a number of weeks – as well as social distancing measures imposed following lockdown: lengthening the time it takes developers to build homes. There is a further issue of general economic uncertainty and the current recession. This report therefore considers these impacts on the delivery of local sites.

Consultation of this document

The Council undertook a consultation of this 5YHLS position statement alongside the corresponding report for Mid Suffolk District Council. The consultation started on the 14th August 2020 and lasted until midday on the 14th September 2020. The purpose of this consultation was to gather additional evidence on sites and seek the views of the community, Councillors, and developers in respect of the position. The responses to that consultation have been fully considered and responded to in relevant sections of this final report.

Structure

1.11

1.10

The report is structured as follows with relevant policy discussed in each section of the report:

- Section 2.0 sets out the calculation of the Council's five-year housing requirement;
- **Section 3.0** provides an overview of what a 'deliverable' site is and how the Council has gone about assessing the deliverability of its sites;
- Section 4.0 summarises the Council's housing supply of specific deliverable sites;
- Section 5.0 details the Council's assessment of its 'windfall' allowance; and
- Section 6.0 finally sets out the Council's concluded 5YHLS position.

¹ Land off Station Road, Long Melford (appeal ref. 3214377), (DL Paras 17 to 22).

2.0

2.1

2.2

The Council's Five-Year Housing Requirement

This section of the report details the calculation of the Council's 5YHLS requirement against relevant national policy and guidance. There are three parts to this calculation, as detailed in national policy, which are set out below:

- 1 What is the 'basic' five-year requirement?
- 2 Is there a backlog of supply?
- 3 What is the appropriate buffer?

What is the 'basic' five-year requirement?

On the appropriate housing requirement for calculating 5YHLS, Paragraph 73 of the NPPF (2019) states the following:

"Local planning authorities should identify and update annually a supply of specific deliverable sites sufficient to provide a minimum of five years' worth of housing **against their housing requirement set out in adopted strategic policies (36), or against their local housing need where the strategic policies are more than five years old.**" (Lichfields emphasis)

- 2.3 The Babergh Core Strategy which contains the Council's strategic policies was adopted in 2014 and is therefore more than five years old. While the Council is currently preparing a joint Local Plan with Mid-Suffolk District Council, this is yet to undergo examination and be formally adopted. Furthermore, no review of the Core Strategy has been undertaken since 2014 that has found the housing requirement not to need updating. Therefore, in accordance with Paragraph 73 and Footnote 37 of the NPPF (2019) the Council must assess whether it has a 5YHLS against its 'Local Housing Need'.
- ^{2.4} To determine the Council's Local Housing Need figure, Footnote 37 of the NPPF (2019) states that this should be calculated using the 'Standard Method' set out in the PPG
- 2.5 The Standard Method is a national formula that takes account of both projected housing growth and historic housing under-supply (through an adjustment to the household projections based on housing affordability) within a given area. The formula is detailed as part of the PPG (ID: 2a-004) and the calculation for Babergh district is detailed at Appendix 2.
- 2.6 This shows that the Standard Method figure for Babergh district with a 2020 base date is 416 dwellings per annum ('dpa'). The basic five-year requirement is therefore this figure multiplied by five years; which equals 2,080 units.

Is there a backlog of supply?

- 2.7 In calculating a 5YHLS requirement there must be an assessment determining whether there has been a shortfall of housing delivery against adopted planned requirements from previous years. This should be calculated from the base-date of the adopted plan and added to the basicfive-year requirement.
- 2.8 However, the PPG (ID: 68-031) confirms that in circumstances where the Standard Method is used to calculate the 'basic' five-year requirement (which is the case for Babergh) 'Step 2' of the calculation already factors in past under-delivery by resetting the calculation. Consequently, no

backlog of supply should be added to the 'basic' five-year requirement in the case of Babergh district.

What is the appropriate buffer?

Paragraph 73 of the NPPF (2019) requires an additional buffer should be added to the five-year requirement. It presents three potential buffers as detailed below:

"The supply of specific deliverable sites should in addition include a buffer (moved forward from later in the plan period) of:

- 5% to ensure choice and competition in the market for land; or
- 10% where the local planning authority wishes to demonstrate a five year supply of deliverable sites through an annual position statement or recently adopted plan(38), to account for any fluctuations in the market during that year; or
- 20% where there has been significant under delivery of housing over the previous three years, to improve the prospect of achieving a planned supply(39)".
- 2.10 Firstly, this 5YHLS statement is not an 'Annual Position Statement' ('APS') and therefore a 10% buffer is not appropriate for Babergh district². The appropriate buffer for the district is as a consequence either a default 5% or a 20% buffer.
- 2.11 A 20% buffer is only appropriate where there 'has been a significant under delivery of housing over the previous three years'. As per Footnote 39 of the NPPF (2019), this is determined by the district's Housing Delivery Test ('HDT') measurement. Where an LPA records an HDT measurement below 85%, Footnote 39 requires the addition of a 20% buffer. Should the measurement be above 85%, a 5% buffer is appropriate.
- ^{2.12} The latest HDT (2019) was published in February 2020, Babergh district recorded a measurement of 123% as detailed in Table 2.1. Therefore, a 5% buffer is appropriate for Babergh.

	2016/17	2017/18	2018/19	Total		
Number of Homes Required	292	300	334	926		
Number of Homes Delivered	226	331	579	1,136		
2019 Measurement	123%					
2019 Consequence	None					

Table 2.1 Babergh District Council HDT 2019 Measurement

Source: MHCLG (published February 2020)

The Council's five-year housing requirement

2.13

Bringing the above together the Council's 5YHLS requirement is **2,184 units** in the five-year period from 1st April 2020 to the 31st March 2025 as detailed in Table 2.2 below.

² An APS is a report examined by the Planning Inspectorate that can 'confirm' (i.e. fix) an LPAs 5YHLS for a year. However, given policy restrictions, Babergh district is at present unable to submit an APS for examination.

Table 2.2 Assessment of Babergh District Council 5YHLS Requirement

Babergh District Council 5YHLS Requirement					
Annual Requirement 416 dpa					
Shortfall	n/a				
Buffer	5%				
Total five-year requirement	2,184 units				

Source: Lichfields Analysis

2.14 Therefore, for the Council to be able to demonstrate a 5YHLS it must have a deliverable supply equal to or greater than 2,184 units in the five-year period. The next sections present an assessment of the Council's deliverable supply including a summary of what constitutes a 'deliverable' site.

2.15 The Government are currently consulting on changes to the standard method formula. The Council note this but given this is currently at consultation stage only, it is not appropriate to assess the Council's supply against the current output of the proposed methodology until such a time as a new calculation is introduced. 3.0

Housing Supply: The Council's Approach to Demonstrating Deliverability

3.1

To demonstrate a 5YHLS, the Council must identify specific '*deliverable*' sites sufficient to provide a minimum of five years' worth of housing: in this case 2,184 units between the 1st April 2020 and the 31st March 2025. This section of the 5YHLS report considers what a '*deliverable*' site is in accordance with policy and guidance. It also details how the Council has gone about demonstrating the deliverability of sites in the district.

Policy and guidance

The definition of 'deliverable'

3.2 A 'deliverable' site is defined in the NPPF (2019) glossary (Annex 2) as:

"To be considered deliverable, sites for housing should be available now, offer a suitable location for development now, and be achievable with a realistic prospect that housing will be delivered on the site within five years. In particular:

a) **sites which do not involve major development and have planning permission, and all sites with detailed planning permission, should be considered deliverable** until permission expires, unless there is clear evidence that homes will not be delivered within five years (for example because they are no longer viable, there is no longer a demand for the type of units or sites have long term phasing plans).

b) where a site has **outline planning permission for major development, has been allocated in a development plan**, has a grant of permission in principle, or is identified on a brownfield register, **it should only be considered deliverable where there is clear evidence that housing completions will begin on site within five years**." (Lichfields emphasis)

Unpacking the above definition, to be considered 'deliverable' all sites must be both 'available now' and 'offer a suitable location for development now':

- Being 'available now' means that the site does not have any ownership barriers that will impede development. An example of where a site would not be available now would be where the site is in multiple ownerships in such a way that it would restrict it coming forward now (see PPG ID: 3-019 for more detail).
- Being 'suitable now' refers to whether a site should accommodate housing development. For example, a site may not be considered suitable for housing development if the land is designated as part of Site of Special Scientific Interest or in areas at risk of flooding or coastal change. Where a site has a planning permission or an allocation it is generally considered 'suitable' for housing.
- 3.4 In addition, sites must be 'achievable'; which means there is a 'realistic prospect' the 'central test' of deliverability³ that it will be delivered at a point in time envisaged: in this case, within the five-year period. As explained in PPG (ID: 3-020) this is *"essentially a judgement about the economic viability of the site, and the capacity of the development to complete and ... sell the development over a certain period"*.

³ As per the 'North Worcestershire Golf Club' planning appeal (ref. 3192918) (IR 14.39 to 14.41)

In the context of 5YHLS the assessment of whether a site is 'achievable' depends on the size and planning status of the development in question. The definition of deliverable provides for two categories of sites:

Category A sites:

These are sites that involve non-major development or involve major development that has a detailed planning permission. These types of sites are inherently more certain of delivering within the five-year period given their planning status and/or size (non-major housing development is defined as a development less than 10 units or development on a site less than 0.5ha in size⁴).

Therefore, the PPG (ID: 68-007) confirms that these types of sites are considered deliverable 'in principle'. It is only in circumstances where the permission expires or there is 'clear evidence' that homes from these sites will <u>not</u> be delivered in the five-years should these sites no longer be considered deliverable.

Category B sites:

Category B sites are those that involve major development without a detailed planning permission: for example, a site with an allocation for housing development or an extant outline planning permission. These are sites that are inherently less certain of delivery within the five-year period given a detailed permission must still be applied for and approved before homes can be delivered. Consequently, in accordance with the NPPF (2019), the Council must prepare site specific 'clear evidence' for these sites to be considered deliverable.

The Secretary of State recently confirmed his interpretation that the definition of 'deliverable' should not be taken as being a 'closed list'⁵. He stated that *"examples given in categories (a) and (b) are not exhaustive of all the categories of site which are capable of meeting that definition"* (Para B of the Consent Order). Therefore, sites not specifically listed in the definition of deliverable can be found to be 'deliverable' where that site can be shown to be available now, offer a suitable location for development now, and be achievable with a realistic prospect that housing will be delivered on the site within five years'.

What is 'clear evidence' in respect of Category B sites?

There is no complete definition of 'clear evidence'; however, the PPG (ID: 68-007) provides a non-exhaustive list of what type of material can constitutes clear evidence in support of Category B sites. It states:

"Such evidence, to demonstrate deliverability, may include:

- current planning status for example, on larger scale sites with outline or hybrid
 permission how much progress has been made towards approving reserved matters, or
 whether these link to a planning performance agreement that sets out the timescale for
 approval of reserved matters applications and discharge of conditions;
- firm progress being made towards the submission of an application for example, a written agreement between the local planning authority and the site developer(s) which confirms the developers' delivery intentions and anticipated start and build-out rates;
- firm progress with site assessment work; or

3.7

⁴ As defined in The Town and Country Planning (Development Management Procedure) (England) Order 2015

⁵ See Consent Order for East Northamptonshire Council v Secretary of State for Communities and Local Government (C0/917/2020) - https://cached.offlinehbpl.hbpl.co.uk/NewsAttachments/RLP/C0009192020.pdf

3.9

- clear relevant information about site viability, ownership constraints or infrastructure provision, such as successful participation in bids for large-scale infrastructure funding or other similar projects."
- 3.8 Given there is no exhaustive definition of 'clear evidence', it is ultimately a matter of planning judgement. Consequently, there has been debate at a number of planning appeals regarding what does and what does not constitute clear evidence. The Council is well aware of this issue following the 'Woolpit' decision (ref. 3194926), issued in September 2018, in neighbouring Mid-Suffolk district. Here, the Inspector determined that the Council's evidence was lacking against the relevant policy and guidance at that time. This resulted in Mid-Suffolk being unable to demonstrate a 5YHLS at that time.

Since the Woolpit decision, the relevant PPG guidance has been updated and there have been further appeal decisions that have considered the issue of 'clear evidence', some of these presenting alternative perspectives on particular issues. From a review of appeal precedent, the Council considers the below to be the key points of reference for preparing 'clear evidence':

1 Deliverability is determined on the content and value of the evidence: not simply the fact that evidence itself has been provided.

As confirmed by the 'Popes Lane' decision⁶, it is the evidential value of the evidence gathered that demonstrates that a development's prospects of delivery are realistic: forming 'clear evidence'. The value of any site-specific evidence is itself dependant on the site's context and the specific circumstances of that site⁷.

2 While there is no minimum criterion for clear evidence⁸, the type and form of 'clear evidence' for Category B sites will vary depending on circumstances of the site (e.g. its size or how quickly it is expected to deliver).

By way of example, the type and form of evidence that could be considered robust to demonstrate a 'realistic prospect' for a hypothetical Category (B) site that has outline permission for 50 units and has a reserved matters application pending consideration with an assumed output in line with average lead-in times/build rates for the district will be markedly different to that required for either a large-scale strategic site for 1,500 units that has an allocation but no extant outline permission, or a site that is assumed to be building out sooner and/or more quickly than has typically been the case for comparable sites in the district or elsewhere.

3 The Council should undertake a critical analysis of whatever evidence is gathered from developers.

In the 'Rectory Farm' decision⁹ the Inspector noted that the Council did not simply accept the proforma returns from develops on face-value. Where the Council thought the rates overly ambitious, the rates were altered. This demonstration of critical judgement appeared to give additional weight to the Council's findings. Another Inspector in the earlier 'Land to the south of Williamsfield Road' decision¹⁰ echoed these comments.

⁶ Appeal ref. 3216104 (IR 23)

⁷ Confirmed in both the 'Popes Lane' (ref. 3216104 (IR 23) and 'Rectory Farm' (ref. 3234204) (IR 32) decisions

⁸ Land to the South of Williamsfield Road (ref. 3207411) (IR 27)

⁹ Appeal ref. 3234204 (IR 32)

¹⁰ Appeal ref. 3207411 (IR 27)

The Council's approach to demonstrating the deliverability of its housing supply

- 3.10 In light of policy and guidance, the below explains the Council's methodology to demonstrating the deliverability of its supply.
- 3.11 All sites included in this calculation have been identified as being deliverable and will make a contribution to the Council's supply in the relevant five-year period. While the evidence post-dates the base date (which is an inevitable product of how annual monitoring is carried out) the Secretary of State recently confirmed that this is accepted given it supported sites identified as deliverable as of the base date¹¹.
- 3.12 In reviewing the sites, the Council has first removed sites that have a net zero contribution to housing supply and then split up the trajectory between the two Categories of supply: A and B. Following the recent SoS confirmation that the definition of 'deliverable' should not be interpreted as a 'closed list' the Council takes this as meaning that any site not specifically listed in Category A (which are presumed to be deliverable) falls in to Category B (requiring 'clear evidence' to be deliverable)¹².

Category A

3.13

In respect of **Category A** sites, the Council has:

- 1 Split out development (both major and non-major) that has commenced and notcommenced;
- 2 Split out non-major development under each of these categories from step 1. Unless the Council has received site specific evidence that non-major development sites are no longer viable, or the permission has expired, the Council has presumed these non-major; development sites to be deliverable in accordance with the definition of deliverable (Annex 2, NPPF, 2019) and the PPG (ID: 68-007). It is also anticipated that these sites will deliver within years one to three of the trajectory;
- 3 Small sites with older permissions (i.e. expected to have expired pre-2020) that have not commenced have been stripped out. It has been assumed these sites will no longer come forward despite there being an extant permission that could be still built out. This approach is considered more accurate than applying a blanket lapse rate. This step removes 139 units;
- 4 For major development sites that have commenced the Council presumes these are deliverable and have applied local median build rates (unless there is any robust site-specific delivery evidence);
- 5 For major development that has yet to commence, the Council again presumes these are deliverable absent evidence to the contrary. Local lead-in times and median build rates have then been applied to these sites (unless there is any robust site-specific delivery evidence);
- 6 For some of the larger Category A sites expected to deliver beyond the five-year period, the Council has issued a 'Category A proforma' to relevant developers/landowners/agents requesting that they confirm the expected delivery from these sites in the five-year period. The proforma also requests details on what, if any, impact the COVID-19 pandemic has had

¹¹ 'Land to the East of Newport Sands' (ref. 3169314) (Para 12)

¹² It should also be noted that the Council considers residential conversions via permitted development rights to fall in to Category A as these have a 'detailed' permission from The Town and Country Planning (General Permitted Development) (England) Order 2015. This approach has been endorsed by the Secretary of State in the 'Land to the East of Newport Sands' decision (ref. 3169314) (Para 12)

on the site's delivery and asks for justification of the proposed build rates put forward. A copy of this proforma can be seen at Appendix 3; and

7 Finally, a wider consultation has been undertaken on this 5YHLS report to gather additional comments on its Category A sites.

Category B

3.14 In respect of **Category B** sites, the Council has undertaken an exercise of gathering 'clear evidence' to demonstrate these sites are deliverable. As a starting point, each Category B site is considered not to be deliverable and only where the Council is satisfied there is clear evidence in support of these sites has it concluded that site to be deliverable. Further detail as to how the Council has gathered 'clear evidence' is presented below.

The Council's approach to preparing 'clear evidence' for Category B sites

- 3.15 In light of our analysis of relevant policy and guidance, the Council has sought to gather 'clear evidence' to support the deliverability of its Category B sites.
- 3.16 Where a site with outline permission also had a reserved matters application for housing submitted – but not determined – at the base date the Council considers this to be sufficient clear evidence in and of itself of the site's deliverability (irrespective of whether or not a proforma was returned). Such sites already had firm progress towards becoming a Category A site with a detailed permission (through the submission of a reserved matters).
- 3.17 Some respondents to the consultation considered the above is not in accordance with policy and guidance. The Council has considered this response but is satisfied that the submission of a reserved matters application for housing constitutes 'clear evidence' in accordance with policy and guidance. For example, it demonstrates there is firm progress towards the submission of an application (as there is one submitted); it shows there has been firm progress to site assessment work (as such work would have been undertaken for the submission); and provides detail of required infrastructure for the scheme, suggests viability etc. Moreover, these are sites that are suitable now and available now. Developers are unlikely to prepare and submit reserved matters applications investing significant money in them if they were not then intent on developing the site out. We are therefore satisfied there is a realistic prospect of these sites coming forward in the five-year period.
- 3.18 For other Category B sites, the Council prepared a 'Category B site proforma' (prepared jointly with Mid-Suffolk): a copy of which can be seen at Appendix 3. This proforma was sent to the relevant developers/landowners/agents of Category B sites. As can be seen, the proforma:
 - Confirms to developers/landowners/agents that the Council, as a starting point, approach all Category B sites as not being deliverable;
 - Requires details of the progress being made towards the submission of detailed applications, the discharge of conditions, and the progress of site assessment work;
 - Requires details of whether a house builder/s has been secured to develop the site and if not, what progress has been made to do so. This is to consider the capacity of a particular house builder/s and the likely lead-in times if one has not been secured;
 - Asks the respondent to provide their anticipated build-out trajectory for the site and importantly to justify why the rates suggested are reasonable. For example, details are

requested on how many outlets are likely to be delivering from the site and the levels of affordable housing: both of which are known to impact delivery rates¹³; and

- Requires details of key risks in achieving the identified trajectory. This includes questions regarding whether the site is available now; relevant viability information; relevant infrastructure information; and the potential impact of the COVID-19 pandemic.
- 3.19 The Council considers that the proforma seeks to ascertain a variety of site-specific evidence that, taken together, will be of a high-evidential value sufficient to demonstrate the deliverability of a full range of Category B sites where they are to be included. The questions not only expand upon the examples of what constitutes 'clear evidence' in the PPG (ID: 68-007) but they are written to be deliberately direct in order to elicit firm and detailed responses.
- 3.20 Crucially as made clear on the proforma the Council has undertaken its own assessment of the proforma returns. This is to consider whether the evidence provided is realistic and robust. In addition, the Council has undertaken a wider consultation on this report to gather additional comments on the deliverability of its sites.
- 3.21 It is of note that as part of the consultation there were some responses asking why some sites were not considered deliverable or did not form part of the supply. The reason for this is because the Council must be able to evidence its Category B supply in accordance with the relevant tests. While the Council may anticipate a site will come forward in the five-year period that is not the test of 'deliverability'. Where the Council has not been able to obtain 'clear evidence' in support of Category B sites it cannot count said sites delivery to the 'deliverable' supply¹⁴. Furthermore, some sites were approved after the base date. Hence, some sites are not included in the supply.

How has the Council assessed and applied lead-in times and build rates for both Category A and B sites?

- 3.22 The Council has undertaken a local analysis of developments across both Babergh and Mid-Suffolk districts to benchmark lead-in times and build rates for differing site sizes. This local analysis has also supplemented with national evidence detailed in Lichfields' research 'Start to Finish' (second edition) published in February 2020. These together:
 - Provide a benchmark to assess whether proforma returns are realistic taking account of additional detail provided that could justify higher rates; and
 - Provide statistical averages that can be applied in the Council's trajectory to sites (by size) where the developer/landowner has not provided expected delivery rates.
 - This analysis is fully detailed in Appendices 4 and 5; however, Table 3.1 and Table 3.2 below details a summary of the findings. In the table:
 - Lead-in Time (1) = the time from validation of first application to first completion; and
 - Lead-in Time (2) = the time from approval of first detailed permission to first completion.

Site Size	Lead-in Time (1)		Lead-in	Sample Size	
	Mean	Median	Mean	Median	
10-99 dwellings	3.3 years	2.7 years	2.0 years	1.6 years	13
100-499 dwellings	3.9 years	3.5 years	1.7 years	1.6 years	37

Table 3.1 Local Lead-in Time Analysis

Source: Babergh District Council / Mid-Suffolk District Council / Lichfields Analysis

¹³ As detailed in Lichfields research 'Start to Finish' (second edition) published in February 2020

¹⁴ For example, the 'Land East Of The Constable Country Medical Centre, Heath Road, East Bergholt' (75 units).

Table 3.2 Local Build Rate Analysi	able 3.2 Local Build Rate Analysis								
Site Size	Build Rate Averages	Build Rate Medians	Sample Size						
10-49 dwellings	14 dpa	13 dpa	8						
50-99 dwellings	29 dpa	32 dpa	17						
100-499 dwellings	33 dpa	33 dpa	8						

Source: Babergh District Council / Mid-Suffolk District Council / Lichfields Analysis

- 3.24 The median lead-in times and build-rates have been applied in the accompanying trajectory to sites where the Council has no site-specific information or where the Council considers proposed rates/lead-in times to be overly optimistic. The median is used as the benchmark given this is the mid-point scheme: accounting for a distribution of data that is not equal around the average.
- 3.25 As part of the consultation, one comment questioned whether reviewing lead-in times and build rates across both Districts was a robust approach. By way of response, it is worth emphasising that the Council has historically reviewed its build rates and lead-in times with Mid-Suffolk. The areas are broadly similar with many developers operating in both Districts. While there are currently different policy structures, the Councils are preparing a joint local plan and currently share a development management team. Importantly, measuring across both districts provides a larger dataset of local lead-in times and build rates which helps smooth out any outliers in the data. Therefore, the data provides a more realistic benchmark of how long it takes developments to come forward across two broadly comparable districts. The Council is therefore satisfied that reviewing build rates across both Districts is robust.
- 3.26 Finally, it should also be noted that the lead-in and build-rate analysis has been updated in response to consultation feedback¹⁵.

How has the Council considered the impact of the COVID-19 pandemic in its assessments for both Category A and B sites?

3.27 The below sets out the Council's consideration and approach to assessing the impact COVID-19 will have on delivery in the district. This includes a review of market signals and appeal precedent in terms of calculating 5YHLS post-COVID.

Market intelligence

3.28 The Council has engaged with developers regarding the impact of the pandemic. As of now, many local developers have already indicated a positive trend. Whilst they note there was an initial sharp downturn to the economy and delivery as a result of the lockdown this is beginning to reverse. Through a local developers' forum, it was estimated that delivery in the 2020/21 period would likely be reduced by a third of what had been expected. More detail was provided in some of the proformas returned as part of the 5YHLS engagement exercise. For example, Taylor Wimpey commented as part of the five-year housing land supply evidence that its sites closed down during lockdown, but they had been steadily getting back online, with full staff levels albeit working in a different way. Following a period of slow sales, it was experiencing a steady sales rate typically at a 30%+ reduction to its previous rates, across the region, but were optimistic about a small recovery in 2021/22 with further gains in 2022/23. Persimmon has also indicated that the pandemic had not had a detrimental impact on sales thus far.

¹⁵ For example, M/3153/14/FUL amended from 136 dpa to 35.5 dpa based on revised completions data provided by developer.

3.29 Nationally, a number of developers have provided trading updates to the stock exchange including:

- Barratt's trading update on the 6th July 2020 notes a yearly drop of 29.4% in completions to March 22nd 2020 as a result of the COVID-19 pandemic compared to the previous year. It also states that on sites that have been reopened for four weeks or more are operating at c.75% of construction levels prior to lockdown given social distancing requirements.
- 2 Taylor Wimpey Business Update of the 5th June 2020 states the team are on track to reach meaningful production capacity from the end of June 2020 and that their priority remains scaling up operations in a controlled, safe and responsible way. More recently, Berkeley has indicated that it expects to deliver 40% fewer homes this year.
- 3 Persimmon released a COVID-19 Update on the 14th May 2020 which stated that the Group began a phased return to work on its construction sites in England and Wales on 27 April 2020 and that during the week beginning 4 May 2020 c. 65% of production capacity had been restored.
- 4 Berkeley Final Results Announcement of the 17th June 2020 state that after an initial reduction to around 40% of normal production capacity, activities have been largely restored and stabilised through the effective implementation of these safe working practices and, on average, sites are currently operating at around 80% of production capacity.
- 5 Bellway's Trading Update published on the 9th June 2020 stated that resuming construction activity on a phased basis began on Monday 4 May, focusing primarily on those properties in the latter stages of production. Following the success of this trial, Bellway has now restarted construction activity on around 230 sites, although productivity is reduced, and work is still primarily limited to those homes which are nearing completion. Over the coming weeks, the careful introduction of further social distancing working practices should enable more than one tradesperson to work in a home at the same time, albeit on separate floors. This will help to increase the construction rate, whilst maintaining a safe onsite working environment.
- 6 Redrow's Trading Update of the 30th June 2020 stated that construction activities were currently underway across 124 developments. The new construction protocols that have been put in place, together with extended customer handover procedures, lengthened build times and this will continue to impact the pace of output over coming weeks.
- 7 Vistry Trading Update of 20th May 2020 states over 70% of normal production capacity has already been restored as teams get used to the new COVID-safe operating procedures.

Appeal precedent

There have also been a few appeal decisions issued since the start of the pandemic that consider the impact of COVID-19. These focus on whether an appellant should make a blanket discount to a LPA's housing supply position as a result of the pandemic. In summary:

- Land North of Nine Mile Road (LPA: Wokingham) (ref. 3238084): This decision was issued on the 9th April 2020: i.e. at the start of lockdown. The Inspector agreed with the appellant that given the impact of the lockdown many sites had been temporarily mothballed and concluded a blanket discount should be made to the Council's supply;
- Land at Hawthorns (LPA: Waverley BC) (ref. 3211033): This appeal was recovered by the Secretary of State. In this appeal the Secretary of State noted the Wokingham appeal but did not apply a blanket discount to the Council's supply. This was because the appellant did not put forward any specific evidence about the deliverability of sites and the specific impact of COVID-19;

- Woburn Sands (LPA: Milton Keynes) (ref. 3169314): This is another recovered appeal by the Secretary of State. Again, the Secretary of State made no blanket discount given the appellant put forward no site-specific evidence about the deliverability of individual sites in relation to COVID-19.
- Land off Maldon Road (LPA: Colchester BC) (ref. 3248038) (CD 6.18): The Inspector concluded that making a wider 'allowance' or 'adjustment' for COVID-19 was not appropriate based on the evidence available before him. However, the Inspector also suggested that forecasts on the pandemic's effect on actual housing delivery were not directly relevant to 5YHLS as it does not affect the number of deliverable sites (DL 54).

As of writing, the Council is unaware of a decision relating to a case in which the Council has 3.31 applied a discount to their own supply to account for the impacts of COVID-19.

The Council's approach

- Taking the above together, the Council has applied a COVID-19 discount to its own supply on 3.32 the delivery of sites in 2020/21. It is clear COVID-19 has, and will have, an impact on delivery and the Council considers it only right to account for this now to provide a more realistic assessment. A discount has only been applied to sites where the Council have used median leadin times and build rates to determine delivery within the five-year period. For this discount, it has been assumed that a developer's capacity to build will only be 55% of a normal year (i.e. a 45% discount to its capacity). This discount accounts for:
 - An initial three-month period (from April to June 2020) where the Council takes a 'worst-1 case' position that no completions would have been recorded during the main period of lockdown: and
 - For the remaining nine-month period (from July 2020 to the end of March 2021) where 2 delivery output is 75% of normal rates given social distancing requirements on construction sites.
- No discount is applied from April 2021 whereby it is assumed delivery output will be 100% of 3.33 normal build rates. Of course, this is an evolving position and the Councils do not know how long social distancing will remain and in what format, but a period to end of March 2021 is considered a reasonable assumption at this stage. Even if they are still in place at this point, it is considered that by this point developers will have had sufficient time to make efficient gains to allow them back up to full delivery output.

The below sets out some examples of how the discount works in practice: 3.34

- If a 100-unit development was under construction and was expected to deliver at the median rate of 33 dpa in 2020/21 the Council have assumed that only 18-units will actually be delivered; and
- If a 100-unit scheme was under construction but only had 10 units to complete in 2020/21, then it would be assumed that all 10 units will be delivered. This is because 10 units is within 55% of normal capacity (in this case a maximum of 18 units).
- As aforementioned, the Council has only applied a COVID-19 discount to sites where the Council 3.35 applies median lead-in times and build-rates. For sites with a proforma return (either Category A or B), the developers own figures have typically been applied because this is already factored into their assumptions. The Council has only done this where it is satisfied the proforma takes a prudent approach to delivery rates and fully considers the impact of COVID-19 on the site's delivery.

- 3.36 Where sites where expected to start delivering units in 2020/21 based on median lead-in times, the Council has assumed delivery will now start from 2021/22. Again, this demonstrates a prudent approach allowing additional time for developments that would otherwise reasonably be expected to commence to get on site and deliver homes.
- 3.37 Overall, the approach taken is considered to be appropriately prudent. The effects of the pandemic to housing delivery are still unfolding, and the Council therefore applies what it considers to be a worst-case scenario to delivery in 2020/21: as judged against the market intelligence set out above with most developers at between 70-80% capacity. While a more optimistic position could be adopted (i.e. a 30% discount or less) it is felt that to have the most robust supply position in a time of great uncertainty a worst-case scenario is appropriate. In any case, the discount does not make a significant difference to the overall supply position given most sites are of a scale that would still be expected to deliver in full within the five-year period irrespective of a discount to delivery in just the year 2020/21.While there is appeal precedent against applying a blanket 'COVID' discount, this is from the side of an appellant seeking to apply one retrospectively in circumstances where the Council's position pre-dates the pandemic. The Council's approach here is one of prudence and applying a discount now demonstrates an appropriate response to the current uncertainties. Furthermore, applying a discount from the outset negates any potential for a discount to be applied ad-hoc post publication of this report.

Consultation responses regarding the COVID-19 discount

- 3.38 As part of the consultation, the Council received responses that it was being too pessimistic with regards to the COVID-19 discount applied. In response to this, a 45% discount does appear to be on the upper end of the potential loss in delivery based on market intelligence. The Council did consider applying a smaller discount (i.e. a more mid-range discount) but concluded applying a more cautious 'upper-range' discount would be more robust given current uncertainties.
- The Council also received responses that a discount should also be applied to 2021/22 (i.e. year two of the five-year period). This is to account for the potential availability of a vaccine mid-2021, resulting in lower delivery rates in this year. In response to this the Council is satisfied its discount is sufficiently prudent and it will not apply a discount to 2021/22. The discount was applied to 2020/21 based on market intelligence from which it is clear the capacity of developers was initially impacted but that it is increasing as work practices embed. The longer-term impacts of the pandemic are unknown, and the Council does not yet know when a vaccine will be available nor what social distancing measures will be in place next monitoring year. The Council therefore considers it unreasonable to apply a discount to 2021/22 based on speculation as well as the current monitoring year for which a discount is applied based on a broader review of market intelligence.

Conclusions

3.40 Overall, the Council has undertaken a thorough review of policy, guidance, and appeal precedent to determine the 'deliverability' of its sites. From this, the Council considers it has a robust methodology to taking account of a full range of factors. The next section details the findings of the Council from a full deliverability review of its supply trajectory. **4.0**

4.1

The Council's Five-Year Housing Supply: Specific Sites

The below summarises the findings of the Council's full deliverability review of the Council's deliverable supply reviewed in accordance with the methodology set out in Section 3.0. A separate table of housing supply accompanies this report detailing year-by-year completions. This includes key site information and a summary detailing why the Council considers each individual site to be deliverable. In addition, the returns from both the Category A and B proformas are included at Appendix 6.

Proforma and consultation feedback

4.2

4.3

4.4

The Council issued Category A proformas and Category B proformas to relevant developers/landowners/agents. In total, five sites have proforma returns (some proformas cover multiple sites) which can be viewed at Appendixes 6 and 7 of this report.

Further feedback was provided regarding the sites' deliverability as part of the consultation of this report. This has been considered and taken into account on individual sites.

Category A Sites

The below summarises the Category A supply that the Council has identified. As per the review of policy and guidance in Section 3.0 of this report, these are sites that have a detailed planning permission and are presumed to be deliverable. Site-specific delivery rates and site commentary is included in the accompanying Babergh 5YHLS Trajectory (2020).

Major (Commenced)

In total, the Council has identified 25 major development sites that have already commenced development and are considered to be deliverable. Across the five-year period these are expected to deliver 1,031 units.

РР Туре	No. Sites	Delivery in	Delivery in Five-Year Period				
		2020/21	2021/22	2022/23	2023/24	2024/25	Total
Full PP	14	150	216	90	44	28	528
Reserved Matters	9	42	121	107	84	81	435
Permitted Development	2	0	21	0	47	0	68
Total	25	192	358	197	175	109	1,031

Table 4.1 Major Development Sites Expected Five-Year Delivery (Commenced)

Source: Babergh District Council / Lichfields

Non-Major (commenced)

4.5

In total, the Council has identified 141 non-major development sites that have already commenced development and are considered to be deliverable as of the base date. Across the five-year period these are expected to deliver 263 units. Given these are non-major development sites relating to development of nine or less units, it has been assumed that the majority will be built out in 2020/21 – even when applying a COVID discount. There are however a few sites of either eight or nine units in size where applying a COVID discount would mean some delivery in 2021/22.

РР Туре	No. Sites	Delivery in	Delivery in Five-Year Period				
		2020/21	2021/22	2022/23	2023/24	2024/25	Total
Full PP	115	191	4	0	0	0	195
Reserved Matters	17	54	2	0	0	0	56
Permitted Development	9	12	0	0	0	0	12
Total	141	257	6	0	0	0	263

Table 4.2 Non-Major Development Sites Expected Five-Year Delivery (Commenced)

Source: Babergh District Council / Lichfields

Major (not-commenced)

4.6

In total, the Council has identified nine major development sites that have not yet commenced development but are considered to be deliverable as of the base date. Across the five-year period these are expected to deliver 354 units. As set out in Section 3.0, longer lead-in times have been applied to sites that would normally be expected to start delivering in 2020/21 given the COVID-19 pandemic. This results in their being no delivery in 2020/21 from this source of supply.

Table 4.3 Non-Major Development Sites Expected Five-Year Delivery (Not-Commenced)

РР Туре	No. Sites	Delivery in	Delivery in Five-Year Period				
		2020/21	2021/22	2022/23	2023/24	2024/25	Total
Full PP	5	0	59	81	66	66	272
Reserved Matters	4	0	52	29	0	0	81
Permitted Development	0	0	0	0	0	0	0
Total	9	0	111	110	66	66	353

Source: Babergh District Council / Lichfields

Non-Major (not-commenced)

- 4.7 In total, the Council has identified 251 non-major development sites that have not yet commenced development but are considered to be deliverable as of the base date. Across the five-year period these are expected to deliver 576 units.
- 4.8 For non-major development, the Council has assumed that non-implemented sites with full planning permission, reserved matters, or permitted development right prior approvals to deliver in Year two (2021/22). Non-major permissions with outline permission are assumed to deliver in Year three (2022/23) to account for the need to gain reserved matters approval before commencement.

РР Туре	No. Sites	Delivery in	Delivery in Five-Year Period				
		2020/21	2021/22	2022/23	2023/24	2024/25	Total
Full PP	162	0	333	0	0	0	333
Reserved Matters	14	0	62	0	0	0	62
Outline Permission	56	0	0	151	0	0	151
Permitted Development	19	0	30	0	0	0	30
Total	251	0	425	151	0	0	576

Table 4.4 Non-Major Development Sites Expected Five-Year Delivery (Not-Commenced)

Source: Babergh District Council / Lichfields

Category B Sites

- 4.9 From the Council's review, there are six deliverable Category B sites based on the evidence available. The reasoning for each site is set out in the accompanying Babergh table of housing supply. Of these, the Council received a proforma for four sites. Four sites (including two for which a proforma was returned) also had a reserved matters application submitted as of the base-date: three of which have since been approved.
- 4.10 Finally, it should be noted that the Council reviewed a further nine Category B sites (totalling 280 units) that currently have an extant outline planning permission: some of which had only recently been approved as of the base date. While proformas were sent to relevant developers/landowners/agents, none were returned. The Council has therefore not considered these as being deliverable for the purposes of this assessment.

Summary

Table 4.5 Category B Sites Expected Five-Year Delivery

РР Туре	No. Sites	Delivery in	Delivery in Five-Year Period				
		2020/21	2021/22	2022/23	2023/24	2024/25	Total
Outline Permission	6	0	25	153	219	222	619

Source: Babergh District Council / Lichfields

The Council's supply from specific sites

4.11

Taking the above together, the Council has total deliverable supply of 2,800 units from 431 specific sites. This comprises both Category A and B development from major and non-major sites. 46% of the development expected to be delivered in the five-year period are on sites that have already commenced as of the base date.

Table 4.6 Babergh District Council	Deliverable Supply
------------------------------------	--------------------

РР Туре	No. Sites	Delivery in Five-Year Period					
		2020/21 2021/22 2022/23 2023/24 2024/25 Total					Total
Category A (Commenced)	166	449	364	197	175	109	1,294
Category A (Non-Comm)	260	0	536	261	66	66	929
Category B	6	0	25	153	219	222	619
Total	432	449	925	611	460	397	2,842

Source: Babergh District Council / Lichfields Analysis

5.0

5.1

5.4

The Council's Five-Year Housing Supply: Windfall Allowance

This section considers the appropriate windfall allowance for Babergh district in accordance with policy and guidance.

Policy and guidance

5.2 The NPPF (2019) permits Council's to include an allowance for windfall (i.e. unplanned for) development. Paragraph 70 states:

"Where an allowance is to be made for windfall sites as part of anticipated supply, there should be compelling evidence that they will provide a reliable source of supply. Any allowance should be realistic having regard to the strategic housing land availability assessment, historic windfall delivery rates and expected future trends."

5.3 The PPG contains little specific guidance for calculating a windfall allowance. In respect of 'housing and economic land availability assessments', it simply states that an allowance may be justified subject to 'compelling' evidence (ID: 3-023). More related to demonstrating a 5YHLS, the PPG also explains what information an APS needs to include (OD: 68-014). This states that APSs should include details of permissions granted for windfall development by year and how this compares with the windfall requirement.

Assessment of historic rates of windfall development

Monitoring records show that since 2014/15, windfall sites have consistently delivered a significant proportion of Babergh's housing completions. Table 5.1 presents the total number of windfall completions between 2014/15 to 2019/20 as a proportion of total completions. This shows that since 2014/15, 68% of net completions on all residential development has been windfall sites (including garden land development and large sites).

Monitoring Year	Net Completions	Windfall Completions (Including Garden land development)	% of Net Completions
2014/15	172	83	49%
2015/16	157	124	69%
2016/17	226	168	74%
2017/18	331	221	62%
2018/19	579	456	79%
2019/20	266	195	73%
Totals	1,731	1,220	68%

Table 5.1 Windfalls as a Proportion of Net Completions

Source: Babergh District Council / Lichfields Analysis

Windfalls: methodology and calculation

The methodology for calculating the districts windfall allowance remains – in the main – consistent with that in the September 2019 'Housing Land Supply Position Statement'. Previous windfall development over the past seven years has been analysed and in doing so the following have been removed from the assessment:

- 1 Sites in residential gardens (given policy aims to restrict such development); and
- 2 Major development (i.e. 10 or more dwellings in size) as these sites would be expected to be allocated in the emerging plan and are therefore not a reliable source of supply moving forwards.

Further to the above, it has been established that the Council does not hold complete records to allow identification of all windfall sites for fewer than ten dwellings granted on appeal. Where such information is available, it would usually be the case that relevant records are considered a potentially unreliable source of future supply based on their contribution to past trends.

Sources of windfall

There are a variety of sources of windfall development in the district. Figure 5.1 and Table 5.2 presents a breakdown of the sources of windfall development (excluding garden development). As also shown in Table 5.2, in the last six years, the largest proportions of windfall development have come from agricultural buildings/land, sites which have previously been in C-Class use, and B-Class changes of use.

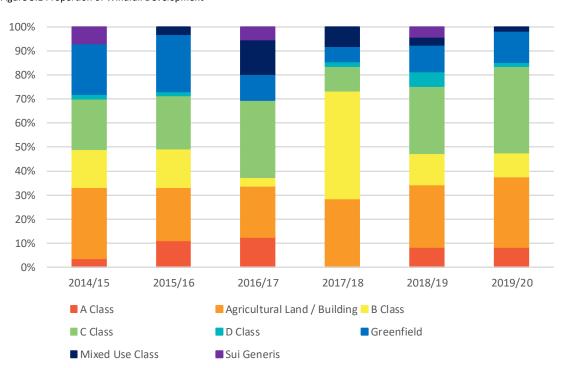


Figure 5.1 Proportion of Windfall Development

Source: Babergh District Council / Lichfields Analysis *note this graph refers to the previous use classes.

5.7

Source of Windfall	Total Delivery	Proportion of Total Windfall development
A Use Class	33	8%
Agricultural Buildings / Land	113	26%
B Use Class	68	16%
C Use Class	112	26%
D Use Class	13	3%
Greenfields	60	14%
Mixed Use Class	20	5%
Sui Generis	13	3%

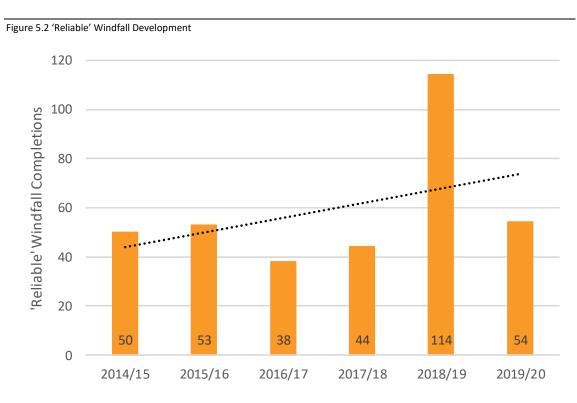
Table 5.2 Breakdown of Windfall Development in Babergh District Since 2014/15

Source: Babergh District Council / Lichfields Analysis *note this table refers to the previous use classes.

5.8 Given the rural nature of the district and changes in modern agriculture it is reasonable to assume that windfall completions on previous agricultural buildings and greenfield sites will continue to provide a consistent source of windfall. It is also expected that windfall completions on B Use Class buildings will continue to provide a modest contribution due to the temporary change to permitted development rights remaining, as can development from former C Use Class Buildings.

5.9 Based on historical trends, the following sources of windfall development have been deemed unreliable in that they are unlikely to provide a reliable source of supply taking into account current and future planning policy:

- A Use Classes;
- D Use Classes;
- Mixed Use Classes; and
- Sui Generis.
- 5.10 When removing these sources, Figure 5.2 details the windfall completions by year from what the Council considers 'reliable' sources of windfall development. On average, the Council has delivered 58.8 dpa from these sources of windfall; albeit with a large peak of development in 2018/19.
- 5.11 Recent fundamental changes have been announced to the Use Classes Order that will have come in to effect on the 1st September 2020. The primary change is the combination of various A, D, and B class development into a new 'E' Class allowing greater flexibility to move between uses. Furthermore, additional permitted development rights are being implemented – including the ability to demolish vacant office buildings and rebuild them with residential uses. At this stage, it is unclear how these changes will impact future levels of windfalls given there is no previous trend data or capacity study to make a robust future projection. For now, the above approach is considered prudent and robust based on past trends.



Source: Babergh District Council / Lichfields Analysis

Consistent with the previous 5YHLS position statement (September 2019) the windfall allowance has only been included in years four and five to reflect an assumed three-year implementation period of planning permissions. This is to ensure no double counting occurs with current permissions. Based on the analysis above, it is concluded that there is compelling evidence that windfall allowance of 50 dpa in years four and five is justified and reasonable.

Conclusion

5.13

On the basis of the above assessment the Council considered there is compelling evidence that a windfall allowance of 50 dpa for years four and five.

6.0

6.1

The Council's Five-Year Housing Land Supply Position

The below summarised Babergh District Council's concluded 5YHLS position for the relevant five-year period from the 1st April 2020 to the 31st March 2025.

Summary

The Council's five-year requirement

6.2

As detailed in Section 2.0, the five-year requirement is 2,184 dwellings across the five-year period. This is on the basis of the Standard Method annual requirement of 416 dpa plus a 5% buffer.

Table 6.1 Babergh	District Council 5YHLS Requirem	ent

Babergh District Council 5YHLS Requirement		
Annual Requirement	416 dpa	
Shortfall	n/a	
Buffer	5%	
Total five-year requirement	2,184 units	

Source: Lichfields Analysis

The Council's deliverable supply

- 6.3 The Council has undertaken a thorough review of its housing supply to identify specific
 'deliverable' sites. These have been identified through the Council's annual monitoring process and are supported by 'clear evidence' where necessary.
- 6.4 As explained in this report and evidence in its appendices, the Council's process of identifying and evidencing the 'deliverability' of its sites has taken account of relevant policy, guidance and planning precedent. It has also been informed by a review of local and national lead-in times and build-out rates as well as taking account of local and national market signals: in particular the potential impact of COVID-19.
- 6.5 From this exercise, the Council considers it can demonstrate a supply of 2,800 units from specific sites. This report also provides compelling evidence that a windfall allowance of 50 units in years four and five is also justified. In total, the Council's five-year supply is therefore 2,900 units as detailed in Table 6.2.

Source of Supply	Supply (units)
Category A (Commenced)	1,294
Category A (Not Commenced)	929
Category B	619
Windfall Allowance	100
Total Supply	2,942

Table 6.2 Babergh District Council Deliverable Supply

Source: Babergh District Council / Lichfields Analysis

The Council's concluded 5YHLS position

6.6

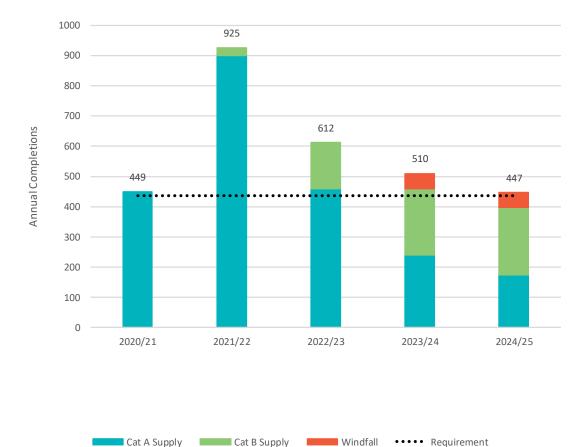
On the basis of the above, the Council can demonstrate a 6.64-year supply between the 1st April 2020 to the 31st March 2025 as detailed in Table 6.3.

Table 6.3 Babergh District Council's 5YHLS Position between 1st April 2020 to 31st March 2025

Five-Year Requirement	2,184
Total Supply	2,942
Years Supply	6.74 Years
Surplus/Deficit	+758

Source: Babergh District Council / Lichfields Analysis

Figure 6.1 Babergh Five-Year Supply Projection



Source: Babergh District Council / Lichfields

Scenario testing

6.7

While not required by national policy, the Council has considered a number of scenarios in order to stress-test the Council's concluded 5YHLS position.

Scenario 1 – 10% buffer

6.8 As detailed in Section 2.0 of this report, a 10% buffer would only apply should the Council wish to confirm its supply. While the Council is unable to confirm its supply now, it may wish to do so

through the emerging Joint Local Plan. In this Scenario, the Council would be able to demonstrate a 6.43-year supply as detailed below.

 Table 6.4 Babergh District Council's 5YHLS: Stress Test Scenario 1

Five-Year Requirement (10% buffer)	2,288
Total Supply	2,942
Years Supply	6.43 Years
Surplus/Deficit	+654

Source: Babergh District Council / Lichfields Analysis

Scenario 2 – 20% buffer

6.9

As detailed in Section 2.0 of this report, a 20% buffer would be imposed on the Council should its 2020 HDT (due to be published in November 2020) measurement be less than 85%. The Council does not anticipate this will occur given the 2019/20 completions recorded. However, should for whatever reason a 20% buffer be imposed the Council would be able to demonstrate a 5.90-year supply as detailed below.

Table 6.5 Babergh District Council's 5YHLS: Stress Test Scenario 2

Five-Year Requirement (20% buffer)	2,496
Total Supply	2,942
Years Supply	5.89 Years
Surplus/Deficit	+446

Source: Babergh District Council / Lichfields Analysis

Scenario 3 – Small sites lapse

- 6.10 There is no explicit requirement in either policy or guidance to apply a lapse rate to small sites, however in some cases LPAs have considered it appropriate. In the case of Babergh the Council has not applied such a lapse rate to its 5YHLS in previous assessments. Notwithstanding, the below sets out three scenarios whereby a lapse rate of either 5%, 10%, or 20% has been applied to all non-major small sites that have not commenced (which currently totals 576 units) plus the small sites already removed as per Stage 3 (Paragraph 3.13) of calculating the Council's total Category A supply (which totals 139 units). These sites are added back in, otherwise the Council would be applying a double lapse rate as part of this exercise.
- 6.11 The below scenario is not advanced by the Council as the basis for its 5YHLS assessment, but the exercise serves as a demonstration of the Council's robust supply. Indeed, even if all noncommenced small sites lapsed with no delivery – an unlikely scenario – the Council would still be able to demonstrate a five-year supply with a 5% buffer given a surplus of 759 units can be demonstrated. This is of course despite applying prudent median local build rates and a worst case COVID-19 scenario for 2020/21 to ensure a robust supply position.

0			
Small Site Lapse Rate	5% SS Lapse	10% SS Lapse	20% SS Lapse
Five-Year Requirement (5% buffer)	2,184	2,184	2,184
Total Supply (Applying SS Lapse)	3,032	2,983	2,885
Years Supply	6.94 Years	6.83 Years	6.61 Years
Surplus/Deficit	3,032	2,983	2,885

Table 6.6 Babergh District Council's 5YHLS: Stress Test Scenario 3

Source: Babergh District Council / Lichfields Analysis

6.12 As part of the consultation, some respondents advocated applying a lapse rate to the small site delivery. The Council has not applied a lapse rate historically and no Inspector has recommended for one to be applied. The test of deliverability is clear, that small sites with an extant permission are presumed deliverable and there is no requirement to apply a lapse rate to this supply.

Furthermore, the Council also stripped out small sites that had commenced with historical permissions (see stage 3, paragraph 3.13). These are sites that may have had a material start on site but may not have delivered a unit for a considerable period of time. Doing this, in effect applies a lapse rate given these sites would be treated as deliverable against the policy definition. Thus, the Council is not applying an additional lapse rate, partly to avoid double counting.

Appendix 1 Glossary of Terms

Annual Position Statement (APS): A document prepared by a Local Planning Authority with engagement with local developers/landowners/interested parties that is submitted to the Planning Inspectorate. This can 'confirm' a Local Planning Authority's Five-Year Housing Land Supply position for up to a year.

A Use Class: Use of premises for shops, financial and professional services, restaurants and cafes, drinking establishments or hot food takeaways as described in the Town and Country Planning (Use Classes) Order 1987 (as amended).

Build Rate: The annual build-out rate of new dwellings on a site.

B Use Class: Use of premises for business, general industrial or storage and distribution as described in the Town and Country Planning (Use Classes) Order 1987 (as amended).

Condition Discharge Application: A type of application where a condition in a planning permission or a listed building consent requires details of a specified aspect of the development (which was not fully described in the original application) to be approved by the local planning authority before the development can begin. This is also commonly known as 'discharging' conditions.

Core Strategy: The Core Strategy is one of the development plan documents forming part of a local authority's Local Plan (formerly the Local Development Framework). It sets out the long-term vision for the area, the strategic objectives, and the strategic planning policies needed to deliver that vision.

Conditions (or 'planning condition'): A condition imposed on a grant of planning permission (in accordance with the Town and Country Planning Act 1990) or a condition included in a Local Development Order or Neighbourhood Development Order.

C3 Use Class: Use of premises as a 'dwelling house' by a single person or by people living together as a family; or by no more than six people living together as a single household, as described in the Town and Country Planning (Use Classes) Order 1987 (as amended).

Deliverable: As defined in Annex 2 of the National Planning Policy Framework (2019):

"To be considered deliverable, sites for housing should be available now, offer a suitable location for development now, and be achievable with a realistic prospect that housing will be delivered on the site within five years. In particular:

a) sites which do not involve major development and have planning permission, and all sites with detailed planning permission, should be considered deliverable until permission expires, unless there is clear evidence that homes will not be delivered within five years (for example because they are no longer viable, there is no longer a demand for the type of units or sites have long term phasing plans).

b) where a site has outline planning permission for major development, has been allocated in a development plan, has a grant of permission in principle, or is identified on a brownfield register, it should only be considered deliverable where there is clear evidence that housing completions will begin on site within five years."

Detailed Planning Permission: A planning permission that can be implemented (i.e. a full planning permission or a site with both an outline permission and reserved matters approval).

Development Plan: A document setting out the local planning authority's policies and proposals for the development and use of land and buildings in the authority's area. This includes adopted Local Plans and neighbourhood plans and is defined in section 38 of the Planning and Compulsory Purchase Act 2004.

D Use Class: Use of premises including non-residential institution or for assembly and leisure as described in the Town and Country Planning (Use Classes) Order 1987 (as amended).

Dwellings per Annum (dpa)

First Housing Completion: The date of the first housing completion on site.

Five Year Housing Land Supply (5YHLS): Paragraph 73 of the National Planning Policy Framework (2019) requires Local Planning Authorities to be able to demonstrate five years' worth of housing: known as a Five Year Housing Land Supply.

Housing Delivery Test (HDT): As defined in Annex 2 of the National Planning Policy Framework (2019) as a mechanism which measures net additional dwellings provided in a local authority area against the homes required, using national statistics and local authority data. The Secretary of State should publish the Housing Delivery Test results for each local authority in England every November. The outcome of which determines whether a 5% or 20% buffer is applied to the five-year land supply requirement.

Lead-in Time: This measures the period up to the first housing completion on site from the submission date of the first planning application made for the scheme.

Local Housing Need (LHN): The number of homes identified as being needed through the application of the Standard Method set out in national planning guidance (or, in the context of preparing strategic policies only, this may be calculated using a justified alternative approach as provided for in paragraph 60 of this Framework) as defined in Annex 2 of the National Planning Policy Framework (2019).

Local Plan: Defined in Annex 2 of the National Planning Policy Framework (2019) as a plan for the future development of a local area, drawn up by the local planning authority in consultation with the community. In law this is described as the development plan documents adopted under the Planning and Compulsory Purchase Act 2004. A local plan can consist of either strategic or non-strategic policies, or a combination of the two.

Local Plan Allocation: Sites identified within a Local Plan for housing, industry or other use that identifies a specific area of land to be developed within the time period of the Plan.

Local Planning Authority: The local authority that exercise planning powers (i.e. determines local planning applications and prepares planning policy).

Mixed Use Class: Use of premises which provides a mix of complementary uses, such a residential, community and leisure uses, on a site or within a particular area.

National Planning Policy Framework (NPPF): sets out government's planning policies for England and how these are expected to be applied. The most recent NPPF was published in February 2019.

National Planning Practice Guidance (Guidance): The National Planning Practice Guidance ('PPG') adds further context to the NPPF.

Net Completions: Measures the absolute increase in stock between one year and the next, including other losses and gains (such as conversions, changes of use and demolitions).

Outline Planning Permission: A general application for planning permission to establish that a development is acceptable in principle, subject to subsequent approval of detailed matters.

Pre-Commencement Condition: A condition imposed on a grant of planning permission (in accordance with the Town and Country Planning Act 1990) or a condition included in a Local

Development Order or Neighbourhood Development Order which must be discharged prior to commencement of development.

Reserved Matters Application (RM): The application for approval of reserved matters should be made after the grant of outline planning permission and should deal with some or all of the outstanding details of the outline application proposal, including appearance, means of access, landscaping, layout and scale.

Start on Site: The point at which site works commence.

Sui Generis: Uses of land and buildings which do not fall within a specified use class of the Town and Country Planning (Use Classes) Order 1987 (as amended).

Windfall Sites: Defined in Annex 2 of the National Planning Policy Framework (2019) as Sites not specifically identified in the development plan.

Windfall Allowance: An allowance made in the five-year land supply for windfall sites (as defined above).

Appendix 2 Standard Method Calculation for Babergh District Council (2020)

The below details the calculation of the Standard Method figure for Babergh district in accordance with the latest PPG (see ID: 2a-004).

Step 1 – Setting the baseline

The districts 2014-based housing projections¹⁶ are:

- 40,249 households in 2020
- 43,149 households in 2030

Therefore, 2,900 new households are projected in the district during this period. This equates to an average of 290 new households per year.

Step 2 – An adjustment to take account of affordability

The districts median workplace-based affordability ratio (i.e. the ratio of workplace-based earnings to house prices) is 10.95. Given this is over 4, the following adjustment is required.

The adjustment factor is calculated using the following formula:

Figure 6.2 Adjustment Factor Formula - Standard Method

$$Adjustment\ factor = \left(\frac{Local\ affordability\ ratio\ -4}{4}\right)x\ 0.25 + 1$$

Source: National Planning Policy Guidance (ID: 2a-004)

Therefore, the adjustment factor for the district is 1.434375.

Step 3 – Capping the level of any increase

The level of increase of the adjustment factor is capped depending on whether or not the Council has adopted a local plan within the last five-years. Given the Babergh Core Strategy (2014) is more than five-years old, the potential cap is 40% above the higher of:

- a The average household growth for the district calculated in step 1: 290 dpa; or
- b The average housing requirement figure set out in the most recently adopted strategic policies (i.e. the Babergh Core Strategy 2014): 300 dpa.

In the case of Babergh, the housing requirement from the Babergh Core Strategy (2014) is the greater figure. Therefore, the potential cap is 300 dpa times 1.4 = 420.

The average baseline figure (calculated in Step 1) times the adjustment factor (calculated in Step 2) equals 416 dpa which is below the cap of 420 dpa.

The Standard Method figure for Babergh District Council with a 2020 base date is therefore 416 dpa.

¹⁶ In calculating the standard method more recently published household projections are not used in accordance with the PPG (ref. 2a-005)

Appendix 3 Category A and B Proformas

Mid-Suffolk & Babergh District Councils: Site Deliverability Proforma / Site Questions (2020) – CATEGORY A SITES

Site Address:

[<mark>INSERT</mark>]

Developer/Site Promoter:

[<mark>INSERT</mark>]

Purpose of this proforma:

This proforma has been prepared in order to gather relevant site-specific evidence to allow Mid-Suffolk and Babergh District Councils to prepare the Council's respective five-year housing land supply positions. In accordance with policy and guidance major sites benefitting from a detailed permission (i.e. reserved matters or full permission) are presumed deliverable. Unless otherwise stated we will presume your site is indeed deliverable.

However, in light of the COVID-19 pandemic, we are seeking the below information to confirm delivery rates and gauge the impact on the delivery of sites expected to deliver both within and beyond the five-year period.

1. <u>Site Planning Status (completed by the Council):</u>

- Allocation reference: [INSERT]
- Outline Planning Permission reference: [INSERT]
- Reserved Matters reference: [INSERT]
- Full Planning Permission reference: [INSERT]
- Brownfield Register reference: [INSERT]
- Permission in Principle reference: [INSERT]
- No Planning Status/Other (please explain): [INSERT]
- 2. <u>Please provide the delivery intentions and anticipated start and build-out rates (from</u> <u>1st April to 31st March of each year):</u>

20/21	21/22	22/23	23/24	24/25	5-year period delivery
XX	XX XX	<mark>XX</mark>	<mark>XX</mark>	<mark>XX</mark>	XX XX

25/26	26/27	27/28	28/29	29/30	30/31	31/32	32/33	33+
XX	<mark>XX</mark>							

(please also provide the expected delivery beyond 1st April 2025 if known. This will support the Council's local plan trajectory which is being prepared alongside the 5YHLS report)

3. <u>What impact, if any, has the COVID-19 pandemic had on the number of dwellings to be completed within the next five years on this site?</u>

[<mark>INSERT</mark>]

4. In support of the above trajectory, please provide a brief justification for the assumed build rates with refere to factors such as the number of outlets, affordable housing, and market trends:

Signed on behalf of [<mark>insert name of</mark> developer/site promoter]	
Name	
Position	
Date	

Mid-Suffolk & Babergh District Councils: Site Deliverability Proforma / Site Questions (2020) – CATEGORY B SITES

Site Address:

[<mark>INSERT</mark>]

Developer/Site Promoter:

[<mark>INSERT</mark>]

Purpose of this proforma:

This proforma has been prepared in order to gather relevant site-specific evidence to allow Mid-Suffolk and Babergh District Councils to determine the deliverability of the site in question. The questions below have been tailored to address the deliverability factors cited in Annex 2 of the revised National Planning Policy Framework (2019) and the National Planning Policy Guidance (ID: 68-007). In particular, for major development sites not benefitting from full permission, the Council can only include them within its five-year land supply if there is 'clear evidence' that housing completions will begin on site within five years.

The information sought below is necessary for the Councils to make an effective judgement as to whether the site in question is deliverable. Therefore, please provide as much detail as possible when responding to the questions. Absent this, the Councils may not be able to conclude the site in question is deliverable. Not all of the questions will be relevant for your site – for example if development has already commenced – but please try to complete as fully as you can.

Site Planning Status (completed by the Council):

- Allocation reference: [INSERT]
- Outline Planning Permission reference: [INSERT]
- Reserved Matters reference: [INSERT]
- Full Planning Permission reference: [INSERT]
- Brownfield Register reference: [INSERT]
- Permission in Principle reference: [INSERT]
- No Planning Status/Other (please explain): [INSERT]
- 2. What progress is being made towards the submission of application(s) (i.e. Outline & <u>RM or Full applications) required to be granted before development may lawfully</u> <u>commence?</u>

[<mark>INSERT</mark>]

(please include any pre-application references, anticipated dates of submission for future applications and justification for why the date anticipated is realistic) 3. <u>What progress is being made on site assessment work and the discharge of</u> <u>conditions required for an application submission and / or before development may</u> <u>lawfully commence?</u>

[<mark>INSERT</mark>]

(please also provide details of relevant pre-commencement conditions that have been discharged – including references – and which pre-commencement conditions still need to be discharged)

4. <u>Please provide details of any house builder(s) secured to develop the site:</u>

[<mark>INSERT</mark>]

a. What is their track record of building and selling in the local market?

[<mark>INSERT</mark>]

b. <u>If no house builder is yet in place, what progress has been made and when</u> will one be contracted to build out the site?

[<mark>INSERT</mark>]

5. <u>Please provide the delivery intentions and anticipated start and build-out rates (from</u> <u>1st April to 31st March of each year):</u>

20/21	21/22	22/23	23/24	24/25	5-year period delivery
XX	XX	XX	XX X	XX	XX

25/26	26/27	27/28	28/29	29/30	30/31	31/32	32/33	33+
XX	XX	XX	XX	<mark>XX</mark>	<mark>XX</mark>	<mark>XX</mark>	<mark>XX</mark>	XX

(if the site is expected to deliver both within and beyond the five-year period – please detail the expected delivery beyond 1st April 2025 if known as well. This will support the Council's local plan trajectory which is also being prepared)

In support of the above trajectory, please also provide the following information:

a. <u>When will construction on site likely begin (i.e. opening up works, not when</u> <u>the first house is delivered)?</u>

[<mark>INSERT</mark>]

b. <u>When is the first house anticipated to be completed?</u>

c. If relevant, is there a phasing plan for the site?

[<mark>INSERT</mark>]

(If there is please provide basic details including when each phase is likely to start/complete and how many homes in each phase)

d. How many outlets are likely to be delivering from the site and/or phase?

[<mark>INSERT</mark>]

e. <u>What level of affordable housing is to be delivered on the site and when are these likely to be delivered? Has a Registered Provider been selected?</u>

[<mark>INSERT</mark>]

f. <u>Please summarise why there is a realistic prospect of achieving the rate of build out assumed for the site.</u>

[<mark>INSERT</mark>]

g. If the site is already under-construction and you estimate a higher build rate than has been achieved on the site in the most recent years, please explain why this increase is realistic.

[<mark>INSERT</mark>]

- 6. <u>What are the key risks to achieving the trajectory identified above and how are you</u> <u>mitigating against these risks? In particular:</u>
 - a. <u>Has a S106 been agreed with the Council for this site? If not when do you anticipate one to be agreed?</u>

[<mark>INSERT</mark>]

b. <u>Is the development viable as approved / allocated, or do you anticipate</u> <u>amendments will need to be made?</u>

[<mark>INSERT</mark>]

c. Is the site available for development now?

[<mark>INSERT</mark>]

d. <u>Are there site ownership, access or other legal constraints that could affect</u> <u>the commencement of development? (i.e. ransom strips, land assembly</u> <u>issues etc).</u>

e. <u>What (if any) infrastructure provision is necessary to support / enable the</u> <u>development to commence and is there funding in place to deliver it?</u>

[<mark>INSERT</mark>]

(if the development is reliant on or has secured any grant funding for relevant supporting infrastructure please provide details of this here)

f. What could be the impact of the COVID-19 pandemic be on the delivery of this site or achievement of the build out rate? How are you mitigating against any risks?

[<mark>INSERT</mark>]

g. <u>Are there any other key risks to the delivery of this site not covered above and how will they be mitigated?</u>

Signed on behalf of [insert name of developer/site promoter]	
Name	
Position	
Date	

Appendix 4 Lead-in Time Analysis (Babergh & Mid-Suffolk)

Local Lead-in Time Analysis

The following provides a review of past lead-in times considering 50 sites (major development) in both Babergh and Mid-Suffolk districts. For this exercise, the developments have been split by the size of the sites (above and below 100 units) and have measured two lead-in times:

- **Lead-in Time (1):** From the date of validation of the first permission (i.e. outline or full planning permission) to the first completion; and
- **Lead-in Time (2):** From the date of approval of the detailed permission (i.e. reserved matters or full planning permission) to the first completion.

Local analysis: sites 100-499 units

PP Ref.	District	Units	РР Туре	Submission of 1 st App	Approval of 1 st Detailed PP	First Comp	Lead-in (1)	Lead-in (2)
B/14/00804/FUL	Babergh	166	FULL	19/06/14	15/02/16	31/05/18	4.0	2.3
B/12/01198/OUT	Babergh	100	OUT	10/02/12	16/03/15	31/03/19	7.1	4.0
B/13/00113/OUT	Babergh	112	OUT	25/01/13	15/10/15	23/11/16	3.8	1.1
DC/19/04650/RES DC/17/04052/OUT	Babergh	130	OUT	04/08/17	13/06/18	05/03/20	2.6	1.7
M/2986/15/OUT	Mid Suffolk	130	Ουτ	21/08/15	14/07/17	18/02/19	3.5	1.6
M/0846/13/OUT	Mid Suffolk	190	OUT	26/03/13	02/06/16	12/01/17	3.8	0.6
M/3310/14/FUL*	Mid Suffolk	276	FULL	17/05/08	17/06/15	03/01/16	7.7	0.5
M/3153/14/FUL	Mid Suffolk	266	FULL	10/01/14	14/12/15	19/01/18	4.0	2.1
M/2722/13/FUL	Mid Suffolk	215	FULL	16/09/13	17/04/15	11/11/15	2.2	0.6
M/4455/16/FUL	Mid Suffolk	300	FULL	22/11/16	17/08/18	18/03/20	3.3	1.6
DC/18/03547/RES M/4963/16/OUT	Mid Suffolk	248	OUT	05/01/17	05/07/18	11/11/19	2.9	1.4
DC/18/01376/RES DC/5010/16/OUT	Mid Suffolk	175	OUT	17/12/16	01/11/17	14/02/20	3.2	2.3
DC/17/02232/FUL	Mid Suffolk	129	FULL	20/05/17	09/07/18	09/03/20	2.8	1.7
Average				<u>.</u>			3.9	1.7
Median							3.5	1.6

Local Lead-in Time Analysis: Sites 100-499 units

Source: Babergh District Council / Mid-Suffolk District Council / Lichfields Analysis *Following the consultation, the lead-in time for this site was updated.

Local analysis: sites less than 100 units

PP Ref	District	Units	PP	Submission	Approval	First Comp	Lead-in	Lead-in
			Туре	of 1 st App	of 1 st		(1)	(2)
					Detailed PP			
B/14/00499	Babergh	55	FULL	16/04/14	22/02/16	26/10/17	3.5	1.7
B/15/01043/FUL	Babergh	44	FULL	08/06/15	23/03/16	11/09/17	2.3	1.7
	_							
B/13/00917	Babergh	43	OUT	08/05/13	18/12/17	31/01/19	5.7	1.1
B/2178/14/FUL	Babergh	34	FULL	07/08/14	24/03/15	23/03/16	1.6	1.0
B/14/01288/FUL	Babergh	78	FULL	10/03/13	28/07/15	15/09/17	4.5	2.1
DC/17/05332/FUL	Babergh	51	FULL	21/10/17	29/06/18	03/03/20	2.4	1.7
DC/19/02020/RES					47/05/40	20/04/20		4 7
DC/18/00306/OUT	Babergh	10	OUT	19/01/18	17/05/18	29/01/20	2.0	1.7
DC/18/04309/RES	Dohorah	22	OUT	12/01/10	10/04/10	12/09/10	1.6	1.2
DC/18/00200/OUT	Babergh	32	OUT	13/01/18	18/04/18	12/08/19	1.6	1.3
B/16/00760/FUL	Babergh	65	FULL	06/08/16	15/08/17	12/08/19	3.0	2.0
DC/18/04812/FUL	Babergh	21	FULL	05/11/18	15/11/19	23/03/20	1.4	0.4
DC/19/03185/RES	Dohorah	25	OUT	27/06/17	00/11/17	06/01/20	2 5	2.2
DC/17/03100/OUT	Babergh		OUT	27/06/17	08/11/17	06/01/20	2.5	2.2
B /16/01038/FUL	Babergh	10	FULL	22/07/16	16/11/17	08/04/19	2.7	1.4
B /14/01375/FUL	Babergh	20	FULL	27/10/14	08/04/16	05/04/19	4.4	3.0
B /03/00074/FUL	Babergh	12	FULL	15/01/03	21/10/03	14/08/19	16.6	15.8
B /17/00950/FUL	Babergh	34	FULL	27/04/17	20/04/18	17/02/20	2.8	1.8
DC/18/02513/RES		10		0.4/05/47	00/11/17			
(B/17/01023/OUT)	Babergh	19	OUT	04/05/17	22/11/17	11/12/19	2.6	2.1
	Mid	75		22/04/45	00/07/40	12/05/145		0.1
M /1492/15/FUL	Suffolk	75	FULL	23/04/15	06/07/16	12/06/16	1.1	0.1
M /0210/15/FUL	Mid Suffolk	23	FULL	20/01/15	24/11/15	21/02/17	2.1	1.2
WI /0210/13/FOL	Mid	25	FULL	20/01/13	24/11/13	21/02/17	2.1	1.2
M/0669/08/OUT	Suffolk	23	OUT	02/01/08	09/05/13	27/10/14	6.8	1.5
	Mid	25	001	02/01/00	05/05/15	27/10/14	0.0	1.5
M /0254/15/OUT	Suffolk	56	OUT	22/01/15	13/10/16	15/12/17	2.9	1.2
	Mid							
M/2910/11/FUL	Suffolk	90	FULL	30/08/11	13/12/12	19/04/13	1.6	0.4
	Mid							
M /0958/16/FUL	Suffolk	22	FULL	23/02/16	28/09/16	02/02/17	0.9	0.3
	Mid							
M/1662/14/FUL	Suffolk	27	FULL	23/05/14	29/07/15	04/04/18	3.9	2.7
	Mid							
M/2742/14/FUL	Suffolk	62	FULL	26/08/14	26/03/15	18/11/16	2.2	1.6
	Mid							
M/3112/15/OUT	Suffolk	75	OUT	27/08/15	07/11/17	17/07/18	2.9	0.7
	Mid			00/00/115	00/00/11 -	0.44045		
M/0683/15/FUL	Suffolk	25	FULL	20/02/15	29/02/16	24/10/18	3.7	2.7
	Mid	70		25/04/42	20/12/12	21/02/15	2.2	1.2
M/1850/13/FUL	Suffolk	70	FULL	25/01/13	20/12/13	31/03/15	2.2	1.3
M/2279/13/FUL	Mid	14	FULL	19/08/13	14/11/13	14/05/15	1.7	1.5

Local Lead-in Time Analysis: Sites less than 100 units

PP Ref	District	Units	РР Туре	Submission of 1 st App	Approval of 1 st Detailed PP	First Comp	Lead-in (1)	Lead-in (2)
	Suffolk							
M/1008/11/FUL	Mid Suffolk	17	FULL	18/03/11	23/06/14	04/01/18	6.8	3.5
M/2792/13/FUL	Mid Suffolk	60	FULL	20/09/13	16/12/13	28/09/15	2.0	1.8
DC/19/01602/RES DC/5070/16/OUT	Mid Suffolk	87	OUT	23/12/16	16/10/19	21/10/19	2.8	0.0
M/2112/16/FUL	Mid Suffolk	49	FULL	25/05/16	11/09/17	03/12/19	3.5	2.2
DC/19/03729/RES DC/18/02050/OUT	Mid Suffolk	28	OUT	19/05/18	23/10/19	13/11/19	1.5	0.1
M/4714/16/FUL	Mid Suffolk	28	FULL	18/11/16	01/11/17	14/02/20	3.2	2.3
M/2982/15/FUL	Mid Suffolk	19	FULL	27/08/16	08/04/16	01/04/19	2.6	3.0
M/2028/15/FUL	Mid Suffolk	14	FULL	23/06/15	28/09/18	18/06/19	4.0	0.7
M/2452/14/FUL	Mid Suffolk	11	FULL	08/08/14	01/04/16	28/05/19	4.8	3.2
Average							3.3	2.0
Median							2.7	1.6

Source: Babergh District Council / Mid-Suffolk District Council / Lichfields Analysis

Summary of Local Findings

Local Lead-in Time Analysis Summary

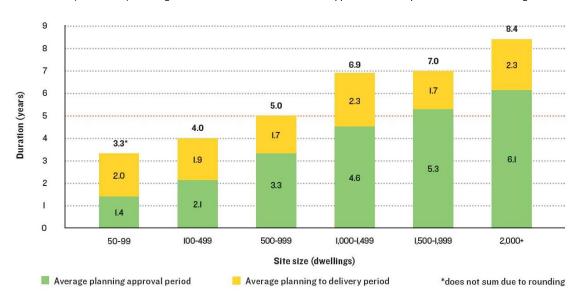
Site Size	Lead-in	Time (1)	Lead-in	Time (2)	Sample Size
	Average Median		Average	Median	
10-99 dwellings	3.3 years	2.7 years	2.0 years	1.6 years	13
100-499 dwellings	3.9 years 3.5 years		1.7 years 1.6 years		37

Source: Babergh District Council / Mid-Suffolk District Council / Lichfields Analysis

National Lead-in Time Evidence: Start to Finish (2nd Edition)

6.14

'Start to Finish' (2nd Edition) is a report published by Lichfields in February 2020. It reviews the factors affecting the build-out rates of large sites including the lead-in times. The below graph (extracted from Start to Finish) details the average lead-in times for both the period from validation of the first application to first completion and from approval of the first detailed permission to first completion.



Start to Finish (2nd Edition) – Average timeframes from validation of first application to completion of the first dwelling

- 6.15 Comparing the local data with the national data in 'Start to Finish' it would appear sites in the districts have lead-in times that are similar. In respect of sites under 100 dwellings (or in the case of Start to Finish 50-99) the average lead-in times are identical. For sites 100 to 499 in size, the local evidence suggests a lower lead-in time of 3.3 years compared to 4.0 years in 'Start to Finish'. However, this is likely explained by the fact that the largest site reviewed locally is 300 dwellings.
- 6.16 In lieu of local data, 'Start to Finish' is considered to provide robust lead-in time assumptions for larger sites. This is considered robust on account of how well 'Start to Finish' aligns with data for smaller sites and given the research reviews 97 large sites (above 500 units) in size; while locally there is not sufficient data on such large sites to come to a robust conclusion.

Source: Lichfields 2020

Appendix 5 Build-Out Rate Analysis (Babergh & Mid-Suffolk)

Local Build Rate Analysis

The following detail a review of the past delivery rates from 33 sites (major development) in both Babergh and Mid-Suffolk districts. For this exercise, we have split up the developments by the size of the sites in to three categories and only reviewed sites that are at least 50% complete. This is to average out earlier years following commencement where delivery is likely to be less. The median build rates are also shown which accounts for extremes in the data set.

Local analysis: sites 100-499 units

PP Ref.	District	РР Туре	Units Permitted	Units Completed	Start to Last Completion (Years)	Dwellings Per Annum (Average)	% of Units Per Annum	
M/3310/14/FUL	Mid Suffolk	FULL	437	433	8.52	50.8	12%	
M/3153/14/FUL*	Mid Suffolk	FULL	266	77	2.17	35.5	13%	
DC/18/01679/RES	Mid Suffolk	FULL	240	30	1.31	22.8	10%	
M/2722/13/FUL	Mid Suffolk	FULL	215	194	4.23	45.8	21%	
M/3918/15/RES	Mid Suffolk	FULL	190	95	3.13	30.3	16%	
B/14/00804/FUL	Babergh	FULL	166	134	4.99	26.9	16%	
B/15/00993/FUL	Babergh	FULL	145	14	0.96	14.5	10%	
M/0156/17/RES	Mid Suffolk	FULL	130	70	1.97	35.6 32.8	27% 16%	
Average Median	Average Median							

Local Build Rate Analysis: sites 100-499 units

Source: Babergh District Council / Mid-Suffolk District Council / Lichfields Analysis *As part of the consultation, it was raised that this site in fact only delivered 77 units with a start date of 'February 2017'. We have assumed completions started on 01/02/17 for the data. This is 2.17 years from the base date of this 5YHLS position. This results in an average build rate of 35.5 dpa.

Local analysis: sites 50 – 99 units

Local Build Rate Analysis: sites 50-99 units

PP Ref.	District	РР Туре	Units Permitted	Units Completed	Start to Last Completion (Years)	Dwellings Per Annum (Average)	% of Units Per Annum
	Mid						
M /1709/16/FUL	Suffolk	FULL	89	89	2.47	36.1	41%
B /14/01288/FUL	Babergh	FULL	78	78	2.22	35.1	45%
B /16/01581/RES	Babergh	FULL	77	38	2.51	15.1	20%
M /1492/15/FUL	Mid Suffolk	FULL	75	67	3.34	20.1	27%
DC/17/02755/RES	Mid Suffolk	FULL	75	66	1.98	33.4	44%
DC/18/00097/RES	Mid Suffolk	FULL	66	44	1.43	30.8	47%
M /2211/16/RES	Mid Suffolk	FULL	56	56	2.54	22.1	39%
B /16/01192/FUL	Babergh	FULL	55	55	1.43	38.4	70%
Average						28.9	42%
Median						32.1	43%

Source: Babergh District Council / Mid-Suffolk District Council / Lichfields Analysis

Local analysis: sites 10 – 49 units

Local Build Rate Analysis: sites 10-49 units

PP Ref.	District	РР Туре	Units Permitted	Units Completed	Start to Last Completion (Years)	Dwellings Per Annum (Average)	% of Units Per Annum
B /15/01043/FUL	Babergh	FULL	48	48	1.39	34.4	72%
B /16/01216/RES	Babergh	FULL	30	17	0.84	20.1	67%
B /13/01238/FUL	Babergh	FULL	29	29	2.44	11.9	41%
M /1662/14/FUL	Mid Suffolk	FULL	27	27	2.91	9.3	34%
M /0683/15/	Mid Suffolk	FULL	25	25	2.21	11.3	45%
B /14/01259/FUL	Babergh	FULL	25	25	2.00	12.5	50%
DC/17/06289/FUL	Babergh	FULL	24	18	1.76	10.2	43%
M /0210/15/FUL	Mid Suffolk	FULL	23	23	1.81	12.7	55%
M /0958/16/FUL	Mid Suffolk	FULL	22	22	1.12	19.6	89%
B/16/00817/RES	Babergh	FULL	22	22	1.00	22.0	100%
M /4195/15/FUL	Mid Suffolk	FULL	21	16	2.64	6.1	29%
M /2982/15/FUL	Mid Suffolk	FULL	19	19	1.00	19.0	100%
B /14/01600/FUL	Babergh	FULL	15	15	0.99	15.2	101%
DC/17/04375/FUL	Mid	FULL	12	11	1.74	6.3	53%

	Suffolk								
B /15/00490/FUL	Babergh	FULL	12	12	0.87	13.8	115%		
	Mid								
DC/17/06283/RES	Suffolk	FULL	10	10	1.26	7.9	79%		
Average	14.1	67%							
Median	Median								

Source: Babergh District Council / Mid-Suffolk District Council / Lichfields Analysis

Summary of Local Findings

Local Build Rate Analysis Summary

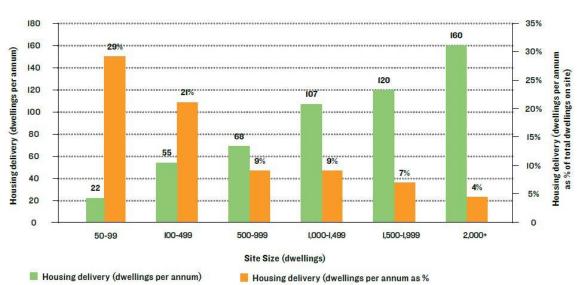
Site Size	Build Rate Averages	Build Rate Medians	Sample Size
10-49 dwellings	14.1 dpa	12.5 dpa	8
50-99 dwellings	28.9 dpa	32.1 dpa	17
100-499 dwellings	32.8 dpa	32.9 dpa	8

Source: Babergh District Council / Mid-Suffolk District Council / Lichfields Analysis

National Lead-in Time Evidence: Start to Finish (2nd Edition)

6.17

'Start to Finish' (2nd Edition) is a report published by Lichfields in February 2020. It reviews the factors affecting the build-out rates of large sites including the lead-in times. Figure 6.3 below details the average build rates for varying site sizes. Figure 6.4 also shows the variation the across the Start to Finish data; including the minimum, mean, median and maximum build rates by site size.



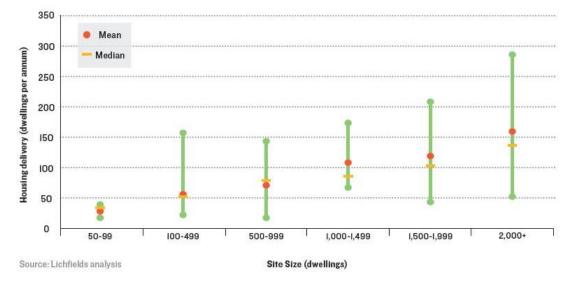
of total dwellings on site)

Figure 6.3 Start to Finish (2nd Edition) – Build our rate by size of site (dpa)

Source: Lichfields analysis

Source: Lichfields 2020

Figure 6.4 Start to Finish (2nd Edition) - National Build Rate Analysis: Data variation including minimum, mean, median, and maximum build-out rates by size of site (dpa)



Source: Lichfields 2020

6.18

Assessing the local data alongside the national data in 'Start to Finish' again it would appear sites in the districts deliver at comparable rates. In lieu of local data, 'Start to Finish' provides robust average build rates for larger sites. Also akin to 'Start to Finish' the Council's median rates are generally below that of the arithmetic mean.

Appendix 6 Proforma Returns

Ref. BP1

Babergh and Mid Suffolk District Councils: Site Deliverability Proforma / Site Questions (2020) – CATEGORY B SITES

Site Address:

Land North and South of Poplar Lane, Sproughton

Developer/Site Promoter:

Taylor Wimpey East Anglia

Purpose of this proforma:

This proforma has been prepared in order to gather relevant site-specific evidence to allow Babergh and Mid Suffolk District Councils to determine the deliverability of the site in question. The questions below have been tailored to address the deliverability factors cited in Annex 2 of the revised National Planning Policy Framework (2019) and the National Planning Policy Guidance (ID: 68-007). In particular, for major development sites not benefitting from full permission, the Council can only include them within its five-year land supply if there is 'clear evidence' that housing completions will begin on site within five years.

The information sought below is necessary for the Councils to make an effective judgement as to whether the site in question is deliverable. Therefore, please provide as much detail as possible when responding to the questions. Absent this, the Councils may not be able to conclude the site in question is deliverable. Not all of the questions will be relevant for your site – for example if development has already commenced – but please try to complete as fully as you can.

1. <u>Site Planning Status:</u>

- Planning Permission reference: B/15/00993
- Reserved Matters reference: DC/20/01058

The development relates to a permission granted in "hybrid": 475 no. dwellings granted but with full details provided for 145 no. of them (i.e. 330 no. left in outline, with matters reserved).

As 2. below, a reserved matters application (with accompanying details for the discharge of certain conditions) for 305 no. dwellings (the 2nd and final phase of the residential element of the permission) has been submitted and is expected to be determined in June 2020.

Development on the 1st phase – under the full part of the planning permission – was commenced on in the autumn of 2019.

2. What progress is being made towards the submission of application(s) (i.e. Outline & <u>RM or Full applications) required to be granted before development may lawfully</u> <u>commence?</u>

Taylor Wimpey has submitted a 305 dwelling RMA for the balance of the site to BMSDC which has an agreed EOT dated 03/07/20. At the time of writing I am minded that Officers have written a report recommending Approval for the scheme.

3. <u>What progress is being made on site assessment work and the discharge of</u> <u>conditions required for an application submission and / or before development may</u> <u>lawfully commence?</u>

As part of the RMA submission for the 305 dwellings, we have also submitted a number of Pre Commencement Condition documents.

4. <u>Please provide details of any house builder(s) secured to develop the site:</u>

Taylor Wimpey

a. What is their track record of building and selling in the local market?

Taylor Wimpey have consistently delivered a vast volume of new build homes in BMSDC and are regarded as one of the 'heavy lifters' contributing to BMSDC's housing delivery

b. <u>If no house builder is yet in place, what progress has been made and when</u> will one be contracted to build out the site?

N/A

5. <u>Please provide the delivery intentions and anticipated start and build-out rates (from</u> <u>1st April to 31st March of each year):</u>

20/21	21/22	22/23	23/24	24/25	5-year period delivery
42	42	55	62	62	263

25/26	26/27	27/28	28/29	29/30	30/31	31/32	32/33	33+

(if the site is expected to deliver both within and beyond the five-year period – please detail the expected delivery beyond 1st April 2025 if known as well. This will support the Council's local plan trajectory which is also being prepared)

In support of the above trajectory, please also provide the following information:

a. <u>When will construction on site likely begin (i.e. opening up works, not when</u> <u>the first house is delivered)?</u> Phase 1a is underway Phase 1b - June 2021

b. When is the first house anticipated to be completed?

Phase 1b - May 2022

c. If relevant, is there a phasing plan for the site?

N/A (Phase 1b is the 'balance of site' that was only approved as an Outline when the original hybrid application was approved (145 in detail).

(If there is please provide basic details including when each phase is likely to start/complete and how many homes in each phase)

d. How many outlets are likely to be delivering from the site and/or phase?

One

e. <u>What level of affordable housing is to be delivered on the site and when are these likely to be delivered? Has a Registered Provider been selected?</u>

10% as part of delivery within the site with private sales.

f. <u>Please summarise why there is a realistic prospect of achieving the rate of build out assumed for the site.</u>

Taylor Wimpey is very mindful of the market and see's no reason why the deliver rates we are looking to achieve wont be.

g. If the site is already under-construction and you estimate a higher build rate than has been achieved on the site in the most recent years, please explain why this increase is realistic.

We are on site, but as previously high-lighted, we see the next two years as a potential drop in sales, in view of a recovery in 2022

6. <u>What are the key risks to achieving the trajectory identified above and how are you</u> <u>mitigating against these risks? In particular:</u>

a. <u>Has a S106 been agreed with the Council for this site? If not when do you</u> <u>anticipate one to be agreed?</u>

Yes

b. <u>Is the development viable as approved / allocated, or do you anticipate</u> <u>amendments will need to be made?</u> Yes

c. Is the site available for development now?

Yes

d. <u>Are there site ownership, access or other legal constraints that could affect</u> <u>the commencement of development? (i.e. ransom strips, land assembly</u> <u>issues etc).</u>

No

e. <u>What (if any) infrastructure provision is necessary to support / enable the</u> <u>development to commence and is there funding in place to deliver it?</u>

Completed

(if the development is reliant on or has secured any grant funding for relevant supporting infrastructure please provide details of this here)

f. <u>What could be the impact of the COVID-19 pandemic be on the delivery of</u> <u>this site or achievement of the build out rate? How are you mitigating against</u> <u>any risks?</u>

Our revised number reflect our perceived 'risk'.

g. <u>Are there any other key risks to the delivery of this site not covered above and how will they be mitigated?</u>

No

Signed on behalf of <i>Taylor Wimpey</i>	
Name Andrew Wright	
Position Design and Planning Manager	
Date 01/07/20	

Ref. BP2

Babergh and Mid Suffolk District Councils: Site Deliverability Proforma / Site Questions (2020) – CATEGORY B SITES

Land East of Little Tufts, Capel St Mary

Developer/Site Promoter:

Persimmon Homes

Purpose of this proforma:

This proforma has been prepared in order to gather relevant site-specific evidence to allow Babergh and Mid Suffolk District Councils to determine the deliverability of the site in question. The questions below have been tailored to address the deliverability factors cited in Annex 2 of the revised National Planning Policy Framework (2019) and the National Planning Policy Guidance (ID: 68-007). In particular, for major development sites not benefitting from full permission, the Council can only include them within its five-year land supply if there is 'clear evidence' that housing completions will begin on site within five years.

The information sought below is necessary for the Councils to make an effective judgement as to whether the site in question is deliverable. Therefore, please provide as much detail as possible when responding to the questions. Absent this, the Councils may not be able to conclude the site in question is deliverable. Not all of the questions will be relevant for your site – for example if development has already commenced – but please try to complete as fully as you can.

1. <u>Site Planning Status:</u>

- Outline Planning Permission reference: DC/17/06318 approved 5th July 2017
- Reserved Matters reference: DC/19/02877 (awaiting determination)
- 2. What progress is being made towards the submission of application(s) (i.e. Outline & RM or Full applications) required to be granted before development may lawfully commence?

Two meetings took place with the LPA in 2018. Positive feedback was received on a revised layout and comments made at the pre-application meeting have been addressed. The reserved matters application was submitted on 14th June 2019. The proposals have been subject of amendments and following a deferral by the Planning Committee in February 2020 (it had been recommended for approval), further amendments have been made to address concerns made by members. The application will be presented to committee on 15th July 2020.

3. <u>What progress is being made on site assessment work and the discharge of</u> <u>conditions required for an application submission and / or before development may</u> <u>lawfully commence?</u>

The following details have been submitted concurrently with the reserved matters:-

- Surface Water Drainage a strategy has been prepared and this will now progress to the detailed scheme
- Surface water details of implementation, maintenance and management

The details required for the discharge of conditions on the outline permission (and any on the reserved matters if necessary) would be submitted and discharged to allow a start on site in October 2020.

The following conditions will require to be discharged prior to commencement of works:-

- Archaeology an archaeology desk based assessment was carried out for the outline application and a WSI has been prepared and agreed with Suffolk County Council. Trenching work has already taken place and mitigation works have been established
- Construction Surface Water Management Plan
- Details of estate roads
- Provision of parking and turning
- Storage of refuse/recycling
- Photographic condition survey of highways fronting and near to the site
- Construction Management Plan
- Hard and soft landscaping
- 4. <u>Please provide details of any house builder(s) secured to develop the site:</u>

Persimmon Homes.

a. What is their track record of building and selling in the local market?

Excellent.

b. <u>If no house builder is yet in place, what progress has been made and when</u> will one be contracted to build out the site?

n/a

5. <u>Please provide the delivery intentions and anticipated start and build-out rates (from</u> <u>1st April to 31st March of each year):</u>

20/21	21/22	22/23	23/24	24/25	5-year period delivery
5	60	35	XX	XX	XX

25/26	26/27	27/28	28/29	29/30	30/31	31/32	32/33	33+
XX	XX							

(if the site is expected to deliver both within and beyond the five-year period – please detail the expected delivery beyond 1st April 2025 if known as well. This will support the Council's local plan trajectory which is also being prepared)

In support of the above trajectory, please also provide the following information:

a. <u>When will construction on site likely begin (i.e. opening up works, not when</u> <u>the first house is delivered)?</u>

October 2020

b. When is the first house anticipated to be completed?

March 2021

c. If relevant, is there a phasing plan for the site?

The development will be built out in one phase

d. How many outlets are likely to be delivering from the site and/or phase?

One.

e. <u>What level of affordable housing is to be delivered on the site and when are these likely to be delivered? Has a Registered Provider been selected?</u>

Policy Compliant 35%. RP not yet assigned.

f. <u>Please summarise why there is a realistic prospect of achieving the rate of build out assumed for the site.</u>

There are no viability issues with the site and no major constraints that would stall development. Unless there is a significant change in the housing market, viability will not affect Persimmon's ability to deliver housing within 5 years. The Covid-19 pandemic has not had a detrimental impact on sales thus far.

g. If the site is already under-construction and you estimate a higher build rate than has been achieved on the site in the most recent years, please explain why this increase is realistic.

n/a

- 6. <u>What are the key risks to achieving the trajectory identified above and how are you</u> <u>mitigating against these risks? In particular:</u>
 - a. <u>Has a S106 been agreed with the Council for this site? If not when do you</u> <u>anticipate one to be agreed?</u>

A s106 has been secured as part of the outline application.

b. <u>Is the development viable as approved / allocated, or do you anticipate</u> <u>amendments will need to be made?</u>

There are no viability issues on this site. The s106 requirements have been established at the outline planning stage and 35% affordable housing is provided in line with Babergh District Council's policies. Unless there is a significant change in the housing market, viability will not affect Persimmon's ability to deliver housing within 5 years.

c. Is the site available for development now?

Yes - Pending completion of the archaeology works and final contractual issues with the landowner.

d. <u>Are there site ownership, access or other legal constraints that could affect</u> <u>the commencement of development? (i.e. ransom strips, land assembly</u> <u>issues etc).</u>

No

e. <u>What (if any) infrastructure provision is necessary to support / enable the</u> <u>development to commence and is there funding in place to deliver it?</u>

There are no significant infrastructure requirements associated with this site.

f. <u>What could be the impact of the COVID-19 pandemic be on the delivery of</u> <u>this site or achievement of the build out rate? How are you mitigating against</u> <u>any risks?</u>

Unless there is a significant change in the housing market as a result of the Covid-19 pandemic which results in a significant downturn in the economy this will not affect Persimmon's ability to deliver housing within 5 years. It is difficult to assess what impact may arise at this stage.

g. <u>Are there any other key risks to the delivery of this site not covered above and how will they be mitigated?</u>

No.

Signed on behalf of Persimmon Homes (Suffolk) Ltd	SNSHan
Name	Stuart McAdam
Position	Planning Manager
Date	2.07.20

Ref. BP3

Babergh and Mid Suffolk District Councils: Site Deliverability Proforma / Site Questions (2020) – CATEGORY A SITES

Site Address:

Land South of Brooklands Road, Brantham

Developer/Site Promoter:

Taylor Wimpey East Anglia

Purpose of this proforma:

This proforma has been prepared in order to gather relevant site-specific evidence to allow Babergh and Mid Suffolk District Councils to prepare the Councils' respective five-year housing land supply positions. In accordance with policy and guidance major sites benefitting from a detailed permission (i.e. reserved matters or full permission) are presumed deliverable. Unless otherwise stated we will presume your site is indeed deliverable.

However, in light of the COVID-19 pandemic, we are seeking the below information to confirm delivery rates and gauge the impact on the delivery of sites expected to deliver both within and beyond the five-year period.

- 1. <u>Site Planning Status:</u>
 - Outline Planning Permission reference: B/15/00263
 - Reserved Matters reference: DC/19/00881
 - Development commenced on May 2020
- 2. <u>Please provide the delivery intentions and anticipated start and build-out rates (from</u> <u>1st April to 31st March of each year):</u>

20/21	21/22	22/23	23/24	24/25	5-year period delivery
00	22	48	48	48	202

25/26	26/27	27/28	28/29	29/30	30/31	31/32	32/33	33+

(please also provide the expected delivery beyond 1st April 2025 if known. This will support the Council's local plan trajectory which is being prepared alongside the 5YHLS report)

3. <u>What impact, if any, has the COVID-19 pandemic had on the number of dwellings to be completed within the next five years on this site?</u>

Taylor Wimpey has experienced delays in getting on site due to delaying in Infrastructure works being concluded. We believe there will be an impact on delivery in 2020/21 and 2021/22 but there after hope to see a more normal delivery of 48 dwellings per annum there after.

4. In support of the above trajectory, please provide a brief justification for the assumed build rates with referce to factors such as the number of outlets, affordable housing, and market trends:

Taylor Wimpey believes that the housing market will be supportive of our projections in 2022 and beyond as we move away from the immediate impacts felt by Covid-19

Signed on behalf of <i>Taylor Wimpey</i>	
Name Andrew Wright	
Position Design and Planning Manager	
Date 01.07.20	

Ref. BP4

Babergh and Mid Suffolk District Councils: Site Deliverability Proforma / Site Questions (2020) – CATEGORY B SITES

[Chilton Woods, Sudbury]

Developer/Site Promoter:

[Taylor Wimpey East London]

Purpose of this proforma:

This proforma has been prepared in order to gather relevant site-specific evidence to allow Babergh and Mid Suffolk District Councils to determine the deliverability of the site in question. The questions below have been tailored to address the deliverability factors cited in Annex 2 of the revised National Planning Policy Framework (2019) and the National Planning Policy Guidance (ID: 68-007). In particular, for major development sites not benefitting from full permission, the Council can only include them within its five-year land supply if there is 'clear evidence' that housing completions will begin on site within five years.

The information sought below is necessary for the Councils to make an effective judgement as to whether the site in question is deliverable. Therefore, please provide as much detail as possible when responding to the questions. Absent this, the Councils may not be able to conclude the site in question is deliverable. Not all of the questions will be relevant for your site – for example if development has already commenced – but please try to complete as fully as you can.

- 1. <u>Site Planning Status (completed by the Council):</u>
 - Allocation reference: [INSERT]
 - Outline Planning Permission reference: [INSERT]
 - Reserved Matters reference: [INSERT]
 - Full Planning Permission reference: [INSERT]
 - Brownfield Register reference: [INSERT]
 - Permission in Principle reference: [INSERT]
 - No Planning Status/Other (please explain): [INSERT]
- 2. What progress is being made towards the submission of application(s) (i.e. Outline & RM or Full applications) required to be granted before development may lawfully commence?

[Signed PPA with Babergh DC. Targeting first phase Reserved Matters Submission w/c 14th December.]

(please include any pre-application references, anticipated dates of submission for future applications and justification for why the date anticipated is realistic)

3. <u>What progress is being made on site assessment work and the discharge of</u> <u>conditions required for an application submission and / or before development may</u> <u>lawfully commence?</u>

[Many Site Assessments have been undertaken in relation to the Outline application though updated works are presently ongoing]

(please also provide details of relevant pre-commencement conditions that have been discharged – including references – and which pre-commencement conditions still need to be discharged)

4. <u>Please provide details of any house builder(s) secured to develop the site:</u>

Taylor Wimpey East London will be the developer]

a. What is their track record of building and selling in the local market?

[Excellent Group Experience]

b. <u>If no house builder is yet in place, what progress has been made and when</u> will one be contracted to build out the site?

[n/a]

5. <u>Please provide the delivery intentions and anticipated start and build-out rates (from</u> <u>1st April to 31st March of each year):</u>

20/21	21/22	22/23	23/24	24/25	5-year period delivery
XX X	<mark>35</mark>	<mark>140</mark>	<mark>130</mark>	<mark>130</mark>	<mark>435</mark>

25/26	26/27	27/28	28/29	29/30	30/31	31/32	32/33	33+
<mark>150</mark>	<mark>150</mark>	<mark>150</mark>	<mark>150</mark>	<mark>115</mark>	<mark>XX</mark>	<mark>XX</mark>	<mark>XX</mark>	<mark>XX</mark>

(if the site is expected to deliver both within and beyond the five-year period – please detail the expected delivery beyond 1st April 2025 if known as well. This will support the Council's local plan trajectory which is also being prepared)

In support of the above trajectory, please also provide the following information:

a. <u>When will construction on site likely begin (i.e. opening up works, not when</u> <u>the first house is delivered)?</u>

[June 2021]

b. When is the first house anticipated to be completed?

[December 2021]

c. If relevant, is there a phasing plan for the site?

[Yes – roughly 550 homes in 2 phases]

(If there is please provide basic details including when each phase is likely to start/complete and how many homes in each phase)

d. How many outlets are likely to be delivering from the site and/or phase?

[1]

e. <u>What level of affordable housing is to be delivered on the site and when are these likely to be delivered? Has a Registered Provider been selected?</u>

[Policy compliant AH – no Rp Appointed yet]

f. <u>Please summarise why there is a realistic prospect of achieving the rate of build out assumed for the site.</u>

[We will look to build out as fast as we can. The build ourt rates are our maximum capacity]

g. If the site is already under-construction and you estimate a higher build rate than has been achieved on the site in the most recent years, please explain why this increase is realistic.

[n/a]

- 6. <u>What are the key risks to achieving the trajectory identified above and how are you</u> <u>mitigating against these risks? In particular:</u>
 - a. <u>Has a S106 been agreed with the Council for this site? If not when do you</u> <u>anticipate one to be agreed?</u>

[Yes]

b. <u>Is the development viable as approved / allocated, or do you anticipate</u> <u>amendments will need to be made?</u>

[As approved]

c. Is the site available for development now?

[yes]

d. <u>Are there site ownership, access or other legal constraints that could affect</u> <u>the commencement of development? (i.e. ransom strips, land assembly</u> <u>issues etc).</u>

[no]

e. <u>What (if any) infrastructure provision is necessary to support / enable the</u> <u>development to commence and is there funding in place to deliver it?</u>

[infrastructure will be delivered]

(if the development is reliant on or has secured any grant funding for relevant supporting infrastructure please provide details of this here)

f. What could be the impact of the COVID-19 pandemic be on the delivery of this site or achievement of the build out rate? How are you mitigating against any risks?

[the build programme has slipped slightly but we anticipate by 2022 to be similar to pre-covid rates]

g. <u>Are there any other key risks to the delivery of this site not covered above and how will they be mitigated?</u>

{numerous but all covered in internal risk register which is monitored throughout project.]

Signed on behalf of [insert name of developer/site promoter]	Sam Caslin (DIGITAL)
Name	
Position	Planning Manager
Date	11 th August 2020

Ref. BP5

Mid-Suffolk & Babergh District Councils: Site Deliverability Proforma / Site Questions (2020) – CATEGORY B SITES

Site Address:

Land south east of Barrow Hill, Acton

Developer/Site Promoter:

Leith Planning Investments (Suffolk) Itd

Purpose of this proforma:

This proforma has been prepared in order to gather relevant site-specific evidence to allow Mid-Suffolk and Babergh District Councils to determine the deliverability of the site in question. The questions below have been tailored to address the deliverability factors cited in Annex 2 of the revised National Planning Policy Framework (2019) and the National Planning Policy Guidance (ID: 68-007). In particular, for major development sites not benefitting from full permission, the Council can only include them within its five-year land supply if there is 'clear evidence' that housing completions will begin on site within five years.

The information sought below is necessary for the Councils to make an effective judgement as to whether the site in question is deliverable. Therefore, please provide as much detail as possible when responding to the questions. Absent this, the Councils may not be able to conclude the site in question is deliverable. Not all of the questions will be relevant for your site – for example if development has already commenced – but please try to complete as fully as you can.

1. Site Planning Status (completed by the Council):

Allocation reference: [INSERT] Outline Planning Permission reference: DC/17/02751 Reserved Matters reference: [INSERT] Full Planning Permission reference: [INSERT] Brownfield Register reference: [INSERT] Permission in Principle reference: [INSERT] No Planning Status/Other (please explain): [INSERT]

2. What progress is being made towards the submission of application(s) (i.e. Outline & RM or Full applications) required to be granted before development may lawfully commence?

We would advise that we did have a purchaser lined up to exchange on the site in March 2020, however due to COVID-19 this was delayed. However, we now have a new purchaser ready, who has confirmed they intend to submit a Reserved Matters application as a matter of urgency (in a matter of weeks), therefore ensuring the consent remains valid and deliverable, the site remains developable and the approval will be implemented.

3. What progress is being made on site assessment work and the discharge of conditions required for an application submission and / or before development may lawfully commence?

We can confirm that condition 17 of the outline consent relating to details of the site access has already been discharged (application reference DC/18/01309). The development team required to support an application for reserved matters, have been instructed to proceed with an application.

4. Please provide details of any house builder(s) secured to develop the site:

We can confirm that negotiations remain ongoing with a number of potential housebuilders, including Bloor Homes, Vistry and Archerfield. However, a developer is currently in the legal process with Exchange and Completion expected within the next four weeks.

a) What is their track record of building and selling in the local market?

All parties have knowledge of the local housing market and have delivered sites within the district. The developer currently agreeing contracts is keen to progress with the reserved matters application.

b) If no house builder is yet in place, what progress has been made and when will one be contracted to build out the site?

We would draw attention to our response to question 2.

5. Please provide the delivery intentions and anticipated start and build-out rates (from 1st April to 31st March of each year):

20/21	21/22	22/23	23/24	24/25	5-year period delivery
0	40	30	30	0	100

In support of the above trajectory, please also provide the following information:

a. When will construction on site likely begin (i.e. opening up works, not when the first house is delivered)?

Subject to securing the reserved matters consent in the first quarter of 2021, works are likely to commence on site in Autumn 2021

b. When is the first house anticipated to be completed?

Second quarter 2021

- c. If relevant, is there a phasing plan for the site? If required, this will be addressed within the reserved matters application
- d. How many outlets are likely to be delivering from the site and/or phase?

e. What level of affordable housing is to be delivered on the site and when are these likely to be delivered? Has a Registered Provider been selected?

The developer has agreed a methodology with a Registered Provider and as per the outline consent and associated Section 106, 40% of the approved units will be for

affordable housing, (this figure therefore currently stands at 40 units subject to the approval of the reserved matters)

f. Please summarise why there is a realistic prospect of achieving the rate of build out assumed for the site.

The build out rates take account of the need to secure reserved matters approval and the discharge of planning conditions. The figures also take account of the fact that construction is expected to commence on site within 12 months securing higher delivery rates in 2021/2022. The developer will utilise a Modular Building methodology which will deliver a faster build rate. The manufacturing company has been notified and orders submitted in readiness for securing a reserved matters consent.

g. If the site is already under-construction and you estimate a higher build rate than has been achieved on the site in the most recent years, please explain why this increase is realistic.

N/A

6. What are the key risks to achieving the trajectory identified above and how are you mitigating against these risks? In particular:

a. Has a S106 been agreed with the Council for this site? If not when do you anticipate one to be agreed?

Yes. The outline planning permission was the subject of a Section 106 agreement.

b. Is the development viable as approved / allocated, or do you anticipate amendments will need to be made?

The development as approved at outline is understood to be viable.

c. Is the site available for development now?

Yes

d. Are there site ownership, access or other legal constraints that could affect the commencement of development? (i.e. ransom strips, land assembly issues etc).

The sale of the site to the developer is proceeding through the legal process with both parties in agreement. The developer will be purchasing the site by the end of September and their consultants have been instructed to simultaneously submit the Reserved Matters application.

e. What (if any) infrastructure provision is necessary to support / enable the development to commence and is there funding in place to deliver it?

This will be addressed as part of the reserved matters application, however the proposed purchasers have demonstrated that they have funding in place to secure delivery

f. What could be the impact of the COVID-19 pandemic be on the delivery of this site or achievement of the build out rate? How are you mitigating against any risks?

The Covid-19 pandemic had an impact in the Spring due to construction sites being closed by the Government. However, these matters have now been addressed and we are not aware of any further anticipated impacts from the pandemic on site delivery.

g. Are there any other key risks to the delivery of this site not covered above and how will they be mitigated?

No

Signed on behalf of Leith Planning Investments (Suffolk) Ltd	
Name	Chris Plenderleith
Position	Executive Chairman
Date	10/09/2020

Birmingham 0121 713 1530 birmingham@lichfields.uk

Edinburgh 0131 285 0670 edinburgh@lichfields.uk

Manchester 0161 837 6130 manchester@lichfields.uk **Bristol** 0117 403 1980 bristol@lichfields.uk

Leeds 0113 397 1397 leeds@lichfields.uk

Newcastle 0191 261 5685 newcastle@lichfields.uk **Cardiff** 029 2043 5880 cardiff@lichfields.uk

London 020 7837 4477 london@lichfields.uk

Thames Valley 0118 334 1920 thamesvalley@lichfields.uk

lichfields.uk



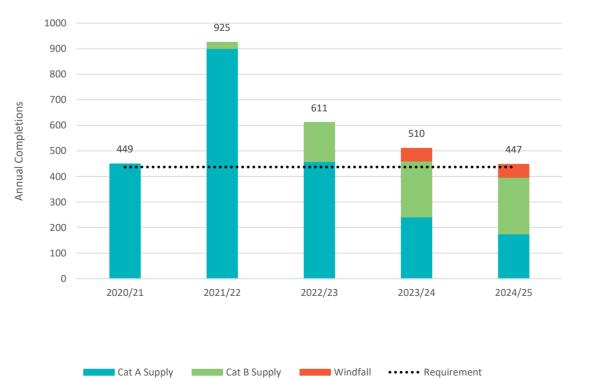
Babergh 5YHLS Trajectory (2020))
Calculation of Requirement	1
Standard Method	41
Backlog	
Buffer	5%
Five-Year Requirement	218
Supply	
Cat A (Commenced)	129
Cat A (Not Commenced)	92
Cat B	61
Windfall	10
Total Supply	294
Years Supply	6.7
Surplus / Deficit	75
Scenario Testing	
Scenario Test 1 (10% Buffer)	
Standard Method	41
Backlog	
Buffer	109
Five-Year Requirement	228

Years Supply	6.43
Surplus / Deficit	654
Scenario Test 2 (20% Buffer)	
Standard Method	416
	-
Backlog	^
Buffer	20%
Five-Year Requirement	2496
Years Supply	5.89
Surplus / Deficit	446

Scenario Test 3 (SS Lapse)	
5% SS Lapse (Supply)	3032
Years Supply	6.94
Surplus/Shortfall	848
10% SS Lapse (Supply)	2983
Years Supply	6.83
Surplus/Shortfall	799
20% SS Lapse (Supply)	2885
Years Supply	6.61
Surplus/Shortfall	701

Кеу	
	Council
	have
	applied
	average
	lead-in time
	and
	delivery
Red figures in completions	rates.

Supply Breakdown							
Category A Commenced							
Year	2020/21	2021/22	2022/23	2023/24	2024/25	Total	
Major: Full Planning permission	150	216	90	44	28		528
Major: Reserved Matters	42	121	107	84	81	4	435
Major: Permitted Development	0	21	0	47	0		68
Non-Major: Full Planning permission	191	4	0	0	0		195
Non-Major: Reserved Matters consent	54	2	0	0	0		56
Non-Major: Permitted Development	12	0	0	0	0		12
Total	449	364	197	175	109	12	294
Category A Not Commenced							
Year	2020/21	2021/22	2022/23	2023/24	2024/25	Total	
Major: Full Planning permission	0	59	81	66	66		272
Major: Reserved Matters	0	52	29	0	0		81
Non-Major: Full Planning permission	0	333	0	0	0		333
Non-Major: Reserved Matters consent	0	62	0	0	0		62
Non-Major: Outline consent	0	0	151	0	0		151
Non-Major: Permitted Development	0	30	0	0	0		30
Total	0	536	261	66	66		929
Catagori D							
Category B Year	2020/21	2021/22	2022/23	2023/24	2024/25	Total	
Outline	0	2021/22	153	2023/24	2024/23		619
Total	0	25		219	222		619
Windfall Allowance							
Year	2020/21	2021/22	2022/23	2023/24	2024/25	Total	
Total	0	0	0	50	50		100
Total Supply							
Year	2020/21	2021/22	2022/23	2023/24	2024/25	Total	
Total	449	925	611	510	447	29	942



Category A	- Commenced.																	
Site Ref.	Planning Permission	Development Status	Parish	Site Address	Date of Approval	Dwellings	Net Outstanding	Not Started	Commenced	2020/21	2021/22	2022/23	2023/24	2024/25	Total	Council's Assessment of Deliverability	Conclusion	Proforma Return?
	Reference Planning permission					Approved	Dwellings			2020/21	2021/22	2022/23	2023/24	2024/23	Total		Conclusion	Proforma Returns
B1	B /15/00993/FUL	FUL permission	Sproughton	Land To The North And South Of Poplar Lane Sproughton Suffolk	29/08/2018	145	132	131	1	18	3	3 3	3 3:	3 21	8 14	This is site with a hybrid permission for which the first phase is under construction (commenced in Autumn 2019). Later phases that require reserved matters consent are considered Category B sites. The site is being developed by Taylor Wimpey. Delivery rates are considered reasonable for the developer. The developer has also factored in the impact of COVID on 5 rates.	Deliverable	Y - Ref. BP1
				Land North And West Of														
В2	B /17/00122/FUL	FUL permission	Capel St Mary	Capel Community Church, Days Road	30/10/2017	97	92	41	51	. 18	3	2 3	2 10) (0 9	The site is under construction and median build-rates have been applied. COVID discount applied to 2 2020/21.	Deliverable	~
В3	DC/17/05332/FUL	FUL permission	Cockfield	Land To The North West Of Mackenzie Place Cockfield Suffolk	29/06/2018	51	51	39	12	18	3	12	1 (0 5	The site is under construction and median build-rates have been applied. COVID discount applied to 1 2020/21.	Deliverable	~
				Land On The South Side Of												The site is under construction and median build-rates		
R4	B /16/00777/FUL	FUL permission	Long Melford	Bull Lane Long Melford	19/01/2018	71	36	19	18	10	1	0			0 2	have been applied. COVID discount applied to 6 2020/21.	Deliverable	~
	510,00777102			Land West Of 30 - 40 Stutton Close Stutton				10								The site is under construction and median build-rates have been applied. COVID discount applied to		
B5	B /17/00950/FUL	FUL permission	Stutton	Suffolk	20/04/2018	34	34	33	1	. 7	1	.3 1	3 :	L (0 3	4 2020/21.	Deliverable	~
В6	B /14/00804/FUL	FUL permission	Great Cornard	Land East Of Carsons Drive Great Cornard Suffolk	15/02/2016	166	32	7	25	18	1	.4	D () (0 3	The site is under construction and median build-rates have been applied. Assumed completions from the base date. COVID discount applied to 2020/21.	Deliverable	~
в7	B /16/00760/FUL	FUL permission	Hadleigh	Former Brett Works And 109 High Street Hadleigh IP7 5EJ	15/08/2017	65	30	30	C	17	1	3	D (0 3	The site is under construction and median build rates have been applied. COVID discount applied to 0 2020/21.	Deliverable	~
20	DC/18/04812/FUL		11-11-1-1	former angel court care home, angel street, hadleigh. IP7 5DE	15/11/2019	21		20								The site is under construction and Median lead-in	Delivership	~
88		FUL permission	Hadleigh	Belstead House Sprites Lane Pinewood Ipswich				20			1	0 1				1 times and build-rates have been applied. The site is under construction and median build-rates have been applied. COVID discount applied to	Deliverable	
B9	B /14/01375/FUL	FUL permission	Pinewood	IP8 3NA Land Adjacent To Bears Lane	08/04/2016			19	1	. ,	1	.3				0 2020/21. The site is under construction and median build-rates have been applied. COVID discount applied to	Deliverable	
B10	DC/17/04024/FUL	FUL permission	Lavenham	Lavenham Land East Of King Georges Field The Street Baydon	29/03/2018	24	19	0	19	7	1	2	0 0		0 1	9 2020/21. The site is under construction and it is assumed 3 units will be completed in 2020/21 given COVID discount.	Deliverable	~
B11	DC/17/06289/FUL	FUL permission	Raydon	Raydon Suffolk	07/06/2018	24	6	1	5	3		3	0 0	0 0	0	6 Remaining 3 units completing in 2021/22.	Deliverable	~
B12	B /16/01559/FUL	FUL permission	Lavenham	Former Highways Depot Melford Road Lavenham	24/02/2017	18	18	17	1	7	1	1	0 0		0 1	The site is under construction and median build-rates have been applied. COVID discount applied to 8 2020/21.	Deliverable	~
В13	B /16/01670/FUL	FUL permission	Sudbury	Easterns 31 Station Road Sudbury CO10 2SS	03/08/2017	15	15	14	1	. 7		8	D (0 1	The site is under construction and median build-rates have been applied. COVID discount applied to 5 2020/21.	Deliverable	~

			1	Red House												1	
				Farm													
				Sudbury Road											The site is under construction and it is assumed the 5		
B15	B /16/01038/FUL	FUL permission	Newton	Newton CO10 0QH	16/11/2017	10	0	0	0	5	4	0			units will be completed in 2020/21 given COVID discount. Remaining 4 units completing in 2021/22.	Deliverable	~
	rved Matters	POL permission	Newton	C010 0QH	10/11/2017	10	9	5	0	3	4	0	<u> </u>	9	discount. Remaining 4 units completing in 2021/22.	Deliverable	
Major. Reser															Taylor Wimpey have stated in the proforma that		
															delivery is likely to be impacted during 2020/21 and		
															2021/22. From there on they expect higher build rates		
															of 48 dpa. They also confirm infrastructure works have		
															been concluded.		
				Land South Of											The build rates are above the local median but just		
				Brooklands											above the local average. However, the lead-in time is		
				Road											much greater than the average site of a similar size. All		
DAG		DEC.	Describer of	Brantham	24/05/2010	200	200	207			22				being equal the lead-in times and build rates are		N . D . (. D D 2
B16	DC/19/00881/RES	RES permission	Brantham	Suffolk Land North Of	21/06/2019	288	288	287	1	0	22	48 4	48 48	166	considered reasonable.	Deliverable	Y - Ref. BP3
				Waldingfield													
				Road											The site is under construction and median lead-in		
B17	DC/19/04650/RES	RES permission	Sudbury	Sudbury	19/12/2019	130	130	129	1	0	22	33 3	33 33	121	times and build-rates have been applied.	Deliverable	~
				Land North Of											The site is under construction and median build action		
				Ropers Lane Rodbridge Hill											The site is under construction and median build-rates have been applied. COVID discount applied to		
B18	B /16/01581/RES	RES permission	Long Melford	Long Melford	02/03/2017	77	39	24	15	17	22	0	0 0		2020/21.	Deliverable	~
			-	Land Off	-												1
				Bantocks													
				Road, Great													
				Waldingfield											The site is under construction and median build-rates		
				Sudbury											have been applied. COVID discount applied to		
B19	DC/18/04309/RES	RES permission	Great Waldingfield	CO10 ORL	02/07/2018	32	32	31	1	7	13	12	0 0	32	2020/21.	Deliverable	~
				Land South Of													
				Howlett Of Lavenham													
				Melford Road													
				Lavenham													
	/ / /			Suffolk											The site is under construction and median lead-in		
B20	DC/19/03185/RES	RES permission	Lavenham	CO10 9SG	13/12/2019	25	25	24	1	0	9	13	3 0	25	times and build-rates have been applied.	Deliverable	~
				Crown Building													
				Newton Road											The site is under construction and median lead-in		
				Sudbury											times and build-rates have been applied. COVID		
B21	DC/18/02513/RES	RES permission	Sudbury	CO10 2RL	07/12/2018	19	19	18	1	5	13	1	0 0	19	discount applied to 2020/21.	Deliverable	~
				Land south of													
				Sproughton VC											The site is under construction and median lead-in		
				Primary School											times and build-rates have been applied. COVID		
B22	B /16/01216/RES	RES permission	Sproughton	Church Lane	26/04/2017	30	13	5	8	7	6	0	0 0	13	discount applied to 2020/21.	Deliverable	~
				Land To The Rear Of													
				Plough And													
				Fleece Inn													
				Great Green													
B23	DC/19/02020/RES	RES permission	Cockfield	Cockfield IP30 0HJ	18/09/2019	10	10	0	1	0	10	0	0		The site is under construction and median lead-in times and build-rates have been applied.	Deliverable	~
023	5C/ 13/ 02020/ KES	NES PETTIISSION		11 30 003	10/09/2019	10	10	9	1	0	10	0	0	10	antes and bund-rates have been applied.	Denverable	+
				Silk Factory													
				Chequers Lane													
				Glemsford											The site is under construction and median lead-in		
B24	B /17/01014/RES	RES permission	Glemsford	Sudbury CO10 7PW	04/12/2017	10	10	٩	1	6	4	0	0 0		times and build-rates have been applied. COVID discount applied to 2020/21.	Deliverable	~
	itted Development Right				57,12/2017	10	10			<u> </u>		<u> </u>	<u>-</u>	10			<u> </u>
				Sulby House													
				North Street													
				Sudbury Suffolk											Accumed delivery at once given flatted developerant		
B25	DC/18/02289/OFD	Prior Approval (office)	Sudbury	CO10 1RE	16/07/2018	47	47	46	1	0	0	0 4	17 0		Assumed delivery at once given flatted development using average lead-in times and delivery rates.	Deliverable	~
	- 0, 10, 02200,010			Britannia	10,07/2010	·	-17	+0	1					47			+
				House													
				Factory Lane													
B26	B /16/01493/OFD	Prior Approval (office)	Brantham	Brantham CO11 1NH	15/02/2017	21	21	0	21	0	21	0	0	21	Assumed delivery at once given flatted development.	Deliverable	~
	Full Planning permission				15/02/2017	21	21	0	21	U	21	9	v	21		Denverable	1
non-major: I	an Flamming permission																

12 0.2.5025047 Algonesia Note-1 1<		-	-												•	•			
$ \begin{array}{cccccccccccccccccccccccccccccccccccc$					White House														
No. N																			
1 1 <th1< th=""> <th1< th=""> <th1< th=""></th1<></th1<></th1<>																			
Normal Normal<																			
A. BOAD Distance Control Distance Distance </td <td></td> <td>As development has commenced on the dwelling(s)</td> <td></td> <td></td>																	As development has commenced on the dwelling(s)		
No.1 No.000000000000000000000000000000000000				Copdock &															
Int Interface Normality	B28	DC/18/05359/FUL	FUL permission	Washbrook		15/02/2019	9	g	8	1	7	2	0	0	0	9	completion in 2021/22 applying a COVID discount.	n/a	n/a
no. n																			
BA FURNERATION NUMERATION																			
Image: Second	B61	B /16/00629/FUL	FUL permission	Newton		17/01/2017	2	2	0	2	2	0	0	0	0			n/a	n/a
No.21 No.25414 (M) No.25516 (M) No.255 (501	5 / 10/ 00025/ : 02	r oz permission		0010042	1,701,2017	-			-					, , , , , , , , , , , , , , , , , , ,				
121 Pace 44100 Rappendix Rappendix Pace 44100																			
PACE					Pond Hall Farm														
DATA Find Nucleichty																			
International and the second of the	D424		5 111	11.11.1.1	~	47/02/2017													
L33 PAS0-2645F43 PA PA <td>B121</td> <td>B/16/01411/FUL</td> <td>FUL permission</td> <td>Hadleign</td> <td></td> <td>1//02/201/</td> <td>1</td> <td>1</td> <td>0</td> <td>1</td> <td>1</td> <td>0</td> <td>0</td> <td>0</td> <td>0</td> <td></td> <td>completion in 2020/21.</td> <td>n/a</td> <td>n/a</td>	B121	B/16/01411/FUL	FUL permission	Hadleign		1//02/201/	1	1	0	1	1	0	0	0	0		completion in 2020/21.	n/a	n/a
133 3.45 4.55 5.5 </td <td></td>																			
1 1																	As development has commenced on the dwelling(s)		
By PLAVOED/VAL PLA permitter Undersonance (belowedter) PLAVE																			
No.4501391/101 Nurpension No.4501391/101 Nurpension No.4501391/101 Nurpension Number of No.4501391/101 Numer of No.4501391/101 Number o	B123	B /16/01456/FUL	FUL permission	Harkstead	IP9 1BN	17/02/2017	1	1	0	1	1	0	0	0	0	:	completion in 2020/21.	n/a	n/a
NB No No <th< td=""><td></td><td></td><td></td><td></td><td></td><td></td><td></td><td></td><td></td><td></td><td></td><td></td><td></td><td></td><td></td><td></td><td></td><td></td><td></td></th<>																			
N3 N 400000/101 N1 persion Descendence Descendence <thdescendence< th=""> <thdescendence< th=""> <thde< td=""><td></td><td></td><td></td><td></td><td></td><td></td><td></td><td></td><td></td><td></td><td></td><td></td><td></td><td></td><td></td><td></td><td></td><td></td><td></td></thde<></thdescendence<></thdescendence<>																			
h 1																	As development has commenced on the dwelling(s)		
101 01/400100/101 101 approximation 01 approximati																			
B120 B127/0004/PUL PUL permission Borban (max)	B93	B /16/01081/FUL	FUL permission	Chelmondiston		21/02/2017	2	1	1	0	1	0	0	0	0	:		n/a	n/a
17.17 17.17 <th< td=""><td></td><td></td><td></td><td></td><td>Solarium</td><td></td><td></td><td></td><td></td><td></td><td></td><td></td><td></td><td></td><td></td><td></td><td></td><td>-</td><td></td></th<>					Solarium													-	
L278 NL/2/0004/FUL FUL permission Hills Produce on the developing of the commence on the developing of the developing of the commence on the developing of the developing																			
B25 b/17/20034/14 UL permission Before AM District Mill Main Permission Before AM District Mill Main Permission M	B128	B /17/00042/FUL	FUL permission	Holbrook		09/03/2017	1	1	0	1	1	0	0	0	0	:		n/a	n/a
B129 D12/0000/UL FUL permission Notices P3 200 21/0000/UL FUL permission Notices P3 200 21/0000/UL P3 200 P3 20000/UL P3 20000/UL <t< td=""><td></td><td></td><td></td><td></td><td></td><td></td><td></td><td></td><td></td><td></td><td></td><td></td><td></td><td></td><td></td><td></td><td></td><td></td><td></td></t<>																			
Bit PLAND Scherungen According of the source of the dealing() before April 2000, it is reasonable to assume chelwarth According of the source of the dealing() before April 2000, it is reasonable to assume chelwarth According of the source of the dealing() before April 2000, it is reasonable to assume chelwarth According of the source of the Content of the Content of the Content of the dealing() before April 2000, it is reasonable to assume chelwarth According of the Content of the Content of the Content	B120	B /17/00094/FUI	FULL permission	Holbrook		21/03/2017	1	1	0	1	1	0	0	0	0			n/a	n/a
abs p1/2/0022//UL FUL permission Curle worth Chebworth Curle worth P77A	0125	57177000347102	1 OL permission	TIOIDIOOK		21/03/2017	-			-			0	0	0			11/0	174
BAS B.17/00027,Full. Full permission Oresworth PF 71A O/(M/2017) 1 1 0 1 0 0 0 1 completion in 2020/21. n/s n/s n/s n/s n/s R R/20072,Full. Rule permission East Bergholt Control Rule permission Rule permission East Bergholt Control Rule permission					-												As development has commenced on the dwelling(s)		
Lind A The Lind A The <thlind a="" th="" the<=""> Lind A The Lind A T</thlind>					Chelsworth												before April 2020, it is reasonable to assume		
B127 B13700224/ROC Full permission Gendarity in State state problematic content on the desting in State state problemati	B95	B /17/00075/FUL	FUL permission	Chelsworth		07/04/2017	1	1	0	1	1	0	0	0	0	:	completion in 2020/21.	n/a	n/a
Image: series in the street																			
since put permission past set perploit put permission put permiss																			
B107 B/17/00224/ROC FUL permission East Bergholt Colchester Straftek Coll-ster Straftek Coll-ster Straft																			
B170 B172 (00224/R0C FUL permission Ext Bergholt Conference Suffort Conference CO FTD 10/04/2017 1 1 0 1 1 0																			
B107 B / 17 (00224/ROC UU permission East Bergholt CO7 67D 10 (04/2017 1 1 0 1 1 0 0 0 0 10 completion in 2020/21. n/a n/a n/a n/a n/a n/a B107 B / 12 (00224/ROC UU permission Assert and eight and eigh					-												As development has commenced on the dwelling(s)		
Bits Bits Greenways Farige Street Hallingh (provide) Greenways (provide) Greenways (provide) Greenways (provide) Greenways (provide) As development has commenced on the dwelling(s) (provide) Intervision Status N/a N/a N/a 8174 8 /17/00218/FUL FUL permission Sudbury CO10 2TP 0 1 0 <td< td=""><td></td><td></td><td></td><td></td><td></td><td></td><td></td><td></td><td></td><td></td><td></td><td></td><td></td><td></td><td></td><td></td><td></td><td></td><td></td></td<>																			
B122 B / 16/01701/FUL FUL permission Hadleigh lisswich 18/04/2017 18/04/2017 2 1 1 0 1 0 0 0 A development has commenced on the dwelling(s) before April 2020, it is reasonable to assume 1 completion in 2020/21. n/a n/a n/a B122 B / 16/01701/FUL FUL permission Hadleigh lipswich 100127 18/04/2017 2 1 1 0 0 0 0 2020, it is reasonable to assume 1 completion in 2020/21. n/a n/a n/a B174 B / 17/00203/FUL FUL permission Sudbury 001077 0 1 0 0 0 0 2 0 1 n/a n/a n/a n/a B175 B / 17/00218/FUL FUL permission Hintesham 18 0 1 0 0 0 0 1 0 0 0 1 0	B107	B /17/00224/ROC	FUL permission	East Bergholt	CO7 6TD	10/04/2017	1	1	. 0	1	1	0	0	0	0	:	completion in 2020/21.	n/a	n/a
B122 B / 16/01701/FUL FUL permission Hadleigh lipsoich IP7 68/r 18/04/2017 2 1 1 0 1 0 0 0 As development has commenced on the dwelling(s) before April 2020, it is reasonable to assume (completion in 2020/21. n/a n/a n/a B122 B / 16/01701/FUL FUL permission Hadleigh Ipsoich 18/04/2017 2 1 1 0 0 0 0 2020, it is reasonable to assume (completion in 2020/21. n/a n/a n/a n/a B174 B / 17/00203/FUL FUL permission Sudbury C010 2TP 08/05/2017 2 1 0 1 0 <td></td>																			
B122 B16/01701/FUL FUL permission Hadleigh Hadleigh Hadleigh Hadleigh Hadleigh As development has commenced on the dwelling(s) before April 2020 (1 is reasonable to assume perfore April 2020 (1																			
B122 B /15/01701/FUL FUL permission Hadlejh Ipswich IPS 6BV 18/04/2017 2 1 1 0 1 0 0 0 0 1 completion in 2020/21. is reasonable to assume in an					-												As development has commenced on the dwelling(s)		
B122 B / 16/01701/FUL FUL permission Hadleigh IP7 6FV 18/04/2017 2 1 0 1 0 0 0 1 Completion in 2020/21. (n/a) (n/a) (n/a) (n/a) B174 B / 17/00203/FUL FUL permission Sudbury C010 2P 0					-														
B174 B /17/00203/FUL FUL permission Sudbury Collo 2TP 08/05/2017 2 1 0 1 0 0 0 1 completion in 2020/1.1 is reasonable to assume n/a n/a n/a B174 B /17/00213/FUL FUL permission Land agi to Vine Cottage Due Street Image: Cottage	B122	B /16/01701/FUL	FUL permission	Hadleigh		18/04/2017	2	1	1	0	1	0	0	0	0	:	completion in 2020/21.	n/a	n/a
B174 B / 17/0023/FUL FUL permission Sudbury C010 2PP 08/05/2017 2 1 0 1 0 0 1 completion in 2020/21. n/a n/a n/a n/a B174 B / 17/0023/FUL FUL permission Land aj to Vine Cottage Duke Street Image: Street of the																			
B125 B /17/00218/FUL FUL permission Hintlesham Image: Diversion of the din din diversion of the diversion of the divers	D174	D /17/00000/5:**	FUL accordent	Curdle		00/05/00/-	_								_			- (-	- (-
B125 B/17/00218/FUL FUL permission Vine Cottage Duke Street Hintlesham Vine Cottage Duke Street Hintlesham Image: Duke Street Hintlesham <td>В1/4</td> <td>в/1//00203/FUL</td> <td>FUL permission</td> <td>Sudbury</td> <td></td> <td>08/05/2017</td> <td>2</td> <td>1</td> <td>0</td> <td>1</td> <td>1</td> <td>0</td> <td>0</td> <td>0</td> <td>0</td> <td></td> <td>completion in 2020/21.</td> <td>n/a</td> <td>n/a</td>	В1/4	в/1//00203/FUL	FUL permission	Sudbury		08/05/2017	2	1	0	1	1	0	0	0	0		completion in 2020/21.	n/a	n/a
B125 B/17/00218/FUL FUL permission FUL permission Initiasham lpswich PR8 PL 10/05/2017 1 0 1 0 0 0 0 0 1 0 0 0 0 1 0 0 0 0 0 1 0<																			
B125 B /17/00218/FUL FUL permission Hintlesham lipswich lipswich lipswich 10/05/2017 1 1 0 1 0 0 0 1 As development has commenced on the dwelling(s) before April 2020, it is reasonable to assume n/a n/a n/a B125 B /17/00218/FUL FUL permission Image: Non-transmission Image: Non-transmission Image: Non-transmission Image: Non-transmission Image: Non-transmission Non-transm																			
B125 B/17/00218/FUL FUL permission Hintlesham Ipswich IP8 3PL 10/05/2017 1 1 0 0 0 0 1 before April 2020, it is reasonable to assume completion in 2020/21. n/a n/a n/a B125 B/17/00218/FUL FUL permission Importantial in the state in the stat																	As development has commenced on the dwelling(s)		
B101 B /17/00915/FUL FUL permission Cockfield IP30 0HE O7/06/2017 1 1 0 1 0 0 0 0 1 As development has commenced on the dwelling(s) before April 2020, it is reasonable to assume n/a n/a n/a B101 B /17/00915/FUL FUL permission Cockfield 07/06/2017 1 1 0 0 0 0 1 completion in 2020/21. n/a n/a n/a																			
B101 B/17/00915/FUL FUL permission Chapel Road Cockfield IP30 0HE OT/06/2017 1 O O O O O As development has commenced on the dwelling(s) before April 2020, it is reasonable to assume n/a n/a R101 B /17/00915/FUL FUL permission Cockfield 07/06/2017 1 0	B125	B /17/00218/FUL	FUL permission	Hintlesham		10/05/2017	1	1	0	1	1	0	0	0	0		completion in 2020/21.	n/a	n/a
B101 B/17/00915/FUL FUL permission Cockfield IP30 0HE O7/06/2017 1 1 0 <td></td> <td></td> <td></td> <td></td> <td></td> <td></td> <td></td> <td></td> <td> </td> <td></td> <td></td> <td></td> <td></td> <td></td> <td></td> <td></td> <td>As development has commenced as the development (</td> <td></td> <td></td>																	As development has commenced as the development (
B101 B/17/00915/FUL FUL permission Cockfield IP30 0HE 07/06/2017 1 1 0 0 0 0 1 completion in 2020/21. n/a n/a Image: Second S																			
Woodfield Bergholt Road, Bentle	B101	B /17/00915/FUL	FUL permission	Cockfield		07/06/2017	1	1	0	1	1	0	0	0	0			n/a	n/a
Bergholt Road, Bentle		, ,,					-		<u> </u>	-	-		5	Ū				,.	,-
Bentle before April 2020, it is reasonable to assume																			
D / 1/1/00230/LOC Loc hermission Definition Dial (0, 201) T T D T D <thd< th=""> D <thd< th=""> <th< td=""><td>D 7 0</td><td>P /17/00026/5111</td><td>ELII pormission</td><td>Pontlov</td><td></td><td>00/06/2017</td><td>4</td><td></td><td></td><td>4</td><td>1</td><td></td><td></td><td></td><td></td><td></td><td></td><td>n/2</td><td>n/2</td></th<></thd<></thd<>	D 7 0	P /17/00026/5111	ELII pormission	Pontlov		00/06/2017	4			4	1							n/2	n/2
	0/0	D/1//00930/FUL	FUL permission	bentley	IP9 ZUH	09/06/201/	1	1	U U	1	1	0	0	0	0			11/ d	II/d

	1	1	1		I			, ,									1	1
				Coach House Rear Of Wood														
				Hall														
				Haymarket														
				Little														
				Waldingfield Sudbury												As development has commenced on the dwelling(s) before April 2020, it is reasonable to assume		
B143	B /17/00369/FUL	FUL permission	Little Waldingfield	CO10 0SY	09/06/2017	1	1		1	1	0	0	0	0		1 completion in 2020/21.	n/a	n/a
	, , ,		0	Land to the														
				rear of														
				Dunedin												As doubles most has common and on the dwalling(s)		
				Queens Close Sudbury												As development has commenced on the dwelling(s) before April 2020, it is reasonable to assume		
B67	B /17/00200/FUL	FUL permission	Sudbury	CO10 1US	22/06/2017	2	2	. o	2	2	0	0	0	0	:	2 completion in 2020/21.	n/a	n/a
				Highlands														
				Shotley Road Chelmondiston												As development has commenced on the dwelling(s)		
				Ipswich												before April 2020, it is reasonable to assume		
B94	B /17/01118/FUL	FUL permission	Chelmondiston	IP9 1EE	30/06/2017	1	1	. 0	1	1	0	0	0	0	:	1 completion in 2020/21.	n/a	n/a
				74 Ballingdon														
				Street Sudbury												As development has commenced on the dwelling(s) before April 2020, it is reasonable to assume		
B175	B /16/01609/FUL	FUL permission	Sudbury	CO10 2DA	30/06/2017	2	1	. 1	C	1	0	0	0	0		completion in 2020/21.	n/a	n/a
	, ,,,,,,,,,,,,,,,,,,,,,,,,,,,,,,,,,,,,,		,		,-,-,		-			-	0		5			,		
				Land adjacent														
				to Lodge Farm												A. J. J		
				Kersey Road Lindsey												As development has commenced on the dwelling(s) before April 2020, it is reasonable to assume		
B141	B /16/00955/FUL	FUL permission	Lindsey	IP7 6QA	18/07/2017	1	1	. 0	1	1	0	0	0	0	:	1 completion in 2020/21.	n/a	n/a
				Plot 7 and Plot												As development has commenced on the dwelling(s)		
B114	DC/17/02706/FUL	FUL permission	Glemsford	8 Scossels, Glemsford	25/07/2017	2	1		1	1	0		0	0		before April 2020, it is reasonable to assume 1 completion in 2020/21.	n/a	n/a
DII4	DC/17/02/00/10L	I OL permission	Giernsioru	Glemsioru	23/07/2017	2				1	0	0	0	0			11/ 4	liya
				Land Adjacent														
				to Avalon														
				Newton Road														
				Chilton Sudbury												As development has commenced on the dwelling(s) before April 2020, it is reasonable to assume		
B98	B /17/01099/FUL	FUL permission	Chilton	CO10 OPY	31/07/2017	1	1	. 0	1	1	0	0	0	0	:	1 completion in 2020/21.	n/a	n/a
				Newmans														
				Lodge														
				Bury Road Alpheton												As development has commenced on the dwelling(s)		
				Sudbury												before April 2020, it is reasonable to assume		
B38	B /17/01103/FUL	FUL permission	Alpheton	CO10 9BP	08/09/2017	4	4	0	4	4	0	0	0	0		4 completion in 2020/21.	n/a	n/a
				Home Farm														
				Main Road Woolverstone												As development has commenced on the dwelling(s) before April 2020, it is reasonable to assume		
B46	DC/17/02347/FUL	FUL permission	Woolverstone	IP9 1AJ	21/09/2017	4	4	2	2	4	0	0	0	0		4 completion in 2020/21.	n/a	n/a
																	1	
				3 Mill Tye												As development has commenced on the dwelling(s)		
B12	B /17/00/10/500	ELIL permission	Great Cornard	Great Cornard CO10 0JA	22/09/2017				4							before April 2020, it is reasonable to assume completion in 2020/21.	n/a	n/a
B42	B /17/00410/FUL	FUL permission	Great Cornard	Valley Farm	22/09/201/	4	4	3	1	4	0	0	0	0	· · · · · · · · · · · · · · · · · · ·		iiy a	11/ a
				Valley Road												As development has commenced on the dwelling(s)		
				Newton,												before April 2020, it is reasonable to assume		
B157	DC/17/04074/FUL	FUL permission	Newton	CO10 0QQ	03/10/2017	1	1	0	1	1	0	0	0	0	:	1 completion in 2020/21.	n/a	n/a
				Land West Of Keebles Barn,												As development has commenced on the dwelling(s)		
				Leavenheath												before April 2020, it is reasonable to assume		
B138	DC/17/03772/FUL	FUL permission	Leavenheath	CO6 4PU	05/10/2017	2	1	. 1	0	1	0	0	0	0	:	completion in 2020/21.	n/a	n/a
				Trevlac														
				Capel Road Bentley														
				Ipswich												As development has commenced on the dwelling(s)		
				Suffolk												before April 2020, it is reasonable to assume		
B79	DC/17/03175/FUL	FUL permission	Bentley	IP9 2DL	17/10/2017	1	1	. 0	1	1	0	0	0	0	:	1 completion in 2020/21.	n/a	n/a
1				Lyston Llauss														
				Lyston House, Little St Marys,												As development has commenced on the dwelling(s)		
				Long Melford,												before April 2020, it is reasonable to assume		
B148	DC/17/03629/FUL	FUL permission	Long Melford	CO10 9LB	17/10/2017	1	1	. 0	1	1	0	0	0	0	:	1 completion in 2020/21.	n/a	n/a

B160 DC/17/02708/FUL FUL permission Preston St Mary Mary C010 9NG 19/10/2017 Z 1 0 1 0 0 0 0 1 0 B160 DC/17/02708/FUL FUL permission Preston St Mary Land Adjacent to Old School House School Hill Boxford Land Adjacent to Old School House School Hill Boxford Land Adjacent to Old School House School Hill Boxford Image: Color St Mary Color St Mary Image: Color St Mary Imag	As development has commenced on the dwelling(s) before April 2020, it is reasonable to assume completion in 2020/21. As development has commenced on the dwelling(s) before April 2020, it is reasonable to assume completion in 2020/21.	n/a	n/a
B460 DC/17/02708/FUL FUL permission Preston St Mary C010 SNG 19/10/2017 2 1 1 0 1 0 0 0 1 0 1 0 0 0 1 0 1 0 0 0 1 0 1 0 0 0 1 0 1 0 0 0 1 0 1 0 0 0 1 0 0 0 1 0 0 0 1 0 0 0 1 0 0 0 0 1 0 0 0 0 0 1 0 0 0 0 0 1 0	before April 2020, it is reasonable to assume completion in 2020/21. As development has commenced on the dwelling(s) before April 2020, it is reasonable to assume	n/a	n/a
B160DC/17/02708/FULFUL permissionPreston St MaryC010 9NG19/10/201721101000010R84DC/17/04548/FULFUL permissionBoxfordC010 5JT02/11/2017110110000111011101111011101111	completion in 2020/21. As development has commenced on the dwelling(s) before April 2020, it is reasonable to assume	n/a	n/a
B84 DC/17/04548/FUL FUL permission Boxford C010 Stroll 1 1 0 1 1 0 0 0 1 1 B84 DC/17/04548/FUL FUL permission Boxford C010 SJT 02/11/2017 1 1 0 1 1 0 0 0 0 1 1 Nedging-with- Naughton, IP7 Naughton, IP7 1 1 0 1 1 0 0 0 0 1 1 0 0 0 0 1 1 0 0 0 0 0 1 0	As development has commenced on the dwelling(s) before April 2020, it is reasonable to assume	n/a	n/a
B84 DC/17/04548/FUL FUL permission Boxford O2/11/2017 1 1 0 1 1 0 0 0 1 0 1 0 0 0 1 0 1 0 0 0 1 0 0 0 1 0 0 0 1 0 0 0 0 1 0 0 0 0 1 0 0 0 0 1 0 0 0 0 0 1 0 0 0 0 1 0 0 0 0 1 0 0 0 0 1 0 0 0 0 1 0 0 0 0 1 0 0 0 0 0 1 0 0 0 0 1 0 0 0 0 1 0 0 0 0 1 0 0 0 0 0 0 0 0 0 0 0 0 0 0 0 <th< td=""><td>before April 2020, it is reasonable to assume</td><td></td><td></td></th<>	before April 2020, it is reasonable to assume		
B84 DC/17/04548/FUL FUL permission Boxford O2/11/2017 1 1 0 1 1 0 0 0 1 0 1 0 0 0 1 0 1 0 0 0 1 0 0 0 1 0 0 0 1 0 0 0 0 1 0 0 0 0 1 0 0 0 0 1 0 0 0 0 0 1 0 0 0 0 1 0 0 0 0 1 0 0 0 0 1 0 0 0 0 1 0 0 0 0 1 0 0 0 0 0 1 0 0 0 0 1 0 0 0 0 1 0 0 0 0 1 0 0 0 0 0 0 0 0 0 0 0 0 0 0 0 <th< td=""><td>before April 2020, it is reasonable to assume</td><td></td><td></td></th<>	before April 2020, it is reasonable to assume		
B84 DC/17/04548/FUL FUL permission Boxford O2/11/2017 1 1 0 0 0 0 1 0 B84 DC/17/04548/FUL FUL permission Boxford O2/11/2017 1 1 0 0 0 0 1 1 B84 DC/17/04548/FUL FUL permission Boxford O2/11/2017 1 1 0 0 0 0 0 1 0 0 0 0 1 0 0 0 0 1 0 0 0 0 0 1 0 0 0 0 0 0 0 1 0	before April 2020, it is reasonable to assume		
B84 DC/17/04548/FUL FUL permission Boxford CO10 5JT O2/11/2017 1 0 1 0 0 0 1 0 Image: Construction of the construction of	before April 2020, it is reasonable to assume		1
B84 DC/17/04548/FUL FUL permission Boxford CO10 5JT 02/11/2017 1 0 1 0 0 0 1 0 0 0 1 0 0 0 1 0 0 0 0 1 0 0 0 0 1 0 0 0 0 1 0 0 0 0 0 1 0			
Image: Constraint of the land south of land Adjacent The Laurels, Whatfield Road, Nedging-with- Naughton, IP7	completion in 2020/21.	,	,
Ind Adjacent The Laurels, Whatfield Road, Nedging-with- Naughton, IP7		n/a	n/a
Image: And Adjacent The Laurels, Whatfield Road, Nedging-with- Naughton, IP7			
Whatfield Road, Nedging-with- Naughton, IP7			
Road, Analysis			
Nedging-with- Naughton, IP7			
	As development has commenced on the dwelling(s) before April 2020, it is reasonable to assume		
B155 DC/17/04439/FUL FUL permission Naughton 7BP 03/11/2017 1 1 0 1 0 0 0 0 0 1	completion in 2020/21.	n/a	n/a
Land on the	· · · · · · · · · · · · · · · · · · ·		
North East of			
Elm Lane	As development has a second so the development		
	As development has commenced on the dwelling(s) before April 2020, it is reasonable to assume		
	completion in 2020/21.	n/a	n/a
Hill House Hill House Here Here Here Here Here Here Here He			·
Woodhall			
	As development has commenced on the dwelling(s)		
	before April 2020, it is reasonable to assume completion in 2020/21.	n/a	n/a
Biro DC/1/04/05/FOL POL permission Studiery CO10 PP 09/11/201/ 1 1 0 1 1 0 0 0 0 0 0 0 1 C		ing a	
Whatfield			
	As development has commenced on the dwelling(s)		
	before April 2020, it is reasonable to assume	n/2	n/2
B33 B / 16/00447/FUL FUL permission Elmsett IP7 6LZ 15/11/2017 7 7 0 7 0 0 0 7 0 L L Apple Tree L <t< td=""><td>completion in 2020/21.</td><td>n/a</td><td>n/a</td></t<>	completion in 2020/21.	n/a	n/a
Farm, Folly			
Lane,			
	As development has commenced on the dwelling(s)		
	before April 2020, it is reasonable to assume completion in 2020/21.	n/a	n/a
BIOG DC/1/04265/FOL FOL permission Washbrook IP8 30 22/11/201/ I		ing a	
Mill Hill			
Bury Road			
Lavenham	As double properties and a state of the stat		
	As development has commenced on the dwelling(s) before April 2020, it is reasonable to assume		
	completion in 2020/21.	n/a	n/a
2 Chilton			
Grove			
Bungalows			
Waldingfield Road A	As development has commenced on the dwelling(s)		
	before April 2020, it is reasonable to assume		
B99 DC/17/05313/FUL FUL permission Chilton CO10 0PR 15/12/2017 2 1 1 0 1 0 0 0 1 0 0 0 1 0 0 0 1 0 0 0 1 0 0 0 0 1 0 0 0 0 1 0	completion in 2020/21.	n/a	n/a
Land East Of			
	As development has commenced on the dwelling(s) before April 2020, it is reasonable to assume		
	before April 2020, it is reasonable to assume completion in 2020/21.	n/a	n/a
Agricultural Agricultural	······································		
Building			
Adjacent To			
Red House Farm,	As development has commenced on the dwelling(s)		
	before April 2020, it is reasonable to assume		
	completion in 2020/21.	n/a	n/a
7 East Street A	As development has commenced on the dwelling(s)		
	before April 2020, it is reasonable to assume	. (
B177 DC/17/05323/FUL FUL permission Sudbury C010 2TP 21/12/2017 1 1 0 1 0 0 0 1 c 0 0 1 c 0 0 1 c 0 0 1 c 0 0 0 1 c <thc< th=""> <thc< th=""> c <</thc<></thc<>	completion in 2020/21.	n/a	n/a
The Fenn,			
Swingleton			
	As development has commenced on the dwelling(s)		
Monks Eleigh	before April 2020, it is reasonable to assume completion in 2020/21.	n/a	n/a

r		1	1	<u>г г</u>				1						-			1	
				Land South Of														
				White House														
				Farm														
				Shotley Road Chelmondiston												As development has commenced on the dwelling(s) before April 2020, it is reasonable to assume		
B32	DC/17/05308/FUL	FUL permission	Chelmondiston	IP9 1EE	09/02/2018	7	7	0	7	7	0	0		0 0		completion in 2020/21.	n/a	n/a
	-, ,, -			Walnut Tree	,.,.													
				Barn														
				Duke Street														
				Hintlesham Ipswich												As development has commenced on the dwelling(s)		
				Suffolk												before April 2020, it is reasonable to assume		
B126	DC/17/06287/FUL	FUL permission	Hintlesham	IP8 3PW	14/02/2018	1	1	0	1	1	0	0) (0 0	1	completion in 2020/21.	n/a	n/a
				Land To The														
				North Of Queens Road												As development has commenced on the dwelling(s) before April 2020, it is reasonable to assume		
B29	DC/17/06286/FUL	FUL permission	Erwarton	Erwarton	22/02/2018	9	9	1	8	7	2	0		0 0		completion in 2021/22 applying a COVID discount.	n/a	n/a
				Hill House														
				Farm														
				Wades Lane												As development has commenced on the dwelling(s)		
B63	DC/17/05704/FUL	FUL permission	Shotley	Shotley IP9 1EW	28/02/2018	2	2	1	1	2	0	0		0 0		before April 2020, it is reasonable to assume completion in 2020/21.	n/a	n/a
	-, , , -		,	-	-, - ,													
1				Land At														
1				Orchard Grove														
				Elton Park Sproughton														
1				Ipswich												As development has commenced on the dwelling(s)		
				Suffolk												before April 2020, it is reasonable to assume		
B166	DC/17/05725/FUL	FUL permission	Sproughton	IP2 0DG	28/02/2018	1	1	0	1	1	0	0) (0 0	1	completion in 2020/21.	n/a	n/a
				Barn Cottage, Harkstead														
				Road,														
				Holbrook,														
				Ipswich,												As development has commenced on the dwelling(s)		
5420	DC/40/00422/5UN4	F 111	11.11.1.1	Suffolk, IP9	07/02/2010											before April 2020, it is reasonable to assume	. 1.	. (.
B130	DC/18/00122/FUW	FUL permission	Holbrook	2RQ 6 School	07/03/2018	1	1	0	1	1	0	0		0	1	completion in 2020/21.	n/a	n/a
				Street, Stoke														
				By Nayland,														
				Colchester,												As development has commenced on the dwelling(s)		
B167	DC/18/00045/FUL	FUL permission	Stoke-by-Nayland	Suffolk, CO6 4QZ	14/03/2018	1	1		1	1	0					before April 2020, it is reasonable to assume completion in 2020/21.	n/2	n/2
B107	DC/18/00043/F0L	FOL permission	Stoke-by-Indylallu	402	14/03/2018	1	1	0	1	1	0		/ · · ·	, 0	1		n/a	n/a
				Land Adjacent														
				Oakfield														
				Cottage, Oakfield Road,														
				Copdock And												As development has commenced on the dwelling(s)		
			Copdock &	Washbrook,												before April 2020, it is reasonable to assume		
B56	DC/18/00189/FUL	FUL permission	Washbrook	IP8 3JS	23/03/2018	2	2	1	1	2	0	0) (0 0	2	completion in 2020/21.	n/a	n/a
1				Ireland's Meadow														
				Holbrook Hall														
				Park														
				Little												As development has commenced on the dwelling(s)		
B144	DC/18/00781/FUL	FUL permission	Little Waldingfield	Waldingfield CO10 0TH	27/04/2018	1	1	_	4	1	0					before April 2020, it is reasonable to assume completion in 2020/21.	n/a	n/a
0144	50/10/00/01/I'UL				27/04/2018	1	1		1	1	0	0	-		1		17.0	170
				Land North														
				East Of														
				Polstead Lodge														
				Mill Street Polstead														
				Colchester												As development has commenced on the dwelling(s)		
				Suffolk												before April 2020, it is reasonable to assume		
B159	DC/18/01148/FUL	FUL permission	Polstead	CO6 5AD	11/05/2018	1	1	0	1	1	0	0) (0 0	1	completion in 2020/21.	n/a	n/a
				Anchor Inn Upper Street														
				Stratford St														
				Mary														
				Colchester												As development has commenced on the dwelling(s)		
B37	DC/17/05887/FUL	EUL permission	Stratford St Man	Suffolk CO7 6LW	15/05/2018	-	-		4	-	0					before April 2020, it is reasonable to assume completion in 2020/21.	n/a	n/2
B37	DC/1//0300//FUL	FUL permission	Stratford St Mary	COT OLW	15/05/2018	5	5	4	1	5	0	0	1 (ή 0	5		n/a	n/a

		1			1										
				The Red House											
				Parsonage											
				Lane											
				Chelsworth									As development has service and as the dwelling(s)		
				Ipswich Suffolk									As development has commenced on the dwelling(s) before April 2020, it is reasonable to assume		
5	DC/18/00074/FUL	FUL permission	Chelsworth	IP7 7HT	18/05/2018	1	1 0	1	1	0 0	0 0	0	1 completion in 2020/21.	n/a	n/a
				Cockfield Post											
				Office And											
				Stores											
				Howe Lane Cockfield											
				Bury St											
				Edmunds									As development has commenced on the dwelling(s)		
				Suffolk									before April 2020, it is reasonable to assume		
102	DC/18/00494/FUL	FUL permission	Cockfield	IP30 OHA	22/05/2018	1	1 0	1	1	0 0	0 0	0	1 completion in 2020/21.	n/a	n/a
				53 Station Road											
				Sudbury									As development has commenced on the dwelling(s)		
				Suffolk									before April 2020, it is reasonable to assume		
78	DC/18/01540/FUL	FUL permission	Sudbury	CO10 2SP	22/05/2018	2	1 0	1	1	o c	0 0	0	1 completion in 2020/21.	n/a	n/a
				Pears Barn											
				Cottage											
				Woodgates Road											
				East Bergholt											
				Colchester									As development has commenced on the dwelling(s)		
				Suffolk									before April 2020, it is reasonable to assume		
08	DC/18/01345/FUL	FUL permission	East Bergholt	CO7 6RE	23/05/2018	1	1 0	1	1	0 0	0 0	0	 1 completion in 2020/21.	n/a	n/a
				Mizpah											
				The Causeway											
				Hitcham											
				Ipswich									As development has commenced on the dwelling(s)		
				Suffolk									before April 2020, it is reasonable to assume		
13	DC/18/01147/FUL	FUL permission	Hitcham	IP7 7NF0 The Threshing	06/06/2018	4	4 0	4	4	0 0	0 0	0	 4 completion in 2020/21.	n/a	n/a
				Floor											
				Great Green											
				Cockfield											
				Bury St											
				Edmunds Suffolk									As development has commenced on the dwelling(s) before April 2020, it is reasonable to assume		
103	DC/18/01406/FUL	FUL permission	Cockfield	IP30 OHQ	07/06/2018	2	1 1	0	1	0 0	0	0	1 completion in 2020/21.	n/a	n/a
105	00,10,01400,101	r o'i permission	cocknew	11 30 0110	0770072010			-			,	, °		11/ 0	iiyu
				Land Adjacent											
				To 1-11											
				Shotley Close											
				Shotley Close Pinewood									As development has commenced on the dwelling(s)		
				lpswich									before April 2020, it is reasonable to assume		
9	DC/18/01705/FUL	FUL permission	Pinewood	IP2 9RZ	14/06/2018	4	3 3	о	3	0 0	0 0	0	3 completion in 2020/21.	n/a	n/a
				Land West Of	1										
				Radio House											
				Hall Street Long Melford											
				Sudbury									As development has commenced on the dwelling(s)		
				Suffolk									before April 2020, it is reasonable to assume		
.49	DC/18/01089/FUL	FUL permission	Long Melford	CO10 9JR	18/06/2018	1	1 0	1	1	0 0	0 0	0	1 completion in 2020/21.	n/a	n/a
				The Pool											
				House											
				High Street Acton									As development has commenced on the dwelling(s)		
				Suffolk									before April 2020, it is reasonable to assume		
9	DC/18/01122/FUL	FUL permission	Acton	CO10 0AJ	28/06/2018	1	1 0	1	1	0 0	0 0	0	1 completion in 2020/21.	n/a	n/a
	1			Land Between	1										
				Bayleaf House											
				And Meadow Croft											
				Melford Road											
				Lawshall									As development has commenced on the dwelling(s)		
				Bury St									before April 2020, it is reasonable to assume		
135	DC/17/05458/FUL	FUL permission	Lawshall	Edmunds	03/07/2018	1	1 0	1	1	0 0	0 0	0	1 completion in 2020/21.	n/a	n/a

		1	1	<u> </u>					1								1	
				Barn To The South Of The														
				Willows														
				Residential														
				Home														
				Bury Road Lawshall												As development has commenced on the dwelling(s) before April 2020, it is reasonable to assume		
B136	DC/18/01758/FUL	FUL permission	Lawshall	Suffolk	04/07/2018	1	1	0	1	1	0	0	0	0	1	completion in 2020/21.	n/a	n/a
				Barn At														
				Shimplingthor														
				Old Rectory														
				Lane												As development has commenced on the dwelling(s)		
D1C2	DC/10/02251/ACW	FUL association	Chimalian	Shimpling IP29 4HQ	12/07/2010	1										before April 2020, it is reasonable to assume	- (-	- (-
B163	DC/18/02251/AGW	FUL permission	Shimpling	The Walled	12/07/2018	1		0	1	. 1	0	0	0	0		completion in 2020/21.	n/a	n/a
				Garden														
				Nursery Lane												As development has commenced on the dwelling(s)		
B182	DC/18/00535/FUL	FUL permission	Woolverstone	Woolverstone IP9 1AX	17/08/2018	1	1	0	1	1	0	0	0	0	1	before April 2020, it is reasonable to assume completion in 2020/21.	n/a	n/a
B102	DC/18/00333/10L		woolverstone	Priory Farm	17/06/2018	1		. 0			0	0		0			liy a	11/ a
				Church Road														
				Little														
				Waldingfield Sudbury												As development has commenced on the dwelling(s)		
				Suffolk												before April 2020, it is reasonable to assume		
B145	DC/18/03306/FUL	FUL permission	Little Waldingfield	CO10 0SW	18/09/2018	1	1	0	1	1	0	0	0	0	1	completion in 2020/21.	n/a	n/a
				The Cottage Grove Road														
				Bentley														
				Ipswich												As development has commenced on the dwelling(s)		
D 01	DC/10/02/10/51		Dantinu	Suffolk	25 /00 /2010											before April 2020, it is reasonable to assume	- (-	
B81	DC/18/03449/FUL	FUL permission	Bentley	IP9 2DD Former	25/09/2018	1	1	0	1	1	0	0	0	0	1	completion in 2020/21.	n/a	n/a
				Builder's Yard														
				Drapery														
				Common Glemsford												As development has commenced on the dwelling(s)		
				Suffolk												before April 2020, it is reasonable to assume		
B57	DC/18/02862/FUL	FUL permission	Glemsford	CO10 7RW	16/10/2018	4	2	2 2		2	0	0	0	0	2	completion in 2020/21.	n/a	n/a
				Land North Of														
				25 The Street Assington														
				Sudbury												As development has commenced on the dwelling(s)		
250				Suffolk												before April 2020, it is reasonable to assume	,	,
B53	DC/18/03392/FUL	FUL permission	Assington	CO10 5LJ Land South Of	19/10/2018	2	2	1	1	. 2	0	0	0	0	2	completion in 2020/21.	n/a	n/a
				Barracks Road												As development has commenced on the dwelling(s)		
				Assington												before April 2020, it is reasonable to assume		
B73	DC/18/03861/RES	FUL permission	Assington	Suffolk	23/10/2018	1	1	0	1	. 1	0	0	0	0	1	completion in 2020/21.	n/a	n/a
				31A Friars Street														
				Sudbury												As development has commenced on the dwelling(s)		
				Suffolk												before April 2020, it is reasonable to assume	,	,
B168	DC/18/03974/FUL	FUL permission	Stutton	CO10 2AG Land At	30/10/2018	1	1	. 0	1	. 1	0	0	0	0	1	completion in 2020/21.	n/a	n/a
				Land At Whitethorn														
				Ley												As development has commenced on the dwelling(s)		
DEC	DC/40/22224/511		These the s	Thorpe	00 /4 / 100/-	-			-							before April 2020, it is reasonable to assume	- (-	
B50	DC/18/03804/FUL	FUL permission	Thorpe Morieux	Morieux Land At Water	09/11/2018	3	3	1	2	3	0	0	0	0	3	completion in 2020/21.	n/a	n/a
				Farm														
				The Street												As development has commenced on the dwelling(s)		
B162	DC/18/03947/FUL	FUL permission	Baydon	Raydon IP7 5LW	09/11/2018	1			.	1			0			before April 2020, it is reasonable to assume completion in 2020/21.	n/a	n/a
B162	DC/ 10/03947/FUL	FUL PETITISSION	Raydon	Woodview	09/11/2018	1		. 0	1	1	0	0	0	0	1		n/a	n/a
				Nurseries														
				Hazel Shrub												As development has commenced on the dwelling(s)		
B82	DC/18/04196/FUL	FUL permission	Bentley	Bentley IP9 2DG	30/11/2018	1			.	1			0			before April 2020, it is reasonable to assume completion in 2020/21.	n/a	n/a
502	DC/ 10/04130/FUL		Бенцеу	11 3 200	50/11/2018	1		. 0	[_]	1	0	0	0	0	1		11/α	n/a
				Little Grange														
				Hadleigh Road												As development has commenced on the dwelling(s)		
B124	DC/18/02617/FUL	FUL permission	Higham	Higham CO7 6LD	30/11/2018	1	1	n	1	1	0	0	0	0	1	before April 2020, it is reasonable to assume completion in 2020/21.	n/a	n/a
5127	30/10/02017/10L	1 0 L per 111331011			50/11/2010	1			1	1 1	0	0	0	0		2000piction in 2020/21.	17.0	11 U

I		1	1	Valley Farm	ı			r	[l		
				Valley Farm Valley Road												As development has commenced on the dwelling(s)		
				Newton												before April 2020, it is reasonable to assume		
B158 D0	0C/18/00101/FUL	FUL permission	Newton	CO10 0QQ Land South Of	30/11/2018	1	1	0	1	1	0	0	0	0	1	completion in 2020/21.	n/a	n/a
				Wistons														
				The Street														
				Assington Sudbury												As development has commenced on the dwelling(s) before April 2020, it is reasonable to assume		
B74 D0	C/18/01894/FUL	FUL permission	Assington	CO10 5LW	04/12/2018	1	1	0	1	1	0	0	0	0		completion in 2020/21.	n/a	n/a
				Springhill														
				Pound Lane Capel St Mary														
				Ipswich												As development has commenced on the dwelling(s)		
				Suffolk												before April 2020, it is reasonable to assume		
B92 D0	0C/18/04477/FUL	FUL permission	Capel St Mary	IP9 2JB	17/12/2018	1	1	0	1	1	0	0	0	0	1	completion in 2020/21.	n/a	n/a
				Land Opposite														
				The Victorian														
				School														
				Old School Corner														
				Brettenham												As development has commenced on the dwelling(s)		
				Ipswich												before April 2020, it is reasonable to assume	,	
B89 D0	0C/18/03627/FUL	FUL permission	Brettenham	IP7 7PB Stutton	21/12/2018	1	1	0	1	1	0	0	0	0	1	completion in 2020/21.	n/a	n/a
				Methodist														
				Church														
				Manningtree Road														
				Road Stutton												As development has commenced on the dwelling(s)		
				Suffolk												before April 2020, it is reasonable to assume		
B169 D0	C/18/04522/FUL	FUL permission	Stutton	IP9 2RY	07/01/2019	1	1	0	1	1	0	0	0	0	1	completion in 2020/21.	n/a	n/a
				Lucerne Ipswich Road														
				Brantham														
				Manningtree												As development has commenced on the dwelling(s)		
			Duranthan	Suffolk	00/04/2012											before April 2020, it is reasonable to assume	. (- (-
B86 D0	0C/18/05001/FUL	FUL permission	Brantham	CO11 1PB Heath Farm	09/01/2019	1	1	0	1	1	0	0	0	0	1	completion in 2020/21.	n/a	n/a
				Waldingfield														
				Road														
				Acton Sudbury												As development has commenced on the dwelling(s)		
				Suffolk												before April 2020, it is reasonable to assume		
B70 D0	C/18/05085/FUL	FUL permission	Acton	CO10 0AG	14/01/2019	1	1	0	1	1	0	0	0	0		completion in 2020/21.	n/a	n/a
				Dutch														
				Dressage Finborough														
				Road														
				Hitcham												As development has commenced on the dwelling(s)		
B127 D0	0C/18/05208/FUL	FUL permission	Hitcham	Ipswich IP7 7LS	25/01/2019	1	1	n	1	1	0	0	0	0		before April 2020, it is reasonable to assume completion in 2020/21.	n/a	n/a
	-0, 10, 00200/10L	Por permission			25,01/2019	1	1	0	1	1	0		0	0	1			11/0
				Sudbury Post														
				Office														
				101 East Street Sudbury												As development has commenced on the dwelling(s)		
				Suffolk												before April 2020, it is reasonable to assume		
B68 D0	C/18/05471/FUL	FUL permission	Sudbury	CO10 1UT	29/01/2019	2	2	1	1	2	0	0	0	0		completion in 2020/21.	n/a	n/a
				Rosemary Church Lane														
				Brantham														
				Manningtree												As development has commenced on the dwelling(s)		
D 4 7	0 / 10 / 0 4070 / 51 **		Durath	Suffolk	20/04/2015	_		-	-							before April 2020, it is reasonable to assume	. (.	- (-
B47 D0	0C/18/04378/FUL	FUL permission	Brantham	CO11 1QD The Heathers	30/01/2019	3	3	2	1	3	0	0	0	0	3	completion in 2020/21.	n/a	n/a
				Crowcroft														
1				Road														
		1	1	Nedging With													1	
				Naughton												As development has commenced on the dwelling(c)		
			Nedging-with-													As development has commenced on the dwelling(s) before April 2020, it is reasonable to assume		

			-	lumber Ledes				· · · ·				-					1	
				Lynton Lodge Nayland Road														
				Bures St Mary														
				Bures												As development has commenced on the dwelling(s)		
				Suffolk												before April 2020, it is reasonable to assume		
B90	DC/18/04482/FUL	FUL permission	Bures St Mary	CO8 5BY	06/02/2019	1	1	0	1	1	0	0	0	0	1	completion in 2020/21.	n/a	n/a
				Land Adjacent														
				To 247														
				Bures Road												As development has commenced on the dwelling(s)		
				Great Cornard												before April 2020, it is reasonable to assume		
B58	DC/18/02197/FUL	FUL permission	Great Cornard	Suffolk	07/02/2019	2	2	2 1	1	2	0	0	0	0	2	completion in 2020/21.	n/a	n/a
				Orchard Way 141 New														
				Queens Road														
				Sudbury												As development has commenced on the dwelling(s)		
				Suffolk												before April 2020, it is reasonable to assume		
B44	DC/18/05513/FUL	FUL permission	Sudbury	CO10 1PJ	08/02/2019	4	4	L 2	2	4	0	0	0	0	4	completion in 2020/21.	n/a	n/a
				2A The Pot Kilns														
				Great Cornard														
				Sudbury												As development has commenced on the dwelling(s)		
				Suffolk												before April 2020, it is reasonable to assume		
B116	DC/18/05469/FUL	FUL permission	Great Cornard	CO10 0DY	28/02/2019	1	1	L 0	1	1	0	0	0	0	1	completion in 2020/21.	n/a	n/a
				New Barn														
				Valley Road												As development has commenced as the development		
				Newton Sudbury												As development has commenced on the dwelling(s) before April 2020, it is reasonable to assume		
B62	DC/19/00179/AGW	FUL permission	Newton	CO10 0QQ	06/03/2019	2	2	1	1	2	0	0	0	0	2	completion in 2020/21.	n/a	n/a
													-				.,	
				Little Close,														
				old hall lane,														
				cockfield , bury														
				st edmunds, suffolk. IP30												As development has commenced on the dwelling(s) before April 2020, it is reasonable to assume		
B104	DC/19/00296/FUL	FUL permission	Cockfield	OHQ	14/03/2019	1	1	0	1	1	0	0	0	0	1	completion in 2020/21.	n/a	n/a
510.	00,10,00200,102	r oz permission		Land Rear Of	11/00/2025	-		· · ·		-							, a	
				Millstone														
				Brent Mill												As development has commenced on the dwelling(s)		
	/ / /			Drive									-			before April 2020, it is reasonable to assume		
B88	DC/19/00898/FUL	FUL permission	Brent Eleigh	Brent Eleigh	11/04/2019	1	1	. 0	1	1	0	0	0	0	1	completion in 2020/21.	n/a	n/a
				Larchwood Larchwood														
				Close														
				Sproughton														
				Ipswich												As development has commenced on the dwelling(s)		
				Suffolk												before April 2020, it is reasonable to assume	,	,
B35	DC/19/00526/FUL	FUL permission	Sproughton	IP2 0DA	25/04/2019	6	6	5	1	6	0	0	0	0	e	completion in 2020/21.	n/a	n/a
				Land Brantham Hill												As development has commenced on the dwelling(s)		
				Brantham												before April 2020, it is reasonable to assume		
B87	DC/18/01383/FUL	FUL permission	Brantham	Suffolk	09/05/2019	1	1	l o	1	1	0	0	0	0	1	completion in 2020/21.	n/a	n/a
				Land South Of														
				10 The														
				Gurdons														
				10 The Gurdons														
				The Street												As development has commenced on the dwelling(s)		
				Assington												before April 2020, it is reasonable to assume		
B39	DC/19/01570/FUL	FUL permission	Assington	CO10 5LW	24/06/2019	4	4	4 3	1	4	0	0	0	0	4	completion in 2020/21.	n/a	n/a
				The Hillarys														
				Manningtree Road												As development has commenced on the dwelling(s)		
				Road Stutton												before April 2020, it is reasonable to assume		
B170	DC/19/02220/FUL	FUL permission	Stutton	IP9 2SW	27/06/2019	1	1	l o	1	1	0	0	0	0	1	completion in 2020/21.	n/a	n/a
-	, .,,			Barn North	,,	-				-		5						,-
				West Of Low														
				Street														
				Glemsford														
				Sudbury Suffolk												As development has commenced on the dwelling(s) before April 2020, it is reasonable to assume		
B48	DC/19/02165/FUL	FUL permission	Glemsford	CO10 7QF	02/07/2019	3	3		3	3	0	0	0	0	3	completion in 2020/21.	n/a	n/a
2.3	- 0, 10, 02100,102		0.0.131010	0010701	52/07/2015	5	J	1 Y	3	5	5	0	5	0				

		1														T	
				2 Coronation Rise													
				Great													
				Waldingfield Sudbury													
				Suffolk											As development has commenced on the dwelling(s) before April 2020, it is reasonable to assume		
118	DC/18/04072/FUL	FUL permission	Great Waldingfield		03/07/2019	2	1	0	1	1	0	o	0	o	1 completion in 2020/21.	n/a	n/a
				The Granary													
				37 Walnut Tree Lane													
				Sudbury											As development has commenced on the dwelling(s)		
				Suffolk											before April 2020, it is reasonable to assume		
179	DC/19/02733/FUL	FUL permission	Sudbury	CO10 1BD	02/08/2019	2	1	0	1	1	0	0	0	0	1 completion in 2020/21.	n/a	n/a
				58 Vicarage Lane													
				Acton											As development has commenced on the dwelling(s)		
71	DC/10/02526/5U	FUL a consisting	A	Suffolk	00/00/2010	1	1			1			0		before April 2020, it is reasonable to assume		
571	DC/19/02536/FUL	FUL permission	Acton	CO10 0UQ	08/08/2019	1	1	0	1	1	0	0	0	0	1 completion in 2020/21.	n/a	n/a
				Plot 9 Scossels													
				Glemsford											As development has commenced on the dwelling(s)		
8115	DC/19/03301/FUL	FUL permission	Glemsford	Suffolk CO10 7UR	20/08/2019	1	1	0	1	1	0	0	0	0	before April 2020, it is reasonable to assume 1 completion in 2020/21.	n/a	n/a
	-,,			Land To The			-										
				South Of													
				Gardeners Cottage													
				Hall Road											As development has commenced on the dwelling(s)		
				Chelsworth											before April 2020, it is reasonable to assume		
397	DC/18/03066/FUL	FUL permission	Chelsworth	Suffolk	28/08/2019	1	1	0	1	1	0	0	0	0	1 completion in 2020/21.	n/a	n/a
				The Haybarn Church Road													
				Milden													
				Ipswich Suffolk											As development has commenced on the dwelling(s)		
3150	DC/19/03166/FUL	FUL permission	Milden	Suffork IP7 7AH	05/09/2019	1	1	0	1	1	0	0	0	0	before April 2020, it is reasonable to assume 1 completion in 2020/21.	n/a	n/a
	0 0/ 10/ 00 100/ . 01	r or permission		Land South Of	00,00,2020	-	-		-	-						, a	, a
				Maxton &													
				Russets The Street											As development has commenced on the dwelling(s)		
				Assington											before April 2020, it is reasonable to assume		
375	DC/19/03504/FUL	FUL permission	Assington	CO10 5LN	20/09/2019	1	1	0	1	1	0	0	0	0	1 completion in 2020/21.	n/a	n/a
				Innisfree Estuary													
				Crescent													
				Shotley													
				Ipswich											As development has commenced on the dwelling(s)		
164	DC/19/02229/FUL	FUL permission	Shotley	Suffolk IP9 1QA	20/09/2019	1	1	0	1	1	0	0	0	0	before April 2020, it is reasonable to assume 1 completion in 2020/21.	n/a	n/a
				41 Bear Street													
				Nayland With													
				Wissington Colchester											As development has commenced on the dwelling(s)		
			Nayland-with-	Suffolk											before April 2020, it is reasonable to assume		
153	DC/19/02425/FUL	FUL permission	Wissington	CO6 4HX	04/10/2019	1	1	0	1	1	0	0	0	0	1 completion in 2020/21.	n/a	n/a
				Land Adj The Pippins													
				Calais Street													
				Boxford													
				Sudbury Suffolk											As development has commenced on the dwelling(s) before April 2020, it is reasonable to assume		
85	DC/19/03791/FUL	FUL permission	Boxford	CO10 5JA	08/10/2019	1	1	0	1	1	0	0	0	0	1 completion in 2020/21.	n/a	n/a
	,			Old													
				Buckenham Hall School													
				Hall School Brettenham													
				Park													
				Brettenham													
				Ipswich Suffolk											As development has commenced on the dwelling(s) before April 2020, it is reasonable to assume		
36	DC/18/03832/FUL	FUL permission	Brettenham	IP7 7PH	17/10/2019	7	5	5	0	5	0	0	0	0	5 completion in 2020/21.	n/a	n/a

	•	-															•	
				Plot 2 Land														
				Adjoining														
				Windwards Bury Road														
				Lavenham														
				Sudbury												As development has commenced on the dwelling(s)		
				Suffolk												before April 2020, it is reasonable to assume		
B133	DC/19/04285/FUL	FUL permission	Lavenham	CO10 9QG	19/11/2019	1	1	0	1	. 1	0	0	0	o o		completion in 2020/21.	n/a	n/a
				Plot 1 Land														
				Adjoining														
				Windwards														
				Bury Road														
				Lavenham														
				Sudbury Suffolk												As development has commenced on the dwelling(s)		
B134	DC/19/04286/FUL	FUL permission	Lavenham	CO10 9QG	19/11/2019	1	1	0	1	1	0	0				before April 2020, it is reasonable to assume completion in 2020/21.	n/a	n/a
B134	DC/13/04280/10L	I OL permission	Lavennam	010 900	15/11/2015	1			-	1	0	0					11/ a	11/ d
				Part Garden Of														
				39 Aldham														
				Road														
				Hadleigh												As development has commenced on the dwelling(s)		
1				Suffolk												before April 2020, it is reasonable to assume		
B59	DC/19/04937/FUL	FUL permission	Hadleigh	IP7 6BL	13/12/2019	2	2	1	1	. 2	0	0	(0 0	2	completion in 2020/21.	n/a	n/a
				Land South														
				East Of														
				Queens Close												As development has commenced on the dwelling(s)		
B190	DC/19/05542/FUL	ELII permission	Sudhurs	Sudbury Suffolk	08/01/2020	4			4	4						before April 2020, it is reasonable to assume completion in 2020/21.	n/a	n/a
B180	DC/13/05542/FUL	FUL permission	Sudbury	Suffolk	08/01/2020	1	1	0	1	1	0	0	-	0	1		n/a	n/a
				The Heath														
				Tattingstone														
				Ipswich												As development has commenced on the dwelling(s)		
				Suffolk												before April 2020, it is reasonable to assume		
B45	DC/19/05070/FUL	FUL permission	Tattingstone	IP9 2LX	05/02/2020	5	4	4	C	4	0	0	0	0 0		completion in 2020/21.	n/a	n/a
			1	The Old Dairy														
				East Bergholt														
				Place														
				Mill Road														
				East Bergholt														
				Colchester Suffolk												As development has commenced on the dwelling(s)		
B109	DC/20/00052/FUL	FUL permission	East Bergholt	CO7 6UP	02/03/2020	1	1		1	1	0					before April 2020, it is reasonable to assume completion in 2020/21.	n/2	n/a
		FOL permission	East Bergholt	C07 80P	02/03/2020	1		<u> </u>	1	<u> </u>	0	0	<u> </u>	<u> </u>	1		n/a	11/ d
Non-major:	Reserved Matters			Land To The				1		1			r –	T			1	
				North Of														
				The Street												As development has commenced on the dwelling(s)		
				Raydon												before April 2020, it is reasonable to assume		
B184	DC/19/05042/RES	RES permission	Raydon	Suffolk	17/12/2019	9	9	6	3	7	2	0	0	o o			n/a	n/a
			1	Land West Of														
				The Drift														
				The Street												As development has commenced on the dwelling(s)		
	n // c/pppp=/===			Capel St Mary	10/1-1/											before April 2020, it is reasonable to assume	1,	,
B185	B /16/00980/RES	RES permission	Capel St Mary	Suffolk	12/09/2016	8	8	1	7	8	0	0	(0	8	completion in 2021/22 applying a COVID discount.	n/a	n/a
				Land South Of														
			1	Jupiter Great Green												As development has commenced on the dwelling(s)		
				Cockfield												before April 2020, it is reasonable to assume		
B192	B /17/00988/RES	RES permission	Cockfield	Suffolk	12/08/2017	5	3	3	n	3	0	0	(0 0		completion in 2020/21.	n/a	n/a
5152	- / 2. / 00000 / NEO			Land adjacent	12,00,2017	J	3		C.	3	0	0						
				Meadow View,												As development has commenced on the dwelling(s)		
				Melford Road,												before April 2020, it is reasonable to assume		
B191	DC/17/05967/RES	RES permission	Acton	Acton	07/02/2018	3	3	0	3	3	0	0	(0 0		completion in 2020/21.	n/a	n/a
				Linkfield														
				Hazel Shrub														
				Bentley														
				Ipswich												As development has commenced on the dwelling(s)		
D105	DC/10/02020/255	DEC	Denti	Suffolk	42/07/2004				-					_		before April 2020, it is reasonable to assume	- (-	
B195	DC/18/02029/RES	RES permission	Bentley	IP9 2DG	12/07/2018	1	1	0	1	1	0	0	(0	1	completion in 2020/21.	n/a	n/a
				Ceylon House														
				Raydon Road Hintlesham														
				Ipswich												As development has commenced on the dwelling(s)		
				Suffolk												before April 2020, it is reasonable to assume		
B197	DC/18/01782/RES	RES permission	Hintlesham	IP8 3QH	20/07/2018	1	1	0	1	. 1	0	0	0	o 0		completion in 2020/21.	n/a	n/a
	1 · · · · · · ·		1			_				_				-		· · ·	1	1 ·

	1	1	•	· · · ·		r			.							1	1
				Hope House Cross Green													
				Cockfield													
				Bury St													
				Edmunds											As development has commenced on the dwelling(s)		
				Suffolk					1						before April 2020, it is reasonable to assume		
B189	DC/18/02911/RES	RES permission	Cockfield	IP30 OLG	28/08/2018	5		4	0) 4	0	0	0	0	4 completion in 2020/21.	n/a	n/a
				Land North Of													
				Assington Barn					1								
				The Street					1						As development has commenced on the dwelling(s)		
				Assington					1						before April 2020, it is reasonable to assume		
B193	DC/18/03151/RES	RES permission	Assington	Suffolk	07/09/2018	1	1	. 0	1	. 1	0	0	0	0	1 completion in 2020/21.	n/a	n/a
				Land South													
				West Of Mill					1								
				Cottage White Horse					1								
				Hill					1						As development has commenced on the dwelling(s)		
				Tattingstone					1						before April 2020, it is reasonable to assume		
B200	DC/18/03492/RES	RES permission	Tattingstone	Suffolk	04/10/2018	1	1	0	1	. 1	0	0	0	0	1 completion in 2020/21.	n/a	n/a
				The Bungalow					1								
				Harpers Hill					1								
				Nayland With Wissington					1								
				Colchester					1						As development has commenced on the dwelling(s)		
			Nayland-with-	Suffolk					1						before April 2020, it is reasonable to assume		
B188	DC/18/01869/RES	RES permission	Wissington	CO6 4NT	07/12/2018	5	5	4	1	. 5	0	0	0	0	 completion in 2020/21.	n/a	n/a
				Land Between													
				Manor Farm					1								
				And Fairview Duke Street											As development has commenced on the dwelling(s)		
				Hintlesham					1						before April 2020, it is reasonable to assume		
B187	DC/19/00184/RES	RES permission	Hintlesham	Suffolk	14/03/2019	6	e	0	f	6 6	0	0	0	0	 5 completion in 2020/21.	n/a	n/a
				Land to the													
				north of					1								
				Brookfields					1								
				Barracks Road Assington											As development has commenced on the dwelling(s) before April 2020, it is reasonable to assume		
B194	DC/19/01825/RES	RES permission	Assington	CO10 5LP	06/06/2019	1	1	0	1	1	0	0	0	0	1 completion in 2020/21.	n/a	n/a
5134	DC/15/01025/1125	RES permission	Assington	010 56	00/00/2015			0				0	0	0		11/4	11/0
				Stows Cottage					1								
				Upper Street													
				Layham					1								
				Ipswich					1						As development has commenced on the dwelling(s)		
B199	DC/19/00717/RES	RES permission	Layham	Suffolk IP7 5JZ	14/06/2019	1	1	0		1	0	0	0	0	before April 2020, it is reasonable to assume completion in 2020/21.	n/a	n/a
5155	DC/13/00/17/1123		Laynan	Glenhaven	14/00/2013			0				0	0			11/4	iiya
				Silver Hill					1								
				Hintlesham					1								
				Ipswich					1						As development has commenced on the dwelling(s)		
P109	DC/10/02467/055	DEC normission	Hintlacham	Suffolk	20/00/2010			_					-		before April 2020, it is reasonable to assume completion in 2020/21.	2/2	n/2
B198	DC/19/03467/RES	RES permission	Hintlesham	IP8 3NJ Land East Of	20/09/2019	1	1	0	1	1	0	0	0	0	completion in 2020/21.	n/a	n/a
				The Street					1						As development has commenced on the dwelling(s)		
				Assington					1						before April 2020, it is reasonable to assume		
B186	DC/19/03510/RES	RES permission	Assington	CO10 5LH	04/11/2019	6	6	5	1	6	0	0	0	0	5 completion in 2020/21.	n/a	n/a
				St Gregorys													
				Church Hall					1								
				Prince Street Sudbury					1						As development has commenced on the dwelling(s)		
				Suffolk					1						before April 2020, it is reasonable to assume		
B190	DC/19/02055/RES	RES permission	Sudbury	CO10 2HT	06/11/2019	4	4	0	4	4	0	0	0	0	4 completion in 2020/21.	n/a	n/a
			· ·	Plot 2													
				Holly Cottage					1								
				Old London					1								
				Road					1								
			Copdock &	Copdock And Washbrook					1						As development has commenced on the dwelling(s) before April 2020, it is reasonable to assume		
B196	DC/19/05739/RES	RES permission	Washbrook	Suffolk	05/02/2020	1	1	0	1	1	0	0	0	0	1 completion in 2020/21.	n/a	n/a
	Permitted Development	- P						· · · · ·		-				· · · ·			
				Hill Farm													
				The Street					1								
				Assington					1								
		1	1	Sudbury		1		1	1						As development has commenced on the dwelling(s)	1	
									1								
B201	DC/19/02753/AGD	Prior Approval (Agri)	Assington	Suffolk CO10 5LH	11/07/2019	2		, , , , , , , , , , , , , , , , , , , ,	1	3	0	0	0	0	before April 2020, it is reasonable to assume completion in 2020/21.	n/a	n/a

			1	Dorronogo					r							1	-
				Parsonage Barn													
				Parsonage											As development has commenced on the dwelling(s)		
				Lane											before April 2020, it is reasonable to assume		
3207	B /17/00102/AGD	Prior Approval (Agri)	Chelsworth	Chelsworth	09/06/2017	1	1	о	1	1	0	0	0	0	1 completion in 2020/21.	n/a	n/a
									1								
				Pond Hall Farm													
				Bentley Hall													
				Road											As development has commenced on the dwelling(s) before April 2020, it is reasonable to assume		
B204	DC/17/02077/AGD	Prior Approval (Agri)	Bentley	Bentley IP9 2LR	12/07/2017	1	1	0	1	1	0	0	0	0	1 completion in 2020/21.	n/a	n/a
D204	DC/17/02077/AGD		bentiey	Barn On Land	12/07/2017		1	0					0	0		11/ d	iiy a
				At Springhill											As development has commenced on the dwelling(s)		
				Pound Lane											before April 2020, it is reasonable to assume		
B206	DC/17/02384/AGD	Prior Approval (Agri)	Capel St Mary	IP9 2JB	07/08/2017	1	1	0	1	1	0	0	0	0	1 completion in 2020/21.	n/a	n/a
				Barns At Mill													
				Hill Farm													
				Shepherds													
				Lane Glemsford											As development has commenced on the dwelling(s) before April 2020, it is reasonable to assume		
B202	DC/17/03959/AGD	Prior Approval (Agri)	Glemsford	CO10 7PU	09/11/2017	3	2	2	0	2	0	0	0	0	2 completion in 2020/21.	n/a	n/a
								_					-	-			
1				Guildhall Farm,													
				Sudbury Road											As development has commenced on the dwelling(s)		
				Long Melford											before April 2020, it is reasonable to assume		
B216	DC/17/04477/AGD	Prior Approval (Agri)	Long Melford	CO10 9HE	10/11/2017	1	1	0	1	1	0	0	0	0	 1 completion in 2020/21.	n/a	n/a
				Farman Diagona													
				Former Piggery High Street													
				Farm													
				Church Road													
				Little											As development has commenced on the dwelling(s)		
				Waldingfield											before April 2020, it is reasonable to assume		
B214	DC/18/00281/AGD	Prior Approval (Agri)	Little Waldingfield	CO10 0SS	04/04/2018	1	1	0	1	1	0	0	0	0	1 completion in 2020/21.	n/a	n/a
1																	
				Barn southwest of													
				Waldegrave													
				Farm													
				Lawshall Road													
				Hartest											As development has commenced on the dwelling(s)		
				Suffolk IP29											before April 2020, it is reasonable to assume		
B211	DC/19/02015/AGD	Prior Approval (Agri)	Hartest	4EA	26/06/2019	1	1	0	1	1	0	0	0	0	1 completion in 2020/21.	n/a	n/a
				Dodnash Fruit													
				Farm													
				Hazel Shrub Bentley													
				lpswich											As development has commenced on the dwelling(s)		
				Suffolk											before April 2020, it is reasonable to assume		
B205	DC/19/03023/AGD	Prior Approval (Agri)	Bentley	IP9 2DF	13/09/2019	1	1	о	1	1	0	0	0	0	1 completion in 2020/21.	n/a	n/a

Category A	- Not Commenced															
	PP Reference	Planning	Parish	Site Address	Date of	Dwellings	Net	2020/21	2021/22	2022/22	2022/24	2024/25	Tatal	Councille Account of Dolivershility	Conclusion	Droforme Deturn?
Site Ref.	Planning permission	Permission			Approval	Approved	Dwellings	2020/21	2021/22	2022/23	2023/24	2024/25	Total	Council's Assessment of Deliverability	Conclusion	Proforma Return?
		FUL permission	Shotley	Former HMS Ganges Site, Shotley Gate	18/12/2015	285	285	0	33	33	33	33		5 year permission that expires on 18/12/20. Various applications approved to discharge conditions, and pre-commencement s106 obligations including the first education payment to the County Council which has been paid. Recent application approved for NMA on 30/01/20 (ref. DC/20/00117). Overall, the Council is satisfied this is a deliverable site.		~
B221	B /15/00673/FUL	FUL permission	East Bergholt	Land North West Of, Moores Lane, East Bergholt	23/11/2017	144	144	0	0	33	33	33		This site has been awaiting the outcome of a Judicial Review as of the base date. The Council were satisfied that the site would be deliverable as of the base date. The Supreme Court have dismissed the JR and there are now no impediments to delivery. We have assumed an additional year lead-in time.	Deliverable	~
B223	B /17/00003/FUL	FUL permission	Bentley	Oakleigh Capel Road Bentley Ipswich IP9 2DW	27/03/2018	16	16	() 13	3		D C		Assumed longer lead-in time given COVID-19 Lockdown with completions from 01/04/21. Median build-rates have been applied.	Deliverable	~
B224	B /16/00802/FUL	FUL permission	Copdock & Washbrook		10/08/2017	15	15	() 13	2				Current applications to discharge conditions awaiting determination (ref. DC/20/01807) and MMA (ref. DC/20/02118).	Deliverable	~
		FUL permission	East Bergholt	Land South of Gatton House Hadleigh Road East Bergholt	10/11/2017	10	10	0	0	10	0	0		This site has been awaiting the outcome of a Judicial Review as of the base date. The Council were satisfied that the site would be deliverable as of the base date. The Supreme Court have dismissed the JR and there are now no impediments to delivery. We have assumed an additional year lead-in time.	Deliverable	
	DC/18/03615/RES	RES permission	Lavenham	Land North West And South West Of Norman Way Lavenham Suffolk	19/12/2018	25	25) 13	12	(25	Various applications to discharge conditions pre and post base date. Most recent application validated on 01/07/20. Assumed longer lead-in time given COVID-19 Lockdown with completions from 01/04/21. Median build-rates have been applied.	Deliverable	~
B228	DC/19/01634/RES	RES permission	Chelmondis ton	Land Adjacent Woodlands Main Road Chelmondist on IP9 1DW	19/07/2019	24	24	(0 13	11	(Assumed longer lead-in time given COVID-19 Lockdown with completions from 01/04/21. Median build-rates have been applied.	Deliverable	~

1			1	1	, i				1			_	_	-	1	1 1
В229	DC/19/01463/RES	RES permission	Monks Eleigh	Site Of Former Monks Eleigh C P School Churchfield Monks Eleigh Colchester Suffolk IP7 7JH Russetts Hadleigh		17	17	() 1	3	4	0	0 1	Applications to discharge various conditions approved. Assumed longer lead-in time given COVID-19 Lockdown with completions from 7 01/04/21. Median build-rates have been applied. Assumed longer lead-in time given COVID-19 Lockdown with completions from 01/04/21.	Deliverable	~
B509	DC/18/03636/RES	RES permission	Sproughton	Road	30/11/2018	16	15	() 1	.3	2	0	0 1	5 Median build-rates have been applied.	Deliverable	~
Non-Major	Full Planning permis	sion		•	•										•	•
B263	B /16/01261/FUL	FUL permission	Great Waldingfiel	Brandeston Hall, Lavenham Road CO10 0TG	21/04/2017	3	3			3	0	0	0	Assumed development will commence in the next financial year with completions following in 3 2021/22.	n/a	n/a
			u	Abbey Farm, Bury Road,			<u> </u>			3	0			Assumed development will commence in the next financial year with completions following in		
B311	B /17/00379/FUL	FUL permission	Cockfield	IP30 OLB	26/04/2017	1	1	(D	1	0	0	0	1 2021/22.	n/a	n/a
B278	B /17/00144/FUL	FUL permission	Hadleigh	Sydney Brown Court Tayler Road Hadleigh	27/04/2017	2	2	(0	2	0	0	0 :	Assumed development will commence in the next financial year with completions following in 2 2021/22.	n/a	n/a
B329	B /17/00109/FUL	FUL permission	Hadleigh	81 High Street Hadleigh Ipswich IP7 5EA	27/04/2017	1	1	(0	1	0	0	0 :	Assumed development will commence in the next financial year with completions following in 1 2021/22.	n/a	n/a
B351	B /17/00258/ROC	FUL permission	Lawshall	Coopers Farm Melford Road Lawshal IP29 4PX	10/05/2017	1	1	(þ	1	0	0	0	Assumed development will commence in the next financial year with completions following in 1 2021/22.	n/a	n/a
В340	B /17/00932/FUL	FUL permission	Hartest	Land North Of 1 Brockley Road Hartest Suffolk	11/05/2017	1	1	(1	0	0	0	Assumed development will commence in the next financial year with completions following in 1 2021/22.	n/a	n/a
			East	Rosemary Rectory Hill East Bergholt Colchester						1	0	0		Assumed development will commence in the next financial year with completions following in		
B317	B /17/00917/FUL	FUL permission	Bergholt	CO7 6TH 44 High Street Hadleigh	26/05/2017	1	1	(1	0	0		1 2021/22. Assumed development will commence in the next financial year with completions following in		n/a
B330	B /17/00426/FUL	FUL permission	Hadleigh	IP7 5AB	05/06/2017	1	1	()	1	0	0	0	1 2021/22.	n/a	n/a
B331	B /17/00948/FUL	FUL permission	Hadleigh	Sunnybank Lady Lane Hadleigh IP7 6AF	08/06/2017	1	1	(1	0	0	0	Assumed development will commence in the next financial year with completions following in 1 2021/22.	n/a	n/a

i -		1	T	15 Market				1									
				Hill											Assumed development will commence in the next		
				Sudbury											financial year with completions following in		
B252	B /17/00247/FUL	FUL permission	Sudbury	CO10 2EA	09/06/2017	4	4)	4	0	0	0			n/a	n/a
	_ / _ / / • • _ · · / • • =			Caravan,	,,							-			,:		
				Wheldons													
				Fruit Farm,													
				Joes Road,											Assumed development will commence in the next		
				Newton,											financial year with completions following in		
B368	B /17/01072/LCE	FUL permission	Newton	CO10 0QE	22/06/2017	1	1	(0	1	0	0	0	1	2021/22.	n/a	n/a
				Part side-gdn											Assumed development will commence in the next		
B300	B /17/01075/FUL	FUL permission	Capel St	Sylvan Leas, The Street	07/07/2017	1	1			1	0	0			financial year with completions following in 2021/22.	n/n	n/2
6300	B/1//010/5/FUL	FUL permission	Mary	20 Market	07/07/2017	1	1		,	1	0	0	0	1	2021/22.	n/a	n/a
				Hill											Assumed development will commence in the next		
				Sudbury											financial year with completions following in		
B382	B /17/00235/FUL	FUL permission	Sudbury	CO10 2EA	21/07/2017	1	1	(D	1	0	0	0			n/a	n/a
	-			Victoria Hall	-												
				39 New													
				Street											Assumed development will commence in the next		
				Sudbury		_	_			_					financial year with completions following in		,
B245	B /16/00956/FUL	FUL permission	Sudbury	CO10 1JB	03/08/2017	5	5	()	5	0	0	0	5	2021/22.	n/a	n/a
				Roundwood													
				House Windsor													
				Green													
				Cockfield													
				Bury St											Assumed development will commence in the next		
				, Edmunds											financial year with completions following in		
B312	B /16/01157/FUL	FUL permission	Cockfield	IP30 OLY	18/09/2017	1	1	(D	1	0	0	0	1	2021/22.	n/a	n/a
				Potash Farm													
				Cockfield													
				Road													
			-	Thorpe											Assumed development will commence in the next		
0202			Thorpe	Morieux	12/10/2017	1	1			1	0	0			financial year with completions following in	n/n	n/2
B392	DC/17/03940/OFD	FUL permission	Morieux	IP30 0NG Kentish	13/10/2017	1	1	(,	1	0	0	0	T	2021/22.	n/a	n/a
				Lodge													
				Stour Street													
				Sudbury											Assumed development will commence in the next		
				Suffolk											financial year with completions following in		
B383	DC/17/03884/FUL	FUL permission	Sudbury	CO10 2AY	31/10/2017	1	1	(D	1	0	0	0	1	2021/22.	n/a	n/a
				25 Nayland													
				Road													
			Duran Ci	Bures St											Assumed development will commence in the next		
P200	DC/17/03257/FUL	ELIL pormission	Bures St	Mary	02/11/2017	1	4			1	0	0			financial year with completions following in	n/2	nla
B299	DC/1//0325//FUL	FUL Permission	Mary	CO8 5BX Land	03/11/2017	1	1	(1	0	0	0	1	2021/22.	n/a	n/a
				Adjacent to 2													
				Victoria													
				Cottages													
				Duke Street											Assumed development will commence in the next		
				Hintlesham											financial year with completions following in		
B343	DC/17/03446/FUL	FUL permission	Hintlesham	IP8 3PP	14/11/2017	1	1	(D	1	0	0	0	1	2021/22.	n/a	n/a

1	r		1						1					1	
B380	DC/17/03445/FUL	FUL permission	Stutton	The Old Telephone Exchange, Holbrook Road, Stutton	24/11/2017	1	1	c	1	0	0	0	Assumed development will commence in the next financial year with completions following in 1 2021/22.	n/a	n/a
				Old Hamlet Wine And Spice Co Maltings Farm Cottage Thorpe Morieux									Assumed development will commence in the next financial year with completions following in		
B393	DC/17/05072/OFD	FUL permission	Morieux	IP30 ONG	29/11/2017	1	1	C	1	0	0	0	1 2021/22.	n/a	n/a
				Foresters Arms Main Road Chelmondist on Ipswich Suffolk									Assumed development will commence in the next financial year with completions following in		
B255	DC/17/04302/FUL	FUL permission	ton	IP9 1DY	04/12/2017	3	3	C	3	0	0	0	3 2021/22.	n/a	n/a
B259	B /17/01002/FUL	FUL permission		Silk Factory Chequers Lane Glemsford CO10 7PW	04/12/2017	3	3	ſ	3	0	0	0	Assumed development will commence in the next financial year with completions following in 3 2021/22.	n/a	n/a
				Land North Of Ivy Farm Chapel Road Cockfield					-				Assumed development will commence in the next financial year with completions following in		
B238	DC/17/03011/FUL		Cockfield	IP30 OHE The Bungalow The Street Lindsey	08/12/2017	6	6	C	6	0	0	0	6 2021/22. Assumed development will commence in the next financial year with completions following in		n/a
B357	DC/17/03751/FUL	FUL permission	Little	IP7 6PU The Grange The Street Little Waldingfield	21/12/2017	2	1	C	2	0	0	0	2 2021/22. Assumed development will commence in the next financial year with completions following in	n/a	n/a
B360	DC/17/05333/FUL	FUL permission		CO10 0SG Land Adjacent To Church House, The Street, Kettlebaston,	21/12/2017	1	1	C	1	0	0	0	1 2021/22. Assumed development will commence in the next financial year with completions following in	n/a	n/a
B350	DC/17/06303/FUL	FUL permission	n	Ipswich	08/01/2018	1	1	C	1	0	0	0	1 2021/22.	n/a	n/a
B361	DC/17/05474/FUL		Long Melford	50 High Street Long Melford CO10 9DD		1	1	C	1	0	0	0	Assumed development will commence in the next financial year with completions following in 1 2021/22.		n/a
B373	DC/17/03738/FUL	FUL permission		32 Blake Avenue,Shotl ey Gate, IP9 1RL	12/01/2018	1	1	C	1	0	0	0	Assumed development will commence in the next financial year with completions following in 1 2021/22.	n/a	n/a

1			1	Conital Stud	1			1						1		
				Capitol Stud Farm												
				Pond Hall												
				Road										Assumed development will commence in the next		
				Hadleigh										financial year with completions following in		
B332	DC/17/05847/FUL	FUL permission	Hadleigh	IP7 5PS	02/02/2018	1	1	0	1	0	0	0			n/a	n/a
				Land												
				Opposite												
				Stutton CEVC												
				School												
				Holbrook										Assumed development will commence in the next financial year with completions following in		
B240	B /17/00406/FUL	FUL permission	Stutton	Road Stutton	06/02/2018	6	6	0	6	0	0				n/a	n/a
B240	B/1//00400/FOL	FOL PETTISSION	Stution	The Firs	00/02/2018	0	0		0	0			, (2021/22.	ny a	li/d
				21 Kings Hill												
				Great										Assumed development will commence in the next		
			Great	Cornard										financial year with completions following in		
B323	DC/17/05653/FUL	FUL permission	Cornard	CO10 0EH	23/02/2018	1	1	0	1	0	0	0	1	2021/22.	n/a	n/a
				Farm												
				Buildings												
				Hill Farm												
				Lavenham										Assumed development will commence in the next		
B270	B /16/01537/FUL	FUL permission	Brent Eleigh	Road Brent Eleigh	01/03/2018		2				0			financial year with completions following in 2021/22.	n/a	n/a
BZ70	B/10/01537/FUL	FOL permission	Eleigh	lvydene	01/03/2018	2	2	0	Ζ	0	U		2	2021/22.	n/a	II/d
				The Tye												
				Lindsey												
				lpswich										Assumed development will commence in the next		
				Suffolk										financial year with completions following in		
B358	DC/17/04868/FUL	FUL permission	Lindsey	IP7 6PP	02/03/2018	1	1	0	1	0	0	0) 1	.2021/22.	n/a	n/a
				Land												
				Adjacent To												
				11 Weavers												
				Lane Sudbury										Assumed development will commence in the next financial year with completions following in		
B384	DC/17/06300/FUL	FLIL permission	Sudbury	CO10 2EZ	07/03/2018	1	1	0	1	0	0				n/a	n/a
5304	50/17/00300/FOL	r o'e permission	Juabary	The Cottage	07703/2018		1			0	U					nya
				Grove Road												
				Bentley										Assumed development will commence in the next		
				Suffolk										financial year with completions following in		
B290	DC/18/00163/FUL	FUL permission	Bentley	IP9 2DD	20/03/2018	1	1	0	1	0	0	0) 1	2021/22.	n/a	n/a
				Fen Cottage												
				Brent Eleigh												
				Road, Monks Eleigh												
				lpswich										Assumed development will commence in the next		
			Monks	Suffolk										financial year with completions following in		
B364	DC/18/00621/FUL	FUL permission		IP7 7JG	28/03/2018	1	1	0	1	0	0	0) 1		n/a	n/a
	-, -, -, -, -, -, -, -, -, -, -, -, -, -	P		Tawnys	.,,		-		-					<u> </u>	· ·	, -
				Lower Street												
				Stutton												
				Ipswich										Assumed development will commence in the next		
				Suffolk										financial year with completions following in	,	,
B381	DC/17/06310/FUL	FUL permission	Stutton	IP9 2SQ	28/03/2018	1	1	0	1 1	0	0	(1	2021/22.	n/a	n/a

1		1	-	1	· · · · ·										r	
B366	DC/17/05322/FUL	FUL permission	Nayland-		29/03/2018	1	1		0	1	0	0	0	Assumed development will commence in the next financial year with completions following in 1 2021/22.	n/a	n/a
				5 Station Road Hadleigh Ipswich Suffolk										Assumed development will commence in the next financial year with completions following in		
B333	DC/18/00636/OUT	FUL permission	Hadleigh	IP7 5JF	10/04/2018	1	1	(0	1	0	0	0	1 2021/22.	n/a	n/a
B242	DC/18/00905/FUL	FUL permission		Land Adjacent To 34 Gaol Lane Sudbury Suffolk	27/04/2018	6	6		0	6	0	0	0	Assumed development will commence in the next financial year with completions following in 6 2021/22.	n/a	n/a
В356	DC/18/01012/FUL	FUL permission		Dovecote Cottage Upper Street Layham Ipswich Suffolk IP7 5JX	08/05/2018	1	1		0	1	0	0	0	Assumed development will commence in the next financial year with completions following in 1 2021/22.	n/a	n/a
6330	DC/18/01012/F0L	FOL permission	Laynann	Hillcrest	08/03/2018	1	1	· · · · · ·	0	1		0	0	1 2021/22.	i i / d	iiya
B345	DC/18/00657/FUL	FUL permission	Hitcham	The Causeway Hitcham Ipswich Suffolk IP7 7NF	11/05/2018	1	1		0	1	0	0	0	Assumed development will commence in the next financial year with completions following in 1 2021/22.	n/a	n/a
B264	DC/17/03712/FUL	FUL permission		Harkstead Barn Brick Kiln Road Harkstead IP9 1BH	18/05/2018	3	3		o	3	0	0	0	Assumed development will commence in the next financial year with completions following in 3 2021/22.	n/a	n/a
B276	DC/18/01084/FUL	FUL permission	Erwarton	Land Adjacent To Postiche The Street Erwarton IP9 1LN	22/05/2018	2	2		0	2	0	0	0	Assumed development will commence in the next financial year with completions following in 2 2021/22.	n/a	n/a
B365	DC/18/01387/FUL			Former Rushbrooks Nursery Site The Street Monks Eleigh Suffolk IP7 7AU		1	1		0	1	0	0	0	Assumed development will commence in the next financial year with completions following in 1 2021/22.		n/a
B234	DC/18/00170/FUL		Great	The Limes 7 Mill Tye Great Cornard Sudbury Suffolk CO10 0JA	30/07/2018	8	8		0	8	0	0	0	Assumed development will commence in the next financial year with completions following in 8 2021/22.		n/a

1				Land To The											
B277	DC/18/00169/FUL	FUL permission	Great	West Of The Limes 7 Mill Tye Great Cornard CO10 0JA	30/07/2018	2	2	0	2	0	0	0	Assumed development will commence in t financial year with completions following i 2 2021/22.		n/a
В324	DC/18/03222/FUL	FUL permission	Great	Former Queens Arms 28 Broom Street Great Cornard Sudbury Suffolk CO10 0JT	09/08/2018	1	1	0	1	0	0	0	Assumed development will commence in t financial year with completions following in 1 2021/22.		n/a
B391	DC/18/02195/FUL		Tattingston	Birchwood House Cox Hall Road Tattingstone Ipswich Suffolk IP9 2NS	10/08/2018	1	1	0	1	0	0	0	Assumed development will commence in t financial year with completions following in 1 2021/22.	ie next	n/a
B334	DC/18/02955/FUL			121 Benton Street Hadleigh Ipswich Suffolk IP7 5AY	24/08/2018	1	1	0	1	0	0	0	Assumed development will commence in t financial year with completions following i 1 2021/22.	ie next	n/a
				(3) Land North Of Assington Barn The Street Assington									Assumed development will commence in t financial year with completions following i	1	
B289 B335	DC/18/03162/RES			Suffolk 85 High Street Hadleigh Ipswich Suffolk IP7 5EA	07/09/2018 27/09/2018	1	1	0		0	0	0	1 2021/22. Assumed development will commence in t financial year with completions following in 1 2021/22.		n/a n/a
B271			Brent	Brent Eleigh Hall Hall Road Brent Eleigh Sudbury CO10 9NP	03/10/2018	2	2	0	2	0	0	0	Assumed development will commence in t financial year with completions following i 2 2021/22.	ie next	n/a
B374	DC/18/03703/FUL	FUL permission		Woodland Lodge Link Road Shotley Ipswich Suffolk IP9 1NN	17/10/2018	1	1	0		0	0	0	Assumed development will commence in t financial year with completions following i 1 2021/22.		n/a

				1										-	1	
				Little Wings												
				Whatfield												
				Road										Assumed development will commence in the nex	C	
	/ _ / _ / / / / / /			Elmsett										financial year with completions following in	<i>.</i>	
B318	DC/18/03997/FUL	FUL permission	Elmsett	IP7 6LS	27/11/2018	1	1	C	1	0	0	0 0		1 2021/22.	n/a	n/a
				Woodview												
				Nurseries												
				Hazel Shrub										Assumed development will commence in the nex	t	
				Bentley										financial year with completions following in		
B253	DC/18/04198/FUL	FUL permission	Bentley	IP9 2DG	30/11/2018	3	3	C	3	0	0			3 2021/22.	n/a	n/a
				6 East Street										Assumed development will commence in the nex		
				Sudbury										financial year with completions following in		
B385	DC/18/04121/FUL	FLIL normission	Sudbury	CO10 2TP	30/11/2018	1	1		1					1 2021/22.	n/a	n/a
6365	DC/10/04121/FUL	POL permission	Suubury	CO10 21F	30/11/2018	1	1		<u> </u>	0		, .	·	1 2021/22.	ii/a	liya
				Land												
				Adjacent												
				Well House										1		
				Round Maple										Assumed development will commence in the nex	t	
			Edwardsto	Edwardstone										financial year with completions following in		
B274	DC/18/03944/FUL		ne	CO10 5PR	04/12/2018	2	2	0	2	0	0			2 2021/22.	n/a	n/a
	,	· · ·		Parsonage										· · · ·	· ·	•
				Barn										1		
				Parsonage										Accumed development will accurate in th		
				Lane										Assumed development will commence in the nex		
				Chelsworth										financial year with completions following in		
B302	DC/18/04219/FUL	FUL permission	Chelsworth		10/12/2018	1	1	C	1	. 0	0			1 2021/22.	n/a	n/a
				The Old												
				School												
				The Street												
				Shimpling												
				Bury St												
				Edmunds										Assumed development will commence in the nex		
															-	
5074				Suffolk										financial year with completions following in	,	,
B371	DC/18/00267/FUL	FUL permission	Shimpling	IP29 4HS	19/12/2018	1	1	0	1	0	0			1 2021/22.	n/a	n/a
				Land East Of												
				Cats Lane												
				Great										1		
				Cornard										1		
				Sudbury										Assumed development will commence in the nex	:	
				Suffolk										financial year with completions following in		
B232	B /16/01279/FUL			CO10 2SQ	20/12/2018	q	q	0	q	0	0			9 2021/22.	n/a	n/a
5252	2,10,012,3/10L		Sornara	The Abbey	20/ 12/ 2010	5				0					., .	19.0
														1		
				Bury Road										1		
				Cockfield										1		
				Bury St										1		
				Edmunds										Assumed development will commence in the nex	t	
				Suffolk										financial year with completions following in		
B256	DC/18/01213/FUL	FUL permission	Cockfield	IP30 OLB	20/12/2018	3	3	0	3	0	0	0 0		3 2021/22.	n/a	n/a
				The Dairy	-										1	
				House										1		
1				Main Road										1		
														1		
				Woolverston										1		
				e												
				Ipswich										Assumed development will commence in the nex	t j	
			Woolversto											financial year with completions following in		
B400	DC/18/04838/FUL	FUL permission	ne	IP9 1AY	27/12/2018	0	-1	C	0	0	0	0 0		2021/22.	n/a	n/a
				•											-	

1	[1	1	Old Mill				1								
				House												
				Cross Green												
				Cockfield												
				Bury St												
				Edmunds										Assumed development will commence in the nex	+	
				Suffolk										financial year with completions following in		
B313	DC/18/04780/FUL	FUL permission	Cockfield	IP30 OLG	07/01/2019	1	1		_	1			0	1 2021/22.	2/2	2/2
B313	DC/18/04/80/FUL	FUL permission			07/01/2019	1	1		0	1	0	- 0	0	1 2021/22.	n/a	n/a
				Riverbank												
				Elton Park												
				Sproughton												
				Ipswich										Assumed development will commence in the nex	Ĺ	
				Suffolk										financial year with completions following in		
B375	DC/18/04337/FUL	FUL permission	Sproughton		10/01/2019	1	1		0	1	0	0	0	1 2021/22.	n/a	n/a
				The Dairy												
				House												
				Main Road												
				Woolverston												
				e												
				Ipswich										Assumed development will commence in the nex	t	
			Woolversto	Suffolk										financial year with completions following in		
B396	DC/18/01232/FUL	FUL permission		IP9 1AY *	10/01/2019	1	1		0	1	0	0	0	1 2021/22.	n/a	n/a
				Rowan Acres											+	
				Capel Road												
				Bentley												
				Ipswich										Assumed development will commence in the nex	+	
				Suffolk										financial year with completions following in	•	
B291	DC/18/05149/RES		Doublos	IP9 2DL	21/01/2010	1	1			1						-
6291	DC/18/05149/RES	FUL permission	Bentley	IP9 ZDL	21/01/2019	1	1		0	1	0	0	0	1 2021/22.	n/a	n/a
				Land At												
				Bulmer Road												
				Sudbury										Assumed development will commence in the nex	c	
				Suffolk										financial year with completions following in		
B284	DC/18/03814/FUL	FUL permission		CO10 2DA	25/01/2019	2	2		0	2	0	0	0	2 2021/22.	n/a	n/a
				Midway Farm												
				Barn												
				Bury Road												
				Shimpling											1	
1				Bury St												
				Edmunds										Assumed development will commence in the nex	t	
				Suffolk										financial year with completions following in		
B372	DC/18/05347/FUL	FUL permission	Shimpling	IP30 OJL	28/01/2019	1	1		0	1	0	0	0	1 2021/22.	n/a	n/a
			B	Hill Farm	, 0, 2010					-	-	-				
				The Street											1	
				Assington											1	
														Assumed development will commence in the nex	+	
				Sudbury											·	
0000	DC/10/04077/51	FUL permits :	Annim	Suffolk	20/04/2012	_	_			2	0			financial year with completions following in		
B269	DC/18/04077/FUL	FUL permission	Assington	CO10 5LH	30/01/2019	2	2		0	2	0	0	0	2 2021/22.	n/a	n/a
				The Old												
				School												
				Church Lane											1	
				Brantham											1	
				Manningtree										Assumed development will commence in the nex	t	
				Suffolk										financial year with completions following in	1	
B295	DC/18/05495/FUL	FUL permission	Brantham	CO11 1QA	21/02/2019	1	1		0	1	0	0	0	1 2021/22.	n/a	n/a
L																

Ĩ			1	, i				1								
B386	DC/18/05567/FUL	FUL permission	Sudbury	Land Adj To 84 Ballingdon Street Sudbury Suffolk CO10 2DA	21/02/2019	1	1	C		L	0	0	0	Assumed development will commence in the next financial year with completions following in 1 2021/22.	n/a	n/a
B387	DC/19/00568/FUL	FUL permission	Sudbury	63 Cats Lane Sudbury Suffolk CO10 2SQ	14/03/2019	1	1	C		L	0	0	D	Assumed development will commence in the next financial year with completions following in 1 2021/22.	n/a	n/a
В325	DC/19/00822/FUL	FUL permission	Great Cornard	33 Bures Road Great Cornard Sudbury Suffolk CO10 0EJ	21/03/2019	1	1	C		L	0	0	0	Assumed development will commence in the next financial year with completions following in 1 2021/22.	n/a	n/a
В297	DC/18/04906/FUL		Brent Eleigh	Abbots Hall Farm Abbots Hall Drift Brent Eleigh Sudbury Suffolk CO10 9PA	28/03/2019	1	1				0	0	0	Assumed development will commence in the next financial year with completions following in 1 2021/22.	n/a	n/a
B341	DC/19/00583/FUL		Hartest	Fosters Shimpling Road Hartest Bury St Edmunds Suffolk IP29 4ET	28/03/2019	1	1			L	0	0		Assumed development will commence in the next financial year with completions following in 1 2021/22.		n/a
B298	DC/19/00838/FUL		Brettenha m	Land West Of Church Farm Buxhall Road Brettenham Suffolk IP7 7PE	16/04/2019	1	1	C		L	0	0	D	Assumed development will commence in the next financial year with completions following in 1 2021/22.	n/a	n/a
B251	DC/19/00844/FUL	FUL permission	Newton	Land East Of Alston Close Newton Suffolk	09/05/2019	4	4	C)	1	0	0	D	Assumed development will commence in the next financial year with completions following in 4 2021/22.	n/a	n/a
В326	DC/19/01215/FUL	FUL permission	Great Cornard	11 Nursery Road Great Cornard Sudbury Suffolk CO10 ONJ	09/05/2019	2	1	C		2	0	0	0	Assumed development will commence in the next financial year with completions following in 2 2021/22.	n/a	n/a
B388	DC/19/01402/OFD	FUL permission	Sudbury	65 North Street Sudbury Suffolk CO10 1RE	16/05/2019	1	1	C		L	0	0	0	Assumed development will commence in the next financial year with completions following in 1 2021/22.	n/a	n/a

i		1	1									_			1	
				Foxgloves										1		
				Harkstead												
				Road												
				Lower												
				Holbrook										1		
				Holbrook												
				Ipswich										Assumed development will commence in the next		
				Suffolk										financial year with completions following in		
D24C			Halbrack		22/05/2010	1	1			1						
B346	DC/17/05819/FUL	FUL permission	Holbrook	IP9 2RJ	23/05/2019	1	1		J	1	0	0	0	1 2021/22.	n/a	n/a
				17 Market												
				Hill												
				Sudbury										Assumed development will commence in the next		
				Suffolk										financial year with completions following in		
B267	DC/19/00895/FUL	FUL permission	Sudbury	CO10 2EA	30/05/2019	3	3	(D .	3	0	0	0	3 2021/22.	n/a	n/a
		'	<u> </u>						1	1	+	+		· · ·	,	· ·
				4 And 6 The												
				Pot Kilns										1		
				Great										1		
				Cornard										1		
				Sudbury										Assumed development will commence in the next		
			Great	Suffolk										financial year with completions following in		
B262	DC/19/00786/FUL	FUL permission	Cornard	CO10 0DY	31/05/2019	3	3	(0	3	0	0	0	3 2021/22.	n/a	n/a
	, 20,007,007,01				, 00, 2013	5	5	· · · · ·		-		-		· /·	<i></i>	·/
				E2 Pallingdon												
				53 Ballingdon										Assumed develop 1, 20		
				Street										Assumed development will commence in the next		
				Sudbury										financial year with completions following in		
B389	DC/19/00560/FUL	FUL permission	Sudbury	CO10 2BZ	03/06/2019	2	1	(D	2	0	0	0	2 2021/22.	n/a	n/a
				8 Mill Street												
				Nayland With												
			Nauland											Assumed development will commence in the next		
			Nayland-	Wissington												
			with-	Suffolk										financial year with completions following in		
B367	DC/18/05465/FUL	FUL permission	Wissington		05/06/2019	1	1	(0	1	0	0	0	1 2021/22.	n/a	n/a
				Mill Farm												
				Hadleigh												
				Road												
				Elmsett												
				Ipswich										Assumed development will commence in the next		
				Suffolk										· · · · · · · · · · · · · · · · · · ·		
D.2.7-					40/00/000	_								financial year with completions following in	,	,
B275	DC/19/01949/FUL	FUL permission	Elmsett	IP7 6ND	13/06/2019	2	2	(J	2	0	0	0	2 2021/22.	n/a	n/a
				Thatched												
				Barn												
				Rose Farm												
				Rose Green												
				Lindsey										Assumed development will commence in the next		
		_	l	Ipswich IP7	10/1-1/									financial year with completions following in	<i>,</i>	,
B359	DC/19/01412/FUL	FUL permission	Lindsey	6PX	13/06/2019	1	1	(0	1	0	0	0	1 2021/22.	n/a	n/a
						T										
				Barn												
				Opposite Tye												
1				Farm												
1				(Jail Farm												
				Barn)												
1				Crowcroft												
1				Road												
1			Nedging-	Nedging With										Assumed development will commence in the next		
1			with-	Naughton										financial year with completions following in		
B281	DC/19/01906/FUL	FUIL permission		Suffolk	18/06/2019	2	2	(b	2	0	0	0	2 2021/22.	n/a	n/a
5201		- 02 permission	auginton i	Sunoik	10/00/2019	2	2		~I	-	~I	~			.,, .	

1		1	1		1											
				Rosslyn												
				House Duke Street												
				Hintlesham										Assumed development will commence in the next		
				Ipswich IP8										financial year with completions following in		
B279	DC/19/01712/FUL	FULL permission	Hintlesham		20/06/2019	2	2		2				0	2 2021/22.	n/a	n/a
6279	DC/19/01/12/FOL	POL permission		Garages	20/00/2013	2	2		2			, 	<u> </u>	2 2021/22.	11 <i>7</i> a	11/ d
				South West												
				Of												
				Silver Leys										Assumed development will commence in the next	ł	
				Bentley										financial year with completions following in		
B292	DC/18/02526/FUL	FUL permission		Suffolk	21/06/2019	1	1	0	1	0			0	1 2021/22.	n/a	n/a
-	-, -,, -		/	Rowan Acres	, ,			-					-		7.	7 -
				Capel Road												
				Bentley												
				Ipswich										Assumed development will commence in the next	t	
				Suffolk IP9										financial year with completions following in		
B293	DC/19/02343/RES	FUL permission	Bentley	2DL	25/06/2019	1	1	0	1	0	0)	0	1 2021/22.	n/a	n/a
				1 Pykenham												
				Way												
				Hadleigh										Assumed development will commence in the next	t	
				Ipswich IP7										financial year with completions following in		
B336	DC/19/01410/FUL	FUL permission	Hadleigh	5EP	25/06/2019	1	1	0	1	0	0)	0	1 2021/22.	n/a	n/a
				76 High												
				Street												
				Hadleigh												
				Ipswich										Assumed development will commence in the next	t	
				Suffolk										financial year with completions following in		
B337	DC/19/02036/FUL	FUL permission	Hadleigh	IP7 5EF	26/06/2019	1	1	0	1	0	()	0	1 2021/22.	n/a	n/a
				Land To Rear												
				Of No's. 42												
				To 45												
				High Street Lavenham										Assumed development will commence in the next financial year with completions following in	L	
B249	DC/19/00816/FUL	FULL permission	Lavenham	CO10 9PY	27/06/2019	л	1						0	4 2021/22.	n/a	n/a
D24J	DC/13/00810/10L	i ol permission	Lavennam	010 511	2770072015	4								4 2021/22.	11/ 0	11/ d
				Land South												
				Of Birds Lane										Assumed development will commence in the next	ł	
				Cockfield										financial year with completions following in		
B314	DC/18/01724/FUL	FUL permission	Cockfield	Suffolk	02/07/2019	1	1	0	1	0	0		0	1 2021/22.	n/a	n/a
				1 Willow										- ·	,	
				Bridge												
				Cottages												
				Willow												
				Bridge												
				Cockfield												
				Bury St												
				Edmunds										Assumed development will commence in the next	t	
				Suffolk										financial year with completions following in		
B315	DC/18/04398/FUL	FUL permission	Cockfield	IP30 OJA	02/07/2019	1	1	0	1	0	0)	0	1 2021/22.	n/a	n/a
				Land At Reed												
				Lodge												
				Chapel Road												
				Cockfield												
				Bury St											.	
				Edmunds										Assumed development will commence in the next	^c	
D21C	DC/10/02202/5U			Suffolk	11/07/2010									financial year with completions following in	n/a	2/2
B316	DC/19/02382/FUL	FUL Permission	Cockfield	IP30 OHE	11/07/2019	1	1	0	1 1	0		, ,	0	1 2021/22.	n/a	n/a

B237 DC/19/00999/FUL FUL permission Sproughton 16/07/2019 7 0 7 0 0 0 7 2021/22.	t	
B237 DC/19/00999/FUL FUL permission Sproughton ison Sproughton ison 16/07/2019 7 0 7 0 0 0 0 0 7 0 7 0	rt	
B237 DC/19/0099/FUL FUL permission Ipswich Suffolk IP8 Suffolk	t	
B237 DC/19/00999/FUL FUL permission Sproughton Suffolk IP8 3AS 16/07/2019 7 0 7 0 0 0 7 financial year with completions following in 201/22. B237 DC/19/00999/FUL FUL permission Sproughton 16/07/2019 7 0 7 0 0 0 7 201/22.		
B237 DC/19/00999/FUL FUL permission Sproughton 3AS 16/07/2019 7 0 7 0 0 0 7 2021/22.		
	n/a	n/a
The Gardens Assumed development will commence in the net of the	đ	
B244 DC/19/02503/FUL FUL permission Raydon IP7 5LU 18/07/2019 5 5 0 5 0 0 0 5 2021/22.	n/a	n/a
Adjacent To		
Sandy Knoll		
Chattisham Lane		
Hintlesham		
Ipswich Assumed development will commence in the ne	t	
Suffolk IP8 financial year with completions following in		
B344 DC/19/02524/FUL FUL permission Hintlesham 3PU 29/07/2019 1 1 0 1 0 0 1 2021/22.	n/a	n/a
Land At Grove Hall		
Waldingfield		
Road		
Chilton		
Sudbury Assumed development will commence in the ne	t	
B303DC/19/02709/FULFUL permissionChiltonSuffolk110100012021/22.	n/a	n/a
Land At	Πyα	nyu
Grove Hall		
Waldingfield		
Road Children		
Chilton Sudbury Assumed development will commence in the network of	rt .	
Suffolk financial year with completions following in		
B304 DC/19/02712/FUL FUL permission Chilton CO10 0PR 01/08/2019 1 1 0 1 0 0 0 0 1 2021/22.	n/a	n/a
Former Former		
Breakers		
Yard And Premises		
Old School		
Corner		
Brettenham		
Ipswich Assumed development will commence in the ne	đ	
B254DC/19/02981/FULFUL permissionBrettenhaSuffolkIP7 7PA09/08/20193303000032021/22.	n/a	n/a
	.,	
The Moorings		
Ipswich Road Hadleigh		
Ipswich Assumed development will commence in the ne	đ	
Suffolk IP7	-	
B398 DC/19/02799/FUL FUL permission Hadleigh 6BE 14/08/2019 0 -1 0 0 0 0 0 0 0 2021/22.	n/a	n/a

1			1		r								_			
				1 And 3												
				Queensland												
				Shotley												
				Ipswich Suffolk IP9										Assumed development will commence in the next		
B266	DC/18/05002/FUL	FUL permission		SUTFOIK IP9	21/08/2019	F	2					0	0	financial year with completions following in 5 2021/22.	n/a	n/a
6200	DC/18/05002/FUL	FOL permission	Shotley	Land At	21/08/2019	5	3		/ .			0	0	5 2021/22.	11/ d	ll/d
				Airey Close										Assumed development will commence in the next		
				Newton										financial year with completions following in		
B282	DC/19/03383/FUL	FUIL nermission	Newton	Suffolk	21/08/2019	2	2					0	0	2 2021/22.	n/a	n/a
0202	00,10,00000,102	r o'i permission		Barn At	21/00/2015	2	2	, v		· · · ·					11/ 0	ii yu
				Spring Hill												
				Shelley Road												
				Stoke By												
				Nayland												
				Colchester										Assumed development will commence in the next		
			Stoke-by-	Suffolk										financial year with completions following in		
B379	DC/19/02014/FUL	FUL permission		CO6 4TE	27/08/2019	1	1	0	1	L (0	0	1 2021/22.	n/a	n/a
				Kings Arms												
				Public House												
				115 Benton												
				Street												
				Hadleigh												
				Ipswich										Assumed development will commence in the next		
				Suffolk										financial year with completions following in		
B338	DC/19/02042/FUL	FUL permission	Hadleigh	IP7 5AR	28/08/2019	1	1	0	1	L (D	0	0	1 2021/22.	n/a	n/a
				The Swan												
				The Street												
				Little												
				Waldingfield												
1				Sudbury										Assumed development will commence in the next		
			Waldingfiel											financial year with completions following in		
B280	DC/19/01283/FUL	FUL permission	d	CO10 0SQ	30/08/2019	2	2	C	2	2 ()	0	0	2 2021/22.	n/a	n/a
1																
1				White House												
1				Farm Barns												
				Harkstead												
1				Lane												
1				Woolverston												
				e Incwich										Assumed development will commence in the rest		
1			Woolversto	Ipswich										Assumed development will commence in the next financial year with completions following in		
B288	DC/19/02190/FUL	FUL permission		IP9 1BD	30/08/2019	2	2					0	0	2 2021/22.	n/a	n/a
0200	DC/19/02190/FUL		510	16	30/06/2019	2	2		2						n/a	11/ a
1				10 Queensland												
1				Shotley												
1				Ipswich										Assumed development will commence in the next		
1				Suffolk										financial year with completions following in		
B283	DC/18/05003/FUL	FUI permission		IP9 1NE	03/09/2019	2	2					0	0	3 2021/22.	n/a	n/a
5205	50, 10, 05003/10L		Shoticy		03/03/2019	5	2					~			170	iyu
1				Land At												
1				Dell Croft												
1				London Road												
				Capel St												
				Mary												
				lpswich										Assumed development will commence in the next		
				Suffolk										financial year with completions following in		
B301	DC/19/03239/FUL	FUL permission		IP9 2JJ	03/09/2019	1	1	0	1	L (0	0	1 2021/22.	n/a	n/a
	-,,,,,		,		,,	-	-		-					- ,	.,	·, -

1										1				1		
В248	DC/19/03372/FUL	FUL permission	Copdock & Washbrook		10/09/2019	4	4	C		4	0	0		Assumed development will commence in the next financial year with completions following in 2021/22.	n/a	n/a
В230	DC/18/05610/FUL	FUL permission	Brantham	11 And 12 Ipswich Road Brantham Manningtree Suffolk CO11 1PB	23/09/2019	9	9	0		9	0	0		Assumed development will commence in the next financial year with completions following in 2021/22.	n/a	n/a
В395	DC/19/03736/FUL		Wattisham	Brick Kiln Cottage, Hitcham Road, Wattisham.	24/09/2019	1	1	0		1	0	0		Assumed development will commence in the next financial year with completions following in 2021/22.	n/a	n/a
6395	DC/19/03/36/FOL	FOL permission	Wattisham	oak cottage ,	24/09/2019	1	1	0	·	1	0	0		2021/22.	n/a	II/a
B258	DC/19/03000/FUL	FUL permission	Copdock & Washbrook	old london road, copdock and washbrook ipswich	26/09/2019	3	3	C		3	0	0		Assumed development will commence in the next financial year with completions following in 2021/22.	n/a	n/a
В239	DC/19/03028/FUL	FUL nermission	Stanstead	Highbank Nursery The Hill Stanstead Sudbury Suffolk CO10 9AP	02/10/2019	6	6	0		6	0	0		Assumed development will commence in the next financial year with completions following in 2021/22.	n/a	n/a
B285	DC/19/02422/FUL		Sudbury	Shaddock And Co Ltd Middleton Road Sudbury Suffolk CO10 7LJ	04/10/2019	2	0			2		0		Assumed development will commence in the next financial year with completions following in		n/a
				Plot 1 Chilton Grove Waldingfield Road Chilton Sudbury Suffolk		2	2					~		Assumed development will commence in the next financial year with completions following in		
B305	DC/19/03327/FUL	FUL permission	Chilton	CO10 OPR	11/10/2019	1	1	0		L	U	U	U 1	2021/22.	n/a	n/a

		1	1											
В306	DC/19/03328/FUL	FUL permission	Chilton	Plot 2 Chilton Grove Waldingfield Road Chilton Sudbury Suffolk CO10 OPR	11/10/2019	1	1	C	1	0	0	Assumed development will commence in the next financial year with completions following in 2021/22.	n/a	n/a
В307	DC/19/03329/FUL	FUL permission	Chilton	Plot 3 Chilton Grove Waldingfield Road Chilton Sudbury CO10 0PR	11/10/2019	1	1	(1	0	0	Assumed development will commence in the next financial year with completions following in 2021/22.	n/a	n/a
В308	DC/19/03330/FUL	FUL permission	Chilton	Plot 4 Chilton Grove Waldingfield Road Chilton Sudbury CO10 0PR	11/10/2019	1	1	(1	0	0	Assumed development will commence in the next financial year with completions following in .2021/22.	n/a	n/a
В309	DC/19/03331/FUL	FUL permission	Chilton	Plot 5 Chilton Grove Waldingfield Road Chilton Sudbury Suffolk CO10 0PR	11/10/2019	1	1	(1	0	0	Assumed development will commence in the next financial year with completions following in . 2021/22.	n/a	n/a
B246	DC/19/02221/FUL		Woolversto	White House Farm Barns Harkstead Lane Woolverston e IP9 1BD	17/10/2019	5	5	(5	0	0	Assumed development will commence in the next financial year with completions following in 2021/22.		n/a
B319	DC/18/05354/FUL	FUL permission	Freston	The Forge Freston Hill Freston Ipswich Suffolk IP9 1AB Orchard	18/10/2019	1	1	(1	0	0	Assumed development will commence in the next financial year with completions following in 2021/22.	n/a	n/a
B347	DC/19/04568/FUL	FUL permission	Holbrook	Cottage The Street Holbrook Ipswich Suffolk IP9 2PX	31/10/2019	1	1	(1	0	0	Assumed development will commence in the next financial year with completions following in . 2021/22.	n/a	n/a

kern	1		1	1					1							1	
1077 67/13/136/11 10.8 10.9 <td></td> <td></td> <td></td> <td></td> <td>Barnfield</td> <td></td>					Barnfield												
Display																	
D2AU004040 Russie Russi																	
D27 D57.90886/TM UL permain Image: state of the set of					Sudbury										Assumed development will commence in the next		
D27 D57.90886/TM UL permain Image: state of the set of					Suffolk CO10										financial year with completions following in		
List Ard Adjuints Surplication (1997) Ard Adjuints Surplication (1997) Ard Adjuints Surplication (1997) Ard Adjuints Surplication (1997) Ard Adjuints Surplication (1997) Ard Adjuints (1997) Ard Adjuints (1997) <th< td=""><td>B377</td><td>DC/19/03683/FUI</td><td>FUL permission</td><td></td><td></td><td>31/10/2019</td><td>1</td><td>1</td><td>0</td><td>1</td><td></td><td>0</td><td>0</td><td>0</td><td>· · · · · ·</td><td>n/a</td><td>n/a</td></th<>	B377	DC/19/03683/FUI	FUL permission			31/10/2019	1	1	0	1		0	0	0	· · · · · ·	n/a	n/a
Adjoining DC20 Adjoining Constraint Adjoined Constraint Adjoined Constrain	2011	2 0, 20, 00000, 1 0 2	· • = permonen	otunoteuu		01, 10, 1010	_			-	-		-	-		, a	
LE28 Sumparise																	
Alto Signal S																	
k223 bc/g2x02179700 budges budges<																	
No.233 Or (190325770000000000000000000000000000000000																	
B230 D21903257/H H_4emission Margine Margin Margine Margine Margine </td <td></td> <td></td> <td></td> <td></td> <td>Road</td> <td></td>					Road												
DC190239-00 PL permission Magine Models <				Nedging-	Nedging Tye										Assumed development will commence in the next		
B230 DCJ29/323797/U Nu permission Number of 778 Q/12/Q23 P P P P P Quarter of 2000 Quar				with-											financial year with completions following in		
K230 DC/15/02060/FUL FUL permission Control form Control form <td>B233</td> <td>DC/19/03179/FUI</td> <td></td> <td></td> <td></td> <td>01/11/2019</td> <td>9</td> <td>9</td> <td>0</td> <td></td> <td>9</td> <td>0</td> <td>0</td> <td>0</td> <td>· · · · · ·</td> <td>n/a</td> <td>n/a</td>	B233	DC/19/03179/FUI				01/11/2019	9	9	0		9	0	0	0	· · · · · ·	n/a	n/a
b260 b2749(2)2656/74 Full permission File Matrix, View Main Ray,	5233	00,10,001,0,102		-		01/11/2013								-			170
B280 DC/19/0296/F/U FUL permission Signification																	
1220 0c/19/0396/FU FUL permission No.4																	
B280 PC139/026/5/PU PUL permission Now Generatorial (Der Strange																	
B2200 PL permission Glemsford (0.00 / CQ) O/2/J2/02 / CQ) PL permission Glemsford (0.00 / CQ) O/2/J2/02 / CQ) PL permission Result (0.00 / CQ) PL permissin Result (Wind Mill												
B2200 PL permission Glemsford (0.00 / CQ) O/2/J2/02 / CQ) PL permission Glemsford (0.00 / CQ) O/2/J2/02 / CQ) PL permission Result (0.00 / CQ) PL permissin Result (Row										Assumed development will commence in the next		
B280 DC/19/02696/PUL BUL permission Giensford Columnation Columnation Giensford Giensford Columnation Giensford Giensford <th< td=""><td></td><td></td><td></td><td></td><td></td><td></td><td></td><td></td><td></td><td></td><td></td><td></td><td></td><td></td><td>· · · · · · · · · · · · · · · · · · ·</td><td></td><td></td></th<>															· · · · · · · · · · · · · · · · · · ·		
bit Dec/19/02005/PUL Full permission Concrete frage concrete frage Dec/19/02005/PUL Full permission Concrete frage concrete frage Dec/19/02005/PUL Full permission Concrete frage Dec/19/02005/PUL Full permission Dec/19/02005/PUL Full permission Dec/19/02005/PUL Full permission Concrete frage Dec/19/02005/PUL Full permission Concrete frage Dec/19/02005/PUL Full permission Concrete frage Dec/19/02005/PUL Full permission Note frage Dec/19/02005/PUL Full permission Suthory Concrete frage Dec/19/02005/PUL Full permission Suthory Concrete frage Dec/19/02005/PUL Full permission Note frage Dec/19/02005/PUL Full permission Note frage Dec/19/02005/PUL Full permission Note frage Dec/19/0200	B260	DC/19/02696/FUI	FUI permission			05/11/2019	2	2	0	-	3	0	0	0 -		n/a	n/a
12.11 0.719/0305/TU PUL permission 0.719/0305/TU PUL permission 0.719/0305/TU	5200	20,13,02030,101	1 0 2 permission	Sichistord		03, 11, 2013	5	J		· · ·			<u> </u>	· · ·			, u
Asymed development will corrence in the next service in the nex																	
a221 C/19/0363/Ful Ful permission Similar conside formula (1900) 12/11/201 9																	
1231 C/19/0305/UI FUL permission Edmands code Edmands 30/04 12/11/2019 9					Cockfield												
1231 C/19/0306//UL FUL permission Code/ie FUL permission Code/ie FUL permission Sufficitie					Bury St												
1231 C/19/0306//UL FUL permission Code/ie FUL permission Code/ie FUL permission Sufficitie					Edmunds										Assumed development will commence in the next		
B231 DC/19/03063/FUL UL permission Cockfield P30 0H 12/11/2019 9 9 0 0 0 9 2021/22. n/a n/a B328 DC/19/03061/FUL FUL permission Great Subbary 1 0 0 0 0 12/21/20. n/a n/a B328 DC/19/04361/FUL FUL permission Great Subbary 12/11/2019 1 1 0 0 0 0 12/22/22. n/a n/a n/a B328 DC/19/04361/FUL FUL permission Great Subbary 12/11/2019 1 1 0 0 0 0 12/22/22. n/a n/a n/a B328 DC/19/04361/FUL FUL permission Subbury 12/11/2019 1 1 0 0 0 0 12/22/22. n/a n/a n/a B328 DC/19/02975/FUL FUL permission Subbury Subbury 15/11/2019 1 1 0 0 0 0 12/22/22. 1/21/2019 1 1 0															· · · · · · · · · · · · · · · · · · ·		
B328 DC/19/04361/PUL FUL permission Signal	B231	DC/19/03063/EUI	FLIL normission	Cockfield		12/11/2010	٩	٥				0	0	0		n/a	n/a
B328 DC/19/04361/FUL FUL permission Great Great Sudbury Sufficitie Great Subbury Sufficitie Great Sufficitie	0231	DC/15/05005/10L	i ol permission	COCKIICIU	11 30 0113	12/11/2015			<u> </u>				<u> </u>	<u> </u>		11/ 0	nya
B328 DC/19/04361/FUL FUL permission Great Great Sudbury Sufficitie Great Subbury Sufficitie Great Sufficitie																	
B238 DC/19/04361/FUL FUL permission Great Multifyein Mul																	
B328 DC/19/04361/FUL FUL permission Great Mailington Sufficiation Softward Sufficiant Softward Sufficiant Softward Sufficiant Softward																	
B328 DC/19/04361/FU FUL permission Vaiding in d Outform 12/11/2019 1 1 0 1 0 0 1 12/21/22. n/a n/a n/a B328 DC/19/04361/FU FUL permission g					Waldingfield												
B328 DC/19/04361/FU FUL permission Vaiding in d Outform 12/11/2019 1 1 0 1 0 0 1 12/21/22. n/a n/a n/a B328 DC/19/04361/FU FUL permission g				Great	Sudbury										Assumed development will commence in the next		
B328 DC/19/04361/FUL FUL permission d C010 0RX 12/11/2019 1 1 0 0 0 12021/22. n/a n/a n/a B326 DC/19/04361/FUL FUL permission Sudbury Sireet Sireet Sudbury Sireet Sudbury Sireet Sudbury Sireet															· · · · · · · · · · · · · · · · · · ·		
B286 DC/19/02975/FUL FUL permission Sudbury Suffork Sudbury C010 2BZ 15/11/2019 2 2 0 2 0 0 0 Assumed development will commence in the next financial year with completions following in n/a n/a n/a B286 DC/19/02975/FUL FUL permission Sudbury C010 2BZ 15/11/2019 2 2 0 2 0 0 2021/22. n/a n/a B286 DC/19/04896/FUL FUL permission Sudbury C010 2BZ 15/11/2019 2 2 0 2 0 0 0 2021/22. n/a n/a B362 DC/19/04896/FUL FUL permission Long Aurora House Sudbury a	B328	DC/19/04361/FUI		d		12/11/2019	1	1		1		n	0	0		n/a	n/a
B286 DC/19/02975/FUL FUL permission Subjury Strete Sudjury Suffolk 15/11/2019 2 20 0 0 0 0 2021/22. 0 0 0 0 2021/22. 0	0520	DC/13/04301/10L	i ol permission	u	010 000	12/11/2015	1	1					•		2021/22.	11/ d	ily a
B286 DC/19/02975/FUL FUL permission Subjury Strete Sudjury Suffolk 15/11/2019 2 20 0 0 0 0 2021/22. 0 0 0 0 2021/22. 0																	
B286 DC/19/02975/FUL FUL permission Surget Subjury Surget C010 2BZ 15/11/2019 2 2 0 2 0 0 2 2021/22. n/a n/a B286 DC/19/02975/FUL FUL permission Sudbury 15/11/2019 2 0 0 0 0 2 2021/22. n/a n/a B286 DC/19/04896/FUL FUL permission Aurora House Hall Street Long Melford Sudbury N/a N/a N/a N/a N/a N/a N/a N/a B362 DC/19/04896/FUL FUL permission Melford O/12/2019 1 1 0 1 0 0 0 0 1 1 0 1 0 0 0 1 0 1 0 0 0 1 0 1 0 0 1 1 0 0 0 1 0 1 0 0 1 0 1 0 0 1 0 1 0 0 0 1 0 1 0 0 0 1																	
B226 DC/19/02975/FUL FUL permission Sudbury Suffoik Sudbury Suffoik Sudbury Suffoik Sudbury S					53 Ballingdon												
B226 DC/19/02975/FUL FUL permission Sudbury Suffoik Sudbury Suffoik Sudbury Suffoik Sudbury S					Street												
B226 DC/19/02975/FU FUL permission Sudbury Sud															Assumed development will commence in the next		
B286DC/19/02975/FULFUL permissionSudburyC010 2BZ15/11/2019220200022021/22.n/an/an/aB286DC/19/04896/FULFUL permissionRung and the street Long Melford SudburyAurora House Hall Street Long Melford SudburyNational and the street Long Melford SudburgNational and the street															· · · · · · · · · · · · · · · · · · ·		
B362 DC/19/04896/FUL FUL permission Kurora House Hall Street Long Melford Sudbury Aurora House Hall Street Long Melford Aurora House Hall Street CO10 9JR Output Assumed development will commence in the next financial year with completions following in 0 0 Assumed development will commence in the next financial year with completions following in B362 DC/19/04896/FUL FUL permission Melford C010 9JR 0/12/2019 1 0 1 0 0 0 1 2021/22. n/a n/a B362 DC/19/04896/FUL FUL permission Melford C010 9JR 0/12/2019 1 0 1 0 0 0 1 2021/22. n/a n/a B362 DC/19/04896/FUL FUL permission Melford C010 9JR 0/12/2019 1 0 1 0 0 0 1 2021/22. n/a n/a B362 DC/19/04896/FUL FUL permission Melford Suthon N/a N/a N/a N/a	B286	DC/10/02075/EU	FUL permission			15/11/2010	2	2	0		,		0	0	· · · · · ·	n/a	n/a
B362 DC/19/04896/FUL FUL permission Hall Street Long Subjory Name Subjory Nam Nam Name Sub	0200	DC/13/023/3/FUL		Suubury		13/11/2019	2	2	0	4	-	-	·		2021/22.	11/ a	11/ a
B362 DC/19/04896/FUL FUL permission Hall Street Long Subjory Name Subjory Nam Nam Name Sub																	
B362 DC/19/04896/FUL FUL permission Hall Street Long Subjory Name Subjory Nam Nam Name Sub																	
B362 DC/19/04896/FUL FUL permission Hall Street Long Subjory Name Subjory Nam Nam Name Sub					Aurora House												
B362 DC/19/04896/FUL FUL permission Long Melford Subbury Suffolk CO10 9/R 04/12/2019 1 0 1 0 0 0 0 1 2021/22. n/a n/a n/a B362 DC/19/04896/FUL FUL permission Melford 04/12/2019 1 0 1 0 0 0 0 1 2021/22. n/a n/a n/a B362 Melford FUL permission Melford Od/12/2019 1 0 1 0 0 0 0 1 2021/22. n/a n/a n/a B362 Melford FUL permission Melford Full permission Nethod Nethod <t< td=""><td></td><td></td><td></td><td></td><td></td><td></td><td></td><td></td><td></td><td></td><td></td><td></td><td></td><td></td><td></td><td></td><td></td></t<>																	
B362 DC/19/04896/FUL FUL permission Sudbury Suffolk CO10 9JR Od/12/2019 1 0 1 0 0 0 1 Assumed development will commence in the next financial year with completions following in 2021/22. Assumed development will commence in the next financial year with completions following in 2021/22. n/a n/a B362 Long Melford Long Melford Long Melford Long Od 12/2019 Long Dd 12/20. Long Melford Long Melford Long Od 12/20. Named development will commence in the next financial year with completions following in n/a																	
B362 DC/19/04896/FUL FUL permission Long Melford Suffolk C010 JR Od/12/2019 1 0 1 0 0 0 0 1 End Suffolk 201/22. n/a n/a n/a B362 DC/19/04896/FUL FUL permission Melford Od/12/2019 1 0 1 0 0 0 0 1 201/22. n/a n/a n/a B362 DC/19/04896/FUL FUL permission Long Suffolk C010 JR Od/12/2019 1 0 1 0 0 0 0 1 0 1 0															Assumed development will commence in the rest		
B362 DC/19/04896/FUL FUL permission Melford CO10 9JR 04/12/2019 1 1 0 1 0 0 0 0 0 1 2021/22. n/a n/a n/a																	
Land South Of Holbrook Road Stutton																Ι.	,
Of Of Image: Constraint of the constraint	B362	DC/19/04896/FUL	FUL permission	Melford		04/12/2019	1	1	0	1		0	0	0	2021/22.	n/a	n/a
Holbrook Holbrook Road Holbrook Stutton Stutton					Land South												
Holbrook Holbrook Road Holbrook Stutton Stutton					Of												
Road Road Assumed development will commence in the next Stutton Stutton Assumed development will commence in the next																	
Stutton financial year with completions following in															Assumed development will commence in the next		
вz4т Inc/та/облаг/Lor leor bermission Istrittou Isrutton Indik пр/та/2014 р р п р п р п п р п р п р 6/2021/25	0244					00/12/2010							0				- /
	6241	DC/19/00292/FUL	FUL permission	Sutton	SUITOIK	06/12/2019	6	6	0	l f	2	0	U		2021/22.	in/a	n/a

1		1		Site Adjacent				1								
				То												
				Mackenzie												
				Place										Assumed development will commence in the next	:	
				Cockfield										financial year with completions following in		
B257	DC/19/04576/FUL	FUL permission	Cockfield	Suffolk	06/12/2019	3	3		0	3	0	0	0	3 2021/22.	n/a	n/a
				Holtons												
				Uplands												
				Kersey Ipswich										Assumed development will commence in the next		
				Suffolk										financial year with completions following in		
B348	DC/19/04443/FUL	FUL permission	Kersey	IP7 6ER	06/12/2019	1	1		0	1	0	0	0	1 2021/22.	n/a	n/a
	-, -,, -		/	-	,				-						1.	
				Angelas												
				Boutique												
				Little St												
				Marys												
				Long Melford										Assumed development will commence in the next		
			Long	Sudbury Suffolk										financial year with completions following in		
B363	DC/19/04354/FUL	FUL permission	Melford	CO10 9HY	09/12/2019	1	1		0	1	0	0	0	1 2021/22.	n/a	n/a
2000	00,10,0100,100		inchoru	0010 5111	03/12/2013	-	-		<u> </u>	-	-	-			11/ 0	nya
				1 Grove Road												
				Bentley												
				Ipswich										Assumed development will commence in the next		
				Suffolk										financial year with completions following in		
B236	DC/19/03787/FUL	FUL permission	Bentley	IP9 2DD	13/12/2019	8	7		0	8	0	0	0	8 2021/22.	n/a	n/a
				Land Adj Hillcrest												
				London Road												
				Capel St										Assumed development will commence in the next		
			Capel St	Mary										financial year with completions following in		
B272	DC/19/03827/FUL	FUL permission	Mary	IP9 2JR	17/12/2019	2	2		0	2	0	0	0	2 2021/22.	n/a	n/a
				Barn At												
				Black Boy												
				Yard										Assumed development will commence in the next		
				Sudbury			_							financial year with completions following in	,	,
B390	DC/19/04326/FUL	FUL permission	Sudbury	Suffolk	20/12/2019	1	1		0	1	0	0	0	1 2021/22.	n/a	n/a
				Barn West Of												
				Rose Cottage												
				Church Hill										Assumed development will commence in the next	:	
				Burstall										financial year with completions following in		
B349	DC/19/04694/FUL	FUL permission	Kersey	Suffolk	23/12/2019	1	1		0	1	0	0	0	1 2021/22.	n/a	n/a
			1	11 Spring												
				Meadow												
				Glemsford												
				Sudbury										Assumed development will commence in the next		
0224			Clorenter	Suffolk	24/12/2010					1		0		financial year with completions following in	n/2	2/2
B321	DC/19/05395/FUL	FUL permission	Glemsford	CO10 7PN South Of	24/12/2019	1	1		0	1	0	0	0	1 2021/22.	n/a	n/a
				Belstead										Assumed development will commence in the next		
				Bentley Lane										financial year with completions following in		
B247	DC/19/05220/FUL	FUL permission	Belstead	IP8 3LX	07/01/2020	4	4		0	4	0	0	0	4 2021/22.	n/a	n/a
L	, ,				. ,,									· ·		· -

I.		1	1	It and							1				1	
				Land Adjacent To												
				The												
				Bungalow Lower Street										Assumed development will commence in the next		
				Stanstead										financial year with completions following in		
B378	DC/19/04956/FUL	FUL permission	Stanstead	CO10 9AH	07/01/2020	1	1	(1 (D	0	0	1 2021/22.	n/a	n/a
				C Crean Manu												
				6 Green View Hartest												
				Bury St												
				Edmunds										Assumed development will commence in the next	:	
B342	DC/19/05460/FUL	FUL permission	Hartest	Suffolk IP29 4DR	08/01/2020	1	1	(1 (2	0	0	financial year with completions following in 1 2021/22.	n/a	n/a
5512	00,10,00,00			Land	00/01/2020		-								1,7 4	iiya
				Between 12												
				And 18 Rochester												
				Way												
				Sudbury										Assumed development will commence in the next	:	
B287	DC/19/05097/FUL	FUL permission	Sudbury	Suffolk CO10 1LP	09/01/2020	2	2	(0	0	financial year with completions following in 2 2021/22.	n/a	n/a
B207	DC/15/0505//102	I OL PETITISSION	Subbuly	Land	05/01/2020	2	۷					-	0	2 2021/22.	11/ 0	Πλα
				Adjacent To												
				The Mill House												
				Mill Tye												
				Great												
				Cornard Sudbury										Assumed development will commence in the next		
			Great	Suffolk										financial year with completions following in		
B327	DC/19/05348/FUL	FUL permission	Cornard	CO10 0JA	13/01/2020	1	1	(1 (D	0	0	1 2021/22.	n/a	n/a
				Wheelwright												
				s Bury Road												
				Thorpe												
				Morieux												
				Bury St Edmunds										Assumed development will commence in the next		
			Thorpe	Suffolk										financial year with completions following in		
B394	DC/19/05766/FUL	FUL permission	Morieux	IP30 ONR	03/02/2020	1	1	() :	1 (0	0	0	1 2021/22.	n/a	n/a
				Lion House												
				Market Place												
				Hadleigh												
				Ipswich Suffolk										Assumed development will commence in the next financial year with completions following in		
B339	DC/20/00088/OFD	FUL permission	Hadleigh	IP7 5DN	19/02/2020	1	1	(1 (D	0	0	1 2021/22.	n/a	n/a
				Plot 4												
				Lambs Lane Lawshall												
				Bury St												
				Edmunds										Assumed development will commence in the next	:	
B352	DC/19/04659/FUL	FUL permission	Lawshall	Suffolk IP29 4PE	21/02/2020	1	1	(1		0	0	financial year with completions following in 1 2021/22.	n/a	n/a
5552	5C/15/04055/FUL	1 OF PETTISSION		117 2 J 4F L	21/02/2020	1	L	(1	-1	1	0	5	12021/22.	i y a	ii/a

			-													
				Plot 3												
				Lambs Lane												
				Lawshall												
	· ·															
				Bury St												
				Edmunds										Assumed development will commence in the next	t	
	· ·			Suffolk										financial year with completions following in		
0252			1		21/02/2020		1									
B353	DC/19/04660/FUL	FUL permission	Lawshall	IP29 4PE	21/02/2020	1	1	()	1	0	0	0	1 2021/22.	n/a	n/a
	· ·			Plot 2												
				Lambs Lane												
				Lawshall												
				Bury St												
				Edmunds										Assumed development will commence in the next	t	
	· ·			Suffolk										financial year with completions following in		
	· · · · · ·														1.	
B354	DC/19/04662/FUL	FUL permission	Lawshall	IP29 4PE	21/02/2020	1	1	()	1	0	0	0	1 2021/22.	n/a	n/a
				Plot 1												
	· ·															
	· ·			Lambs Lane												
				Lawshall												
				Bury St												
				Edmunds										Assumed development will commence in the next	+	
															`	
				Suffolk										financial year with completions following in		
B355	DC/19/04663/FUL	FUL permission	Lawshall	IP29 4PE	21/02/2020	1	1	(1	0	0	0	1 2021/22.	n/a	n/a
	., .,				, ==, ====	-	-			1		-		· ·	, -	· -
				l												
				1 Broughton												
				Villa												
	· ·			Cattawade												
	· ·															
	· ·			Street												
	· ·			Brantham												
	· ·			Manningtree										Assumed development will commence in the next	+	
	· ·														L L	
	· ·			Suffolk										financial year with completions following in		
B296	DC/19/05099/FUL	FUL permission	Brantham	CO11 1SA	25/02/2020	1	1	(1	0	0	0	1 2021/22.	n/a	n/a
				Land South	-,-,						-	-	-		7 -	, -
	· ·															
	· ·			Of Brook												
				Farm House												
				Bures Road												
				Great												
				Cornard												
				Sudbury										Assumed development will commence in the next	+	
	· ·														L L	
	· ·		Great	Suffolk										financial year with completions following in		
B235	DC/20/00003/FUL	FUL permission	Cornard	CO10 0JQ	26/02/2020	8	8	(8	0	0	0	8 2021/22.	n/a	n/a
			-	The Cock Inn		-									· ·	-
				Egremont												
				Street												
				Glemsford											1	
															1	
				Sudbury										Assumed development will commence in the next	t	
				Suffolk										financial year with completions following in		
D761		ELU pormission	Glemsford		27/02/2020	3	2			2	0	0	0		n/2	n/2
B261	DC/19/05946/FUL	FOL Permission	Giernstord	COTO 13A	27/02/2020	3	3	(′	3	0	0	0	3 2021/22.	n/a	n/a
		1		Land											1	
			1												1	
				between	1										1	
				Belfry & Pear												
				Belfry & Pear												
				Belfry & Pear Tree Cottage												
				Belfry & Pear Tree Cottage George												
				Belfry & Pear Tree Cottage												
				Belfry & Pear Tree Cottage George Street												
				Belfry & Pear Tree Cottage George Street Hintlesham										Accumed development will commence in the next		
				Belfry & Pear Tree Cottage George Street Hintlesham Ipswich										Assumed development will commence in the next	t	
				Belfry & Pear Tree Cottage George Street Hintlesham										Assumed development will commence in the next financial year with completions following in	t	
B243	DC/20/00351/FUL	FUL permission	Hintlesham	Belfry & Pear Tree Cottage George Street Hintlesham Ipswich Suffolk	17/03/2020	ς	5			5	0	0	0		t n/a	n/a

1		-	1						1						T	
				Chanaland												
				Stoneland House												
				London Road												
				Capel St												
				Mary												
				Ipswich										Assumed development will commence in the next		
			Capel St	Suffolk										financial year with completions following in		
B273	DC/20/00141/FUL	FUL permission	Mary	IP9 2JR	17/03/2020	3	2	() 3	8 C) (D	0 3	2021/22.	n/a	n/a
				38A												
				Egremont												
				Street												
				Glemsford Sudbury										Assumed development will commence in the next		
				Suffolk										financial year with completions following in		
B322	DC/20/00359/FUL	FUL permission	Glemsford		18/03/2020	1	1	(b	0 1	2021/22.	n/a	n/a
				Land South											,	,
				Of												
				Appleberry												
				House												
				Folly Lane										Assumed development will commence in the next		
0250			Louishall	Lawshall	22/02/2022									financial year with completions following in	n/n	2/2
B250	DC/19/05767/FUL	FUL permission	Lawshall	Suffolk	23/03/2020	4	4	(2	4 C			4	2021/22.	n/a	n/a
				Shelley Priory												
				Stoke Road												
				Shelley												
				Ipswich										Assumed development will commence in the next		
				Suffolk										financial year with completions following in		
B370	DC/20/00132/FUL	FUL permission	Shelley	IP7 5RQ	27/03/2020	1	1	() 1	L C		D I	0 1	2021/22.	n/a	n/a
															7 -	
Non-Major	: Reserved Matters							-				-			_ · ·	
Non-Major	Reserved Matters			Land South												
Non-Major	Reserved Matters			Of												
Non-Major	Reserved Matters			Of Grove Hill										Assumed development will commence in the next		
		RFS permission	Belstead	Of Grove Hill Belstead	25/04/2018	9	q						0 0	financial year with completions following in		n/a
Non-Major B401	DC/18/00339/RES	RES permission	Belstead	Of Grove Hill	25/04/2018	9	9	() (5	0 5			n/a
		RES permission	Belstead	Of Grove Hill Belstead		9	9	() ()			0 9	financial year with completions following in		n/a
		RES permission	Belstead	Of Grove Hill Belstead Suffolk		9	9	(5	0 s	financial year with completions following in		n/a
		RES permission	Belstead	Of Grove Hill Belstead Suffolk Land At Barns		9	9	() C			0 9	financial year with completions following in		n/a
		RES permission	Belstead	Of Grove Hill Belstead Suffolk Land At Barns At Assington The Street Assington		9	9	(0 9	financial year with completions following in 2021/22.	n/a	n/a
		RES permission	Belstead	Of Grove Hill Belstead Suffolk Land At Barns At Assington The Street Assington Sudbury		9	9	(0 5	financial year with completions following in 2021/22. Assumed development will commence in the next	n/a	n/a
B401	DC/18/00339/RES			Of Grove Hill Belstead Suffolk Land At Barns At Assington The Street Assington Sudbury Suffolk		9	9	(financial year with completions following in 2021/22. Assumed development will commence in the next financial year with completions following in	n/a	
				Of Grove Hill Belstead Suffolk Land At Barns At Assington The Street Assington Sudbury Suffolk CO10 5LW		9	9	(financial year with completions following in 2021/22. Assumed development will commence in the next	n/a	n/a n/a
B401	DC/18/00339/RES			Of Grove Hill Belstead Suffolk Land At Barns At Assington The Street Assington Sudbury Suffolk CO10 5LW Land At		9	9	() C				financial year with completions following in 2021/22. Assumed development will commence in the next financial year with completions following in	n/a	
B401	DC/18/00339/RES			Of Grove Hill Belstead Suffolk Land At Barns At Assington The Street Assington Sudbury Suffolk CO10 5LW Land At Assington		9	9	() C				financial year with completions following in 2021/22. Assumed development will commence in the next financial year with completions following in	n/a	
B401	DC/18/00339/RES			Of Grove Hill Belstead Suffolk Land At Barns At Assington The Street Assington Sudbury Suffolk CO10 5LW Land At Assington Barns		9	9	() C				financial year with completions following in 2021/22. Assumed development will commence in the next financial year with completions following in	n/a	
B401	DC/18/00339/RES			Of Grove Hill Belstead Suffolk Land At Barns At Assington The Street Assington Sudbury Suffolk CO10 5LW Land At Assington Barns The Street		9	9	() () () () () () () () () () () () () () (financial year with completions following in 2021/22. Assumed development will commence in the next financial year with completions following in	n/a	
B401	DC/18/00339/RES			Of Grove Hill Belstead Suffolk Land At Barns At Assington The Street Assington Sudbury Suffolk CO10 5LW Land At Assington Barns		9	9	() C				financial year with completions following in 2021/22. Assumed development will commence in the next financial year with completions following in	n/a n/a	
B401	DC/18/00339/RES DC/19/05807/RES	RES permission	Assington	Of Grove Hill Belstead Suffolk Land At Barns At Assington The Street Assington Sudbury Suffolk CO10 5LW Land At Assington Barns The Street Assington Sudbury Suffolk	20/02/2020		9	. () C			ο ε	financial year with completions following in 2021/22. Assumed development will commence in the next financial year with completions following in 2021/22. Assumed development will commence in the next financial year with completions following in	n/a n/a	n/a
B401	DC/18/00339/RES	RES permission	Assington	Of Grove Hill Belstead Suffolk Land At Barns At Assington The Street Assington Sudbury Suffolk CO10 5LW Land At Assington Barns The Street Assington Sudbury			9	(ο ε	financial year with completions following in 2021/22. Assumed development will commence in the next financial year with completions following in 2021/22. Assumed development will commence in the next	n/a n/a	
B401 B402	DC/18/00339/RES DC/19/05807/RES	RES permission	Assington	Of Grove Hill Belstead Suffolk Land At Barns At Assington The Street Assington Sudbury Suffolk CO10 5LW Land At Assington Barns The Street Assington Sudbury Suffolk CO10 5LW	20/02/2020		9	(ο ε	financial year with completions following in 2021/22. Assumed development will commence in the next financial year with completions following in 2021/22. Assumed development will commence in the next financial year with completions following in	n/a n/a	n/a
B401 B402	DC/18/00339/RES DC/19/05807/RES	RES permission	Assington	Of Grove Hill Belstead Suffolk Land At Barns At Assington The Street Assington Sudbury Suffolk CO10 5LW Land At Assington Barns The Street Assington Sudbury Suffolk CO10 5LW	20/02/2020		9) C			ο ε	financial year with completions following in 2021/22. Assumed development will commence in the next financial year with completions following in 2021/22. Assumed development will commence in the next financial year with completions following in	n/a n/a	n/a
B401 B402	DC/18/00339/RES DC/19/05807/RES	RES permission	Assington	Of Grove Hill Belstead Suffolk Land At Barns At Assington The Street Assington Sudbury Suffolk CO10 5LW Land At Assington Barns The Street Assington Sudbury Suffolk CO10 5LW Land To The East Of Lane	20/02/2020		9	() C			ο ε	financial year with completions following in 2021/22. Assumed development will commence in the next financial year with completions following in 2021/22. Assumed development will commence in the next financial year with completions following in	n/a n/a	n/a
B401 B402	DC/18/00339/RES DC/19/05807/RES	RES permission	Assington	Of Grove Hill Belstead Suffolk Land At Barns At Assington The Street Assington Sudbury Suffolk CO10 5LW Land At Assington Barns The Street Assington Sudbury Suffolk CO10 5LW Land To The East Of Lane Farm	20/02/2020		9	() <u> </u>			ο ε	financial year with completions following in 2021/22. Assumed development will commence in the next financial year with completions following in 2021/22. Assumed development will commence in the next financial year with completions following in	n/a n/a	n/a
B401 B402	DC/18/00339/RES DC/19/05807/RES	RES permission	Assington	Of Grove Hill Belstead Suffolk Land At Barns At Assington The Street Assington Sudbury Suffolk CO10 5LW Land At Assington Barns The Street Assington Sudbury Suffolk CO10 5LW Land To The East Of Lane Farm Folly Lane	20/02/2020		9	(ο ε	financial year with completions following in 2021/22. Assumed development will commence in the next financial year with completions following in 2021/22. Assumed development will commence in the next financial year with completions following in 2021/22.	n/a n/a	n/a
B401 B402	DC/18/00339/RES DC/19/05807/RES	RES permission	Assington	Of Grove Hill Belstead Suffolk Land At Barns At Assington The Street Assington Sudbury Suffolk CO10 5LW Land At Assington Barns The Street Assington Sudbury Suffolk CO10 5LW Land To The East Of Lane Farm Folly Lane Copdock And	20/02/2020		9	(ο ε	financial year with completions following in 2021/22. Assumed development will commence in the next financial year with completions following in 2021/22. Assumed development will commence in the next financial year with completions following in 2021/22. Assumed development will commence in the next	n/a n/a	n/a
B401 B402	DC/18/00339/RES DC/19/05807/RES	RES permission	Assington	Of Grove Hill Belstead Suffolk Land At Barns At Assington The Street Assington Sudbury Suffolk CO10 5LW Land At Assington Barns The Street Assington Sudbury Suffolk CO10 5LW Land To The East Of Lane Farm Folly Lane Copdock And Washbrook	20/02/2020	7	9	(0 E	financial year with completions following in 2021/22. Assumed development will commence in the next financial year with completions following in 2021/22. Assumed development will commence in the next financial year with completions following in 2021/22.	n/a n/a	n/a

1		r	1	The Device	I										1	
				The Pony Paddock												
				Duke Street										Assumed development will commence in the next		
				Hintlesham										financial year with completions following in		
B405	DC/19/00351/RES	RFS permission	Hintlesham		30/05/2019	۶.	6	0	6		0	0		2021/22.	n/a	n/a
5-05	50, 15/00331/NL3	N25 permission		JUIIOIN	30/03/2019	0	0	0	0		0				11/ 0	ing a
				Land West Of												
				Pipers Went												
				The Street												
				Raydon										Assumed development will commence in the next		
				Suffolk										financial year with completions following in		
B406	DC/19/05039/RES	RES permission		IP7 5LU	27/02/2020	5	5	0	5	0	0	0		2021/22.	n/a	n/a
				(4) Land												,
				North Of												
				Assington												
				Barn												
				The Street										Assumed development will commence in the next	:	
				Assington										financial year with completions following in		
B407	DC/18/03158/RES	RES permission	Assington	Suffolk	07/09/2018	4	4	0	4	0	0	0) 4	2021/22.	n/a	n/a
			1	Land East Of												
				Appleshaw												
				Newmans												
				Green										Assumed development will commence in the next	:	
				Acton										financial year with completions following in		
B408	DC/20/00060/RES	RES permission	Acton	Suffolk	17/02/2020	2	2	0	2	0	0	0) 2	2021/22.	n/a	n/a
				(1) Land												
				North Of												
				Assington												
				Barn												
				The Street										Assumed development will commence in the next		
	/ _ / _ / / /			Assington										financial year with completions following in		,
B410	DC/18/03156/RES	RES permission	Assington	Suffolk	07/09/2018	1	1	0	1	. 0	0	0 0	1	2021/22.	n/a	n/a
				(2) Land												
				North Of												
				Assington												
				Barn												
				The Street										Assumed development will commence in the next		
D411	DC/18/03157/RES	DEC normission	Accington	Assington Suffolk	07/09/2018	1	1	0	1					financial year with completions following in	2/2	nla
B411	DC/10/0313//KE2		Assington	SUITOIK	07/09/2018	1	1	0	1	. 0	0			2021/22.	n/a	n/a
				Plot 1												
				Land South												
				West Of Holly												
				Cottage												
				Old London												
				Road												
				Copdock And										Assumed development will commence in the next		
			Copdock &	Washbrook										financial year with completions following in		
B412	DC/19/03646/RES		Washbrook		26/11/2019	1	1	0	1	. 0	0	0		2021/22.	n/a	n/a
	, ,	,			, ,=====				-					· · · · · · · · · · · · · · · · · · ·	,	,
				Coram House												
				Coram Street												
1				Hadleigh												
				Ipswich										Assumed development will commence in the next	:	
1				Suffolk										financial year with completions following in		
B413	DC/20/00168/RES	RES permission	Hadleigh	IP7 5NR	03/03/2020	1	1	0	1	. 0	0	0		2021/22.	n/a	n/a
I															-	I

															-	
B414	DC/19/04430/RES	RES permission	Holton St Mary	Land Adjacent To El Camino Hadleigh Road Holton St Mary CO7 6NW	30/10/2019	1	1	(0	1	0	0	0	Assumed development will commence in the next financial year with completions following in 1 2021/22.	n/a	n/a
B415 Non-Maior	DC/19/02881/RES Outline permission	RES permission	Nayland- with- Wissington	New Farm Harpers Hill Nayland With Wissington Suffolk CO6 4NT	20/02/2020	9	9	(D	9	0	0	0	Assumed development will commence in the next financial year with completions following in 9 2021/22.	n/a	n/a
				St Gregorys												
B430	B /16/01647/OUT	OUT permission	Sudbury	Church Hall Prince Street Sudbury CO10 1JA	23/02/2017	4	4	()	0	4	0	0	Assumed development reserved matters application in the next financial year with 4 completions following in 2022/23.	n/a	n/a
B458	B /17/01110/OUT	OUT permission	Hadleigh	17 Gallows Hill Hadleigh IP7 6DD	29/06/2017	1	1	(0	0	1	0	0	Assumed development reserved matters application in the next financial year with 1 completions following in 2022/23.	n/a	n/a
B444	B /17/01120/OUT	OUT permission	Acton	Land to the rear of 6 High Street Acton CO10 0AL	26/07/2017	1	1	(D	D	1	0	0	Assumed development reserved matters application in the next financial year with 1 completions following in 2022/23.	n/a	n/a
B461	DC/17/03469/OUT	OUT permission	Hitcham	Land adjacent to Magnolia Cottage 12 Bury Road Hitcham IP7 7PS	30/10/2017	1	1	(D	1	0	0	Assumed development reserved matters application in the next financial year with 1 completions following in 2022/23.	n/a	n/a
B471	DC/17/04365/OUT	OUT permission	Sudbury	Ormiston Sudbury Academy (Bungatreeeti te) 1 & 2 Tudor Road Sudbury CO10 1NW	15/11/2017	3	1	(D	1	0	0	Assumed development reserved matters application in the next financial year with 1 completions following in 2022/23.	n/a	n/a
B462	DC/17/03404/OUT	OUT permission	Holbrook	Wisteria House Ipswich Road Holbrook IP9 2QR	21/12/2017	1	1	(0	1	0	0	Assumed development reserved matters application in the next financial year with 1 completions following in 2022/23.	n/a	n/a
B469	DC/17/05380/OUT	OUT permission	Shotley	1 Visdelou Terrace Shotley Suffolk	22/12/2017	1	1	(0	1	0	0	Assumed development reserved matters application in the next financial year with 1 completions following in 2022/23.	n/a	n/a

1				1				1						1		
				71 The Street												
				Capel St												
				Mary												
				lpswich										Assumed development reserved matters		
			Capel St	Suffolk										application in the next financial year with		
B446	DC/17/05537/OUT	OLIT nermission	Mary	IP9 2EG	06/02/2018	1	1			1	0	0		completions following in 2022/23.	n/a	n/a
5440	00/1//00001		I viai y	Brook Farm	00/02/2010		-				0				11/ 4	Π/a
				Sudbury												
				Road										Assumed development reserved matters		
				Newton,										application in the next financial year with		
B442	DC/17/05831/OUT	OUT permission	Newton	CO10 0QS	26/02/2018	2	2	0	0	2	0	0		completions following in 2022/23.	n/a	n/a
5.12	2 0/ 1/ / 0000 1/ 0 0 1			Land	_0,0_,_0_0							<u> </u>	-			
				Adjacent To												
				The Street												
				The Street												
				Preston St										Assumed development reserved matters		
				Mary										application in the next financial year with		
B417	DC/18/00161/OUT	OUT permission	raydon	CO10 9NG	23/03/2018	9	9	c	0	9	0	0		completions following in 2022/23.	n/a	n/a
				Land At Bury											1	·
1				Road, Cross												
1				Green										Assumed development reserved matters		
1				Cockfield										application in the next financial year with		
B433	DC/18/00474/OUT	OUT permission	Cockfield	IP30 OLG	26/03/2018	3	3	C	0	3	0	0		completions following in 2022/23.	n/a	n/a
		-		Chilton Hall												
				Farmhouse												
				Waldingfield												
				Road												
				Chilton												
				Sudbury										Assumed development reserved matters		
				Suffolk										application in the next financial year with		
B447	DC/18/00025/OUT	OUT permission	Chilton	CO10 OPS	29/03/2018	1	1	C	0	1	0	0	1	completions following in 2022/23.	n/a	n/a
				Walnuts												
				Upper Street												
				Layham												
				Ipswich										Assumed development reserved matters		
				Suffolk										application in the next financial year with		
B464	DC/18/01017/OUT	OUT permission	Layham	IP7 5JX	08/05/2018	1	1	C	0	1	0	0	1	completions following in 2022/23.	n/a	n/a
				Willows												
				Residential												
				Home												
				Bury Road												
				Lawshall												
				Bury St										.		
				Edmunds										Assumed development reserved matters		
D 4 2 F	DC/17/00274/01/T		Lawah - II	Suffolk	10/05/2010						-			application in the next financial year with		- /-
B435	DC/17/06274/OUT	OUT permission	Lawshall	IP29 4PJ	18/05/2018	3	3	C	0	3	0	0	3	completions following in 2022/23.	n/a	n/a
				Harrow Groop Site												
				Green Site												
				Harrow										Assumed development reserved matters		
				Green Lawshall										application in the next financial year with		
B423	DC/17/06174/OUT	OUT permission	Lawshall	Suffolk	30/05/2018	5	5		0		0	0		completions following in 2022/23.	n/a	n/a
D+20	50,17,00174,001	oor permission		Land At	50/05/2018	5	5				0	0			11/ 0	ηa
				Hadleigh												
				Road												
				Aldham										Assumed development reserved matters		
				Ipswich										application in the next financial year with		
B420	DC/18/00799/OUT	OUT permission	Aldham	IP7 6NF	13/06/2018	7	7	0	0	7	0	0	7	completions following in 2022/23.	n/a	n/a
				1	00,2010	,			l v	,	Ŭ	Ŭ	,		~	·,

1				-				1				_				
				Former												
				Chestnuts												
				Site												
				Kings Hill												
				Great										Assumed development reserved matters		
			Great	Cornard										application in the next financial year with		
B418	DC/18/00117/OUT	OLIT nermission	Cornard	CO10 0EH	15/06/2018	8	8		n	0	8	0	0	8 completions following in 2022/23.	n/a	n/a
D410	00/10/0011//001	oor permission	cornara	Windwards	13/00/2010	0	0	,		0	0		0		Πy α	nya
				Bury Road												
				Lavenham												
				Sudbury										Assumed development reserved matters		
				Suffolk										application in the next financial year with		
B440	DC/18/01412/OUT	OUT permission	Lavenham	CO10 9QG	28/06/2018	2	2		D	0	2	0	0	2 completions following in 2022/23.	n/a	n/a
	-1 -1 - 1				-,,				-	-			-		7 -	
				Land												
				Adjacent To												
				Church Green												
				Cottages												
				Church Hill										Assumed development reserved matters		
				Holbrook										application in the next financial year with		
B427	DC/18/01256/OUT	OUT nermission	Holbrook	IP9 2QP	03/07/2018	4	4		n	0	4	0	0	4 completions following in 2022/23.	n/a	n/a
D+27	00,10,01230,001	oor permission	TIOIDTOOK	1 3 2 Qi	03/07/2010			<u> </u>			-				1,7 4	ny a
				The Paddocks												
				Blackhouse										Assumed development reserved matters		
			Little	Lane										application in the next financial year with		
B436	DC/17/04879/OUT	OUT permission	Cornard	Little Cornard	20/08/2018	3	3		o	0	3	0	0	3 completions following in 2022/23.	n/a	n/a
				The Bush					-	-	-		-	,,	.,.	.,
				The Street												
				Shimpling										Assumed development reserved matters		
				Bury St										application in the next financial year with		
B468	B /17/01038/OUT	OUT permission	Shimpling	Edmunds	10/10/2018	1	1		D	0	1	0	0	1 completions following in 2022/23.	n/a	n/a
				Model Farm												
				Whelp Street												
				Preston St												
				Mary												
				Sudbury										Assumed development reserved matters		
			Preston St	Suffolk										application in the next financial year with		
B466	DC/18/03470/OUT	OUT permission	Mary	CO10 9NJ	18/10/2018	1	1		D	0	1	0	0	1 completions following in 2022/23.	n/a	n/a
				Land On The												
				South Side Of												
														A second deviation of the state		
				Lambs Lane										Assumed development reserved matters		
				Lawshall										application in the next financial year with		
B463	DC/18/02155/OUT	OUT permission	Lawshall	IP29 4PE	09/11/2018	1	1	(0	0	1	0	0	1 completions following in 2022/23.	n/a	n/a
				Land To The											1	
				South Of												
				Beechwood												
														Accumed development recorved matters		
				House										Assumed development reserved matters		
				Bury Road										application in the next financial year with		
B428	DC/18/02563/OUT	OUT permission	Lawshall	Lawshall	22/11/2018	4	4	(0	0	4	0	0	4 completions following in 2022/23.	n/a	n/a
				Aldham End												
				Hadleigh												
				Road										Assumed development reserved matters		
				Elmsett										application in the next financial year with		
B451	DC/18/04245/OUT		Elmsett	IP7 6NG	28/11/2018	1	1			0	1	0	0	1 completions following in 2022/23.	n/a	n/a
			LIIIJCIL		20/11/2010	L 1	1		~	~	-	4	4	Treample tions to to wring in 2022/23.	μιγα	11/ u

		1	-												
				Land											
				Between 1											
				Swanfield &											
				Fox Cottage											
				The Street											
				Lawshall											
				Bury St									Assumed development reserved matters		
				Edmunds									application in the next financial year with		
B424	DC/18/03666/OUT	OUT permission	Lawshall	IP29 4QD	03/12/2018	5	5	0	0	5	0	0	5 completions following in 2022/23.	n/a	n/a
				Land At											
				Mannings											
				Farm											
				Castlings											
				Heath									Assumed development reserved matters		
				Groton									application in the next financial year with		
B457	DC/17/05843/OUT	OUT permission	Groton	Sudbury	12/12/2018	1	1	0	0	1	0	0	1 completions following in 2022/23.	n/a	n/a
5137	00,17,000,10,001			Sudduly	12/12/2010	-			-	-	<u> </u>			11, 4	1,7 3
				Land East Of											
1				Ipswich Road									Assumed development reserved matters		
1				Holbrook									application in the next financial year with		
D 4 2 1			Lalbrack		22/01/2010	7	-	_		7	~				- 1-
B421	DC/18/05228/OUT	OUT permission		IP9 2QT	23/01/2019	/	/	0	0	/	0	0	7 completions following in 2022/23.	n/a	n/a
				Oak Lodge											
				The Street											
				Raydon											
				Ipswich									Assumed development reserved matters		
				Suffolk									application in the next financial year with		
B419	DC/18/01976/OUT	OUT permission	Raydon	IP7 5LT	31/01/2019	8	8	0	0	8	0	0	8 completions following in 2022/23.	n/a	n/a
				Land Adj											
				Belle Vue											
				Skates Hill									Assumed development reserved matters		
				Glemsford									application in the next financial year with		
B452	DC/18/05285/OUT	OUT permission	Glemsford	Suffolk	04/02/2019	1	1	0	0	1	0	0	1 completions following in 2022/23.	n/a	n/a
				Land To The					1						
				South Of The											
				Street											
				The Street									Assumed development reserved matters		
				Shimpling									application in the next financial year with		
B443	DC/18/04254/OUT	OUT permission		IP29 4HS	14/02/2019	2	2	0	0	2	0	0	2 completions following in 2022/23.	n/a	n/a
5115	00,10,01201,001		5	15 Ramsey	11/02/2013	2			-	-	<u> </u>			11, 4	1,7 3
1				Road											
				Hadleigh											
													Assumed development reserved matters		
				Ipswich											
D450			Hadlatel	Suffolk	24/04/2010			0	0	1	0	0	application in the next financial year with	n/-	nla
B459	DC/19/00603/OUT	OUT permission	Hadleigh	IP7 6AN	24/04/2019	1	1	-	0	1	0	0	1 completions following in 2022/23.	n/a	n/a
1				64 T 6											
				64 Tye Green											
				Glemsford											
				Sudbury									Assumed development reserved matters		
				Suffolk									application in the next financial year with		
B434	DC/19/00752/OUT	OUT permission	Glemsford	CO10 7RG	23/05/2019	3	3	0	0	3	0	0	3 completions following in 2022/23.	n/a	n/a
				Land East Of											
				Mill Green									Assumed development reserved matters		
			Edwardsto	Edwardstone									application in the next financial year with		
B449	DC/19/01568/OUT	OUT permission	ne	Suffolk	28/05/2019	1	1	0	0	1	0	0	1 completions following in 2022/23.	n/a	n/a
		•													I

		1	1	•											-	
B448	DC/19/01886/OUT	OUT permission	Chilton	The Oaks Chilton Grove Chilton Sudbury CO10 OPR Plough And	12/06/2019	1	1	() (0 1		0	0 3	Assumed development reserved matters application in the next financial year with 1 completions following in 2022/23.	n/a	n/a
В422	DC/18/03048/OUT	OUT permission	Cockfield	Fleece Inn Great Green Cockfield Bury St Edmunds Suffolk IP30 0HJ	18/06/2019	5	5	C			. (0	Assumed development reserved matters application in the next financial year with 5 completions following in 2022/23.	n/a	n/a
B441	DC/19/01486/OUT		Nedging- with- Naughton	Tye Farm Nedging Road Nedging With Naughton Ipswich Suffolk IP7 7HP	03/07/2019	2	2							Assumed development reserved matters application in the next financial year with 2 completions following in 2022/23.	n/a	n/a
B437	DC/18/03924/OUT		Newton	Marks Meadow Rectory Road Newton Suffolk CO10 0QZ	10/07/2019	3	3							Assumed development reserved matters application in the next financial year with 3 completions following in 2022/23.	n/a	n/a
в439	DC/19/00627/OUT		Great Cornard	Land West Of Bures Road Great Cornard CO10 0JQ	11/07/2019	2	2							Assumed development reserved matters application in the next financial year with 2 completions following in 2022/23.	n/a	n/a
B431	DC/18/02382/OUT		Sudbury	Priory Bungalow Priory Walk Sudbury Suffolk CO10 2AP	15/07/2019	2	4							Assumed development reserved matters application in the next financial year with completions following in 2022/23.	n/a	n/a
B467	DC/19/00958/OUT	OUT permission	Raydon	Land Off Noaks Road Raydon Suffolk	06/08/2019	1	1	() () 1	()	0 :	Assumed development reserved matters application in the next financial year with 1 completions following in 2022/23.	n/a	n/a
B445	DC/19/02781/OUT	OUT permission	Boxford	30 Stone Street Boxford Sudbury Suffolk CO10 5NR	07/08/2019	1	1	(. (0 2	Assumed development reserved matters application in the next financial year with 1 completions following in 2022/23.	n/a	n/a
B432	DC/19/02617/OUT		Tattingston e	Land South Of The Rose House The Heath Tattingstone Ipswich	20/08/2019		4	(. (Assumed development reserved matters application in the next financial year with 4 completions following in 2022/23.	n/a	n/a

			•							_						
				The												
				Bungalow Harpers Hill												
				Nayland With												
			Nayland-	Wissington Colchester										Assumed development reserved matters		
			with-	Suffolk										application in the next financial year with		
B425	DC/19/03822/OUT	OUT permission	Wissington	CO6 4NT 21 Cornerth	25/10/2019	6	5	0	0	5	0	0	5	completions following in 2022/23.	n/a	n/a
				Crescent												
				Great Cornard												
				Sudbury										Assumed development reserved matters		
B455	DC/19/03489/OUT		Great Cornard	Suffolk CO10 0DL	25/10/2019	1	1	0	0	1	0	_		application in the next financial year with completions following in 2022/23.	n/2	n/a
6455	DC/19/03489/001	OUT permission	Cornaru	Land West	25/10/2019	1	1	0	0	1	0	0	1	completions following in 2022/23.	n/a	11/ d
				Of												
				Bures Road Great												
				Cornard												
			Great	Sudbury Suffolk										Assumed development reserved matters application in the next financial year with		
B456	DC/19/04093/OUT	OUT permission	Cornard	CO10 0JQ	13/11/2019	1	1	0	0	1	0	0		completions following in 2022/23.	n/a	n/a
				Land South Of 1												
				3 And East Of												
				15 Whitlands										Assumed development reserved matters		
				Glemsford										application in the next financial year with		
B453	DC/19/04809/OUT	OUT permission	Glemsford	Suffolk Firholme	20/11/2019	1	1	0	0	1	0	0	1	completions following in 2022/23.	n/a	n/a
				Elton Park												
				Sproughton										Assumed development recorded matters		
				Ipswich Suffolk										Assumed development reserved matters application in the next financial year with		
B470	DC/19/03792/OUT	OUT permission	Sproughton		25/11/2019	1	1	0	0	1	0	0		completions following in 2022/23.	n/a	n/a
				Land To Rear Of												
				82 High												
				Street Hadleigh										Assumed development reserved matters application in the next financial year with		
B460	DC/19/03682/OUT	OUT permission	Hadleigh	IP7 5EF	28/11/2019	1	1	0	0	1	0	0		completions following in 2022/23.	n/a	n/a
				Camellia												
				The Drift												
				East Bergholt Colchester										Assumed development reserved matters		
			Edwardsto	Suffolk										application in the next financial year with		
B450	DC/19/04620/OUT	OUT permission	ne	CO7 6XR Land To The	04/12/2019	1	1	0	0	1	0	0	1	completions following in 2022/23.	n/a	n/a
				Rer Of 6 And												
				8 Angel Lane Glemsford										Assumed development reserved matters		
B454	DC/19/04943/OUT	OUT permission	Glemsford		11/12/2019	1	1	0	0	1	0	0		application in the next financial year with completions following in 2022/23.	n/a	n/a
																•

			1	1											1	
				Cameo Hotel												
				Old London												
				Road												
				Copdock And												
				Washbrook												
				Ipswich										Assumed development reserved matters		
DAAC		our · ·	Copdock &		27/12/2010									application in the next financial year with	,	,
B416	DC/19/04308/OUT	OUT permission	Washbrook		27/12/2019	9	9	l) () <u> </u>			9	completions following in 2022/23.	n/a	n/a
				Land East Of												
				Wayside Woodlands												
				Road										Assumed development reserved matters		
				Raydon										application in the next financial year with		
B429	DC/19/04444/OUT	OUT permission		Suffolk	24/01/2020	1	1							completions following in 2022/23.	n/a	n/a
D423	DC/19/04444/001	OUT permission	Rayuon	Jordans	24/01/2020	4	4	,		-		/ (4		11/ d	ii/ d
				Sudbury												
				Road												
				Newton												
				Sudbury										Assumed development reserved matters		
				Suffolk										application in the next financial year with		
B465	DC/19/05588/OUT	OUT permission		CO10 0QH	07/02/2020	1	1	() 1			1	completions following in 2022/23.	n/a	n/a
5105	00,10,0000,001	oor permission		Green Lawns	0770272020	-									11/ 4	11/ 0
				Bonsai												
				Nursery												
				Hadleigh												
				Road												
				Boxford												
				Sudbury										Assumed development reserved matters		
				, Suffolk										application in the next financial year with		
B426	DC/18/04967/OUT	OUT permission		CO10 5JH	11/03/2020	4	4	(4			4	completions following in 2022/23.	n/a	n/a
				Clare House												
				Heath Road												
				East Bergholt												
				Colchester										Assumed development reserved matters		
			East	Suffolk										application in the next financial year with		
B438	DC/19/05798/OUT	OUT permission	Bergholt	CO7 6RL	19/03/2020	2	2	() 2) (2	completions following in 2022/23.	n/a	n/a
Non-Major	: Permitted Developm	ent														
				Barns A, B												
				And C												
				Bridge Farm												
				Lavenham												
				Road												
				Brent Eleigh										Assumed development will commence in the next		
		Prior Approval		Sudbury										financial year with completions following in		
B472	DC/19/02310/AGD	(Agri)	Eleigh	CO10 9PB	11/07/2019	5	5	() :	5 0	0 0) (5 5	2021/22.	n/a	n/a
				Red House												
				Farm												
				Duke Street												
				Hintlesham												
		.		Ipswich										Assumed development will commence in the next		
D 4 7 2		Prior Approval	ا م المعال	Suffolk	00/04/2022	-								financial year with completions following in		- /
B473	DC/19/04552/AGD	(Agri)	Hintlesham	1170 3PW	08/01/2020	5	5	(1		1	1	ין ⁵	2021/22.	n/a	n/a

			1	The Deve											1	
				The Barn Oaklands												
				Farm Heathlands										Assumed development will commence in the next		
B490	DC/20/00166/AGD			Leavenheath CO6 4PY	10/03/2020	1	1	0	1			0	0	financial year with completions following in 1 2021/22.	n/a	n/a
				Colchester Green Farm											-	
				Colchester												
				Green Cockfield												
				Bury St Edmunds										Assumed development will commence in the next		
D 470		Prior Approval		Suffolk	20/02/2020									financial year with completions following in		- 1-
B479	DC/20/00165/AGD	(Agri)		IP30 OHG	20/02/2020	1	1	0	1			0	0	1 2021/22.	n/a	n/a
				Barn At Earls Hall Farm												
				Earls Hall Road												
				Cockfield												
		Prior Approval		Bury St Edmunds										Assumed development will commence in the next financial year with completions following in		
B496	DC/19/04966/AGD	(Agri)	Cockfield	IP30 OJD	16/12/2019	1	1	0	1	()	0	0	1 2021/22.	n/a	n/a
				Barn At Burnthouse												
				Farm Bures Road												
				Little Cornard												
		Prior Approval		Sudbury Suffolk										Assumed development will commence in the next financial year with completions following in		
B491	DC/19/04643/AGD	(Agri)	Cornard	CO10 0NU	05/12/2019	1	1	0	1	(0	0	1 2021/22.	n/a	n/a
				M J Bryant Electrical												
				Limited												
				Chilton Grove Waldingfield												
				Road Sudbury										Assumed development will commence in the next		
B497	DC/19/04509/FDW	Prior Approval		Suffolk CO10 OPR	14/11/2019	2	2	0	2			0		financial year with completions following in 3 2021/22.		n/a
6497	DC/19/04509/FDW	(Office)			14/11/2019	3	3	0	3		,	0	0	52021/22.	n/a	n/a
				Farm Building At Siam Hall												
				Siam Hall Lane												
		Prior Approval		Boxford Sudbury										Assumed development will commence in the next financial year with completions following in		
B495	DC/19/04182/AGD			no CO10 5LA	23/10/2019	1	1	0	1	(þ	0	0	1 2021/22.	n/a	n/a
				Quicks Barn												
				Priory Green Edwardstone												
		Prior Approval		Sudbury										Assumed development will commence in the next financial year with completions following in		
B481	DC/19/03690/AGD			CO10 5PP	02/10/2019	1	1	0	1	(D	0	0	1 2021/22.	n/a	n/a

			-	1											1	
1				Mount Farm												
1				Barns												
1				Blooms Hall												
				Lane												
				Shimpling												
				Bury St												
				Edmunds										Assumed development will commence in the next		
		Prior Approval		Suffolk										financial year with completions following in		
B475	DC/19/03692/AGD		Shimpling	CO10 9BY	25/09/2019	2	2		D	2	0	0	0 2	2021/22.	n/a	n/a
				Agricultural						+					,	,
				Building To												
				East Of												
				Wenham												
				Lane												
				Great												
				Wenham										Assumed development will commence in the next		
		Prior Approval		Suffolk										financial year with completions following in		
B494	DC/19/01331/AGD	(Agri)	-	CO7 6PJ	08/05/2019	1	1		U	1	0	0	0	2021/22.	n/a	n/a
1				Barn At												
1				Green Farm												
				The Green												
1				Lawshall												
				Bury St												
				Edmunds										Assumed development will commence in the next		
		Prior Approval		Suffolk										financial year with completions following in		
B488	DC/19/00452/AGD		Lawshall	IP29 4QJ	14/03/2019	1	1		0	1	0	0	0	2021/22.	n/a	n/a
	-, -,,			Cider Barn	,,		-						-	· · · · · · · · · · · · · · · · · · ·	· ·	, -
1				Site To The												
1				West Of												
				Castlings												
				Heath												
				Cottage												
				Castlings												
				Heath												
				Groton,										Assumed development will commence in the next		
		Prior Approval		Sudbury										financial year with completions following in		
B483	DC/18/05617/AGD	(Agri)	Groton	CO10 5ES	06/03/2019	1	1	(D	1 (D	0	0	2021/22.	n/a	n/a
1				Little Close												
1				Old Hall Lane												
				Cockfield												
1				Bury St												
1				Edmunds										Assumed development will commence in the next		
		Prior Approval		Suffolk										financial year with completions following in		
B478	DC/18/02494/AGD			IP30 OLQ	20/08/2018	1	1		n	1	0	0	0	2021/22.	n/a	n/a
0,10	5 C/ 10/ 02434/ AGD	111611		Barn At	20/00/2010		1			-		~			ny u	iyu
				Stackwood												
				Farm												
1				Stackwood												
1				Road,										Assumed development will commence in the next		
		Prior Approval		Polstead,										financial year with completions following in		
B492	DC/18/00042/AGD	(Agri)	Polstead	CO6 5BA	28/02/2018	1	1	(0	1	0	0	0	2021/22.	n/a	n/a
				Barn At Land												
1				At Ash Street										Assumed development will commence in the next		
1		Prior Approval		Semer										financial year with completions following in		
B493	DC/17/05559/AGD		Semer	IP7 6QZ	21/12/2017	1	1	(0	1	0	0	0	2021/22.	n/a	n/a
L	, ,,	,	-	-	, ,===,	-	-							1. ⁽	l '	•

		Prior Approval		Mill Hill Farm Barn Finborough Road Hitcham Suffolk										Assumed development will commence in the next financial year with completions following in		
B484	DC/17/05229/AGD	(Agri)	Hitcham	IP7 7LS	28/11/2017	1	1	C	1	0	0	0	1	2021/22.	n/a	n/a
B486	DC/17/04632/AGD	Prior Approval (Agri)	Kettlebasto	Old Rectory Rectory Lane Kettlebaston Ipswich Suffolk IP7 7QD	28/11/2017	1	1	C	1	0	0	0		Assumed development will commence in the next financial year with completions following in 2021/22.	n/a	n/a
B487	DC/17/03718/AGD	Prior Approval (Agri)		Barn At Clayhill Farm Clay Hill Farm Lavenham CO10 9PG	12/10/2017	1	1	C	1	0	0	0		Assumed development will commence in the next financial year with completions following in 2021/22.	n/a	n/a

Category B																
Category D		Planning			Date of	Dwellings	Net									
Site Ref.	PP Reference	Permission	Parish	Site Address	Approval	Approved	Dwellings	2020/21	2021/22	2022/23	2023/24	2024/25	Total	Council's Assessment of Deliverability	Conclusion	Proforma Return?
Major - Out	line permission	1			1							1			1	
														A proforma has been prepared by Taylor Wimpey (East London) in support of this site.		
														At the base date, the County Council were in advanced discussions with a developer that would take an option on the site and		
														submit reserved matters applications. A Planning Performance Agreement was also in negotiation between Babergh District		
														Council, and the developer. This has since been signed and the option was agreed. At the base date the Council was not in a		
														position to publicly confirm the identity of the developer for reasons of commercial confidentiality pending the option		
														agreement being signed.		
														The option has now been signed with Taylor Wimpey (https://www.babergh.gov.uk/news/chilton-woods-development-takes-a-	-	
														major-step-forward/). David Pelle (Land and Planning Director at Taylor Wimpey) has stated that construction is due to start in		
														2021 (https://www.linkedin.com/feed/update/urn:li:activity:6692132240878551040/).		
														Based on the what was known at the base date (confidentially) and the recent announcement that Taylor Wimpey are taking		
														the site, it is considered deliverable.		
														As detailed in the proforma, it is targeted that Reserved Matters Applications will be submitted w/c 14th December 2020 with		
														updates to site assessment work on-going. Construction is expected to start in June 2021 with completions starting in the		
														2021/22 monitoring year.		
				Chilton Woods Mixed Use Development Land North Of										The build rates proposed at - as detailed on the proforma - maximum rates. For the 5YHLS - in lieu of local evidence - we have		
		OUT		Woodhall Business Park										applied cautious median (lower than the average) delivery rates as a proportion (i.e. year 2021/22 = 35 units = 25% of 140		
B498	B /15/01718/OUT	permission	Sudbury	Sudbury	29/03/2018	1150	1150		0 2	2 88	88 88	8	B 28	86 maximum rate). 2021/22 completions is considered reasonable with an RM application this year.	Deliverable	Y - Ref. BP4
														Outline aspect of a hybrid permission (ref. B/15/00993). The aspect with Full PP has already commenced and an application for		
														305 units has been submitted (ref. DC/20/01058). Therefore, a 25 unit reduction on total capacity.		
				Land To The North And South Of										Assumed delivery alongside the full aspect which has started. Delivery rates across the two sites match median lead-in times.		
				Poplar Lane												
D 400	D /45 /00000 /01/T	OUT	Sproughton	Sproughton	20/00/2010								_	As of the base-date a reserved matters application had been submitted (ref. DC/20/01058). This was granted permission in July	Dellassable	V D-6 DD4
B499	B /15/00993/OUT	permission	Sproughton	Suitoik	29/08/2018	330	330	, 					5	5 2020.	Deliverable	Y - Ref. BP1
														Application for reserved matters submitted in April 2019 (ref. 19/01666). Further application made to discharge conditions also		
				Belstead House,										made in April 2019 (ref. 19/01703). Both applications are awaiting determination with recent amendments to plans made.		
				Sprites Lane,												
B500	B /14/01377/OUT	OUT permission	Pinewood	Pinewood, IP8 3NA	08/04/2016	155	155			n 11	22	2	-	Taking a conservative assumption that permission is granted by the end of 2020/21. Delivery assumed based on applying a 77 median lead-in time of 1.6 years from grant with average build rates.	Deliverable	N
6300	B/14/01377/001	permission	Pillewoou	IPO SINA	08/04/2010	153	153	2		11	. 33	. .	>	A proforma was received during the Consualtion on the draft SYHLS report. On the basis that a proforma has been returned	Deliverable	IN
														which makes it clear a RM application is forthcoming the Council consider the site to be deliverable.		
														Desire the sector was the Council as side the lead in time a structure control back with sector the tend to time 2 from the		
														Reviewing the proforma, the Council consider the lead-in times optimisitc against local evidence (i.e. Lead-in time 2 from the approval of detailed permission). The build rates however are broadly in line with local data. However, the use of modular		
														building could result in higher rates.		
														On balance, the Council as applied modian lead in times and build rates. Delivery assumed base on applying modian lead in		
		OUT												On balance, the Council as applied median lead-in times and build rates. Delivery assumed base on applying median lead-in time of 1.6 years from grant of RM with median rates thereafter. It is assumed that RM permission will be granted by the April		
B501	DC/17/02751/OUT	permission	Acton	Land South East Of Barrow Hill, Acton, CO10 0AS	22/12/2017	100	100	D	0	0 11	. 33	3	3	77 2021.	Deliverable	Y - Ref. BP5
														Reserved Matters (DC/19/02877) awaiting determination. This has since been approved in July 2020.		
				7 Little Tufts And Land East Of Longfield Road										Various conditions to discharge. Ambitious lead-in time/delivery rates suggested by developer relative to local averages.		
		OUT	Capel St	Capel St Mary										Taking a conservative assumption that permission is granted by the end of 2020/21. Delivery assumed based on applying a		
B502	DC/17/06318/OUT		Mary	IP9 2UD	05/07/2018	100	100	D	0	3 33	33	3	1 10	00 median lead-in time of 1.6 years from grant with average build rates.	Deliverable	Y - Ref. BP2
														Application for reserved matters submitted in February 2020 (ref. DC/20/00701). This is awaiting determination. There are		
				Klondyke Field										various other applications for discharging conditions which have been granted permission.		
		OUT		West Of Bourne Hill										Taking a conconstinue accumption that permission is granted by the and of 2020/21. Deliver, ecoursed has all as each date		
B504	DC/18/00706/OUT	OUT permission	Wherstead	Wherstead Suffolk	07/08/2019	75	7	5	0	0 10	37	3	2	Taking a conservative assumption that permission is granted by the end of 2020/21. Delivery assumed based on applying a median lead-in time of 1.6 years from grant with average build rates.	Deliverable	Ν
	3, 20, 00, 00, 001				1., 50, 2015	. /3	/.		-		52	J		0		