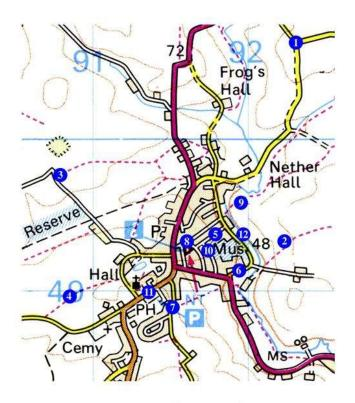
#### Appendix 3 – Defined Views



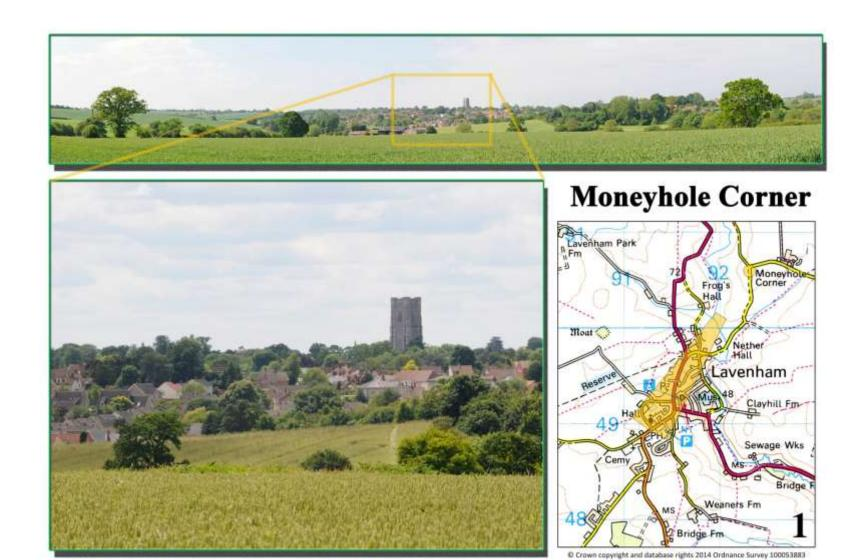
December 2015 Lavenham Parish Council



#### Lavenham Defined Views Key

1	Moneyhole corner	7	The Lolls
2	Brent Eleigh Road	8	Prentice Street
3	Brights Lane	9	Nether Hall Farm
4	Bridge Street	10	Shilling Street
5	<b>Bolton Street</b>	11	Church Street
6	The Common	12	River Brett

For enhanced definition of the maps and photographs refer to the website <a href="http://www.lavenhamneighbourhoodplan.co.uk/">http://www.lavenhamneighbourhoodplan.co.uk/</a>





# **Brent Eleigh Road**





© Crown copyright and database rights 2014 Ordnance Survey 100053883





# **Bright's Lane**







# **Bridge Street**






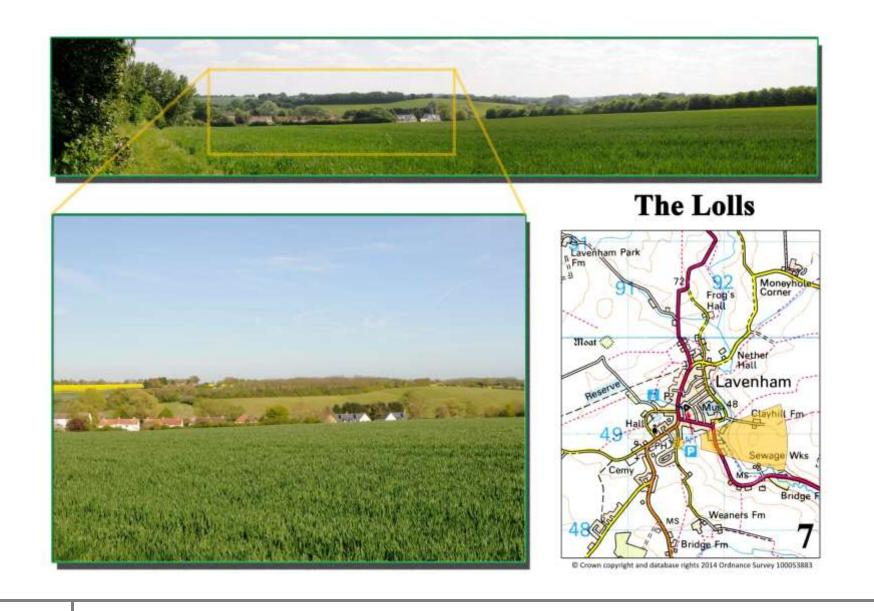


#### **Bolton Street**



© Crown copyright and database rights 2014 Ordnance Survey 100053883










### **Prentice Street**








# **Shilling Street**









#### **Church Street**



© Crown copyright and database rights 2014 Ordnance Survey 100053883

